

Earth-Science Reviews Diverse Magma Storage and Major and Volatile Magma Composition: What are the implications on the Eruptive Style Across a Volcanic Arc? An Example of the Lesser Antilles Arc

Abigail Metcalfe, Séverine Moune, Jean-Christophe Komorowski, Robert Robertson, T.E. Christopher, EP. Joseph, R. Moretti

▶ To cite this version:

Abigail Metcalfe, Séverine Moune, Jean-Christophe Komorowski, Robert Robertson, T.E. Christopher, et al.. Earth-Science Reviews Diverse Magma Storage and Major and Volatile Magma Composition: What are the implications on the Eruptive Style Across a Volcanic Arc? An Example of the Lesser Antilles Arc. Earth-Science Reviews, inPress, 241, 10.1016/j.earscirev.2023.104440. hal-04095725

HAL Id: hal-04095725 https://uca.hal.science/hal-04095725v1

Submitted on 12 May 2023

HAL is a multi-disciplinary open access archive for the deposit and dissemination of scientific research documents, whether they are published or not. The documents may come from teaching and research institutions in France or abroad, or from public or private research centers. L'archive ouverte pluridisciplinaire **HAL**, est destinée au dépôt et à la diffusion de documents scientifiques de niveau recherche, publiés ou non, émanant des établissements d'enseignement et de recherche français ou étrangers, des laboratoires publics ou privés.



Earth-Science Reviews

Diverse Magma Storage and Major and Volatile Magma Composition: What are the implications on the Eruptive Style Across a Volcanic Arc? An Example of the Lesser Antilles Arc.

--Manuscript Draft--

EARTH-D-22-00664R2

Manuscript Number:

Article Type:	Review Article
Keywords:	Lesser Antilles; Geochemistry; Magma Storage; Eruption Style; Arc Volcanism; Melt Inclusions; Magma Mush, Volcanic Unrest, Volcanic Eruption
Corresponding Author:	Abigail Metcalfe, PhD
	UNITED KINGDOM
First Author:	Abigail Metcalfe, PhD
Order of Authors:	Abigail Metcalfe, PhD
	Severine Moune
	Jean-Christophe Komorowski
	Richard Robertson
	Thomas E Christopher
	Erouscilla P Joseph
	Roberto Moretti
Abstract:	Understanding variations in eruptive style and defining the processes and controls on different eruption styles is particularly important at arc volcanoes. This is due to the range of eruption styles which vary from phreatic behaviour to effusive magma extrusion and large explosive Plinian eruptions. Such eruptions can have wide-ranging and long-term impacts on vulnerable communities living near volcanoes. Magma storage and chemistry are key to understanding the origins of such variations along-arc. The Lesser Antilles Arc provides a perfect setting to investigate magma storage, magma composition and eruptive style variations associated with arc volcanism. This arc is comprised of eleven volcanically active islands. Since 1900, there have been 24 eruptions. Many eruptions have resulted in thousands of deaths, large scale and long-term displacements and severe economic impacts, which have had profound impacts on the people living in this region. Through this review we highlight the variations observed in magma storage, which is described as a vertically extensive trans crustal mush system. We hypothesise that across the arc there are generally three levels of the mush storage system. First, a deep system at 25 km (ca. >400 MPa). This system is poorly constrained and contains the most primitive magmas which fractionate to produce magmas which ascend into the second mid-crustal system at 10 – 18 km (ca. 3200 - 400 MPa). The mid-crust stores basalt to basaltic andesite which supplies and remobilises the third and last shallow system at <10 km (ca. <200 MPa) which hosts evolved dactic — rhyolitic magmas. This is the most well-defined part of the magma system and is the region supplying eruptions. The remobilisation of the shallow system and the production of eruptible magma can result in eruption, with magma composition considered a first order control on eruption style. This is observed with the northern and central arcs, which produce evolved compositions, large explosive and dome-forming eruptions, with associate

	need for future crises to be effectively managed so as to limit the socio-economic impacts and maintain the relationship between scientists, authorities and the population.
Suggested Reviewers:	Elena Melekhova elena.melekhova@earth.ox.ac.uk
	George Cooper george.cooper@bristol.ac.uk
	Steve Sparks Steve.Sparks@bristol.ac.uk
	Jenni Barclay J.Barclay@uea.ac.uk
Opposed Reviewers:	
Response to Reviewers:	

<u>Diverse Magma Storage and Major and Volatile Magma Composition: What are the implications</u> on the Eruptive Style Across a Volcanic Arc? An Example of the Lesser Antilles Arc.

A. Metcalfe¹, S. Moune^{1,2,3}, J-C. Komorowski¹, R. Robertson⁴, TE. Christopher^{4,5}, EP. Joseph⁴, R. Moretti^{1,3,*}

¹Université Paris Cité, Institut de physique du globe de Paris, CNRS UMR 7154, F-75005 Paris, France

- ³ Observatoire volcanologique et sismologique de Guadeloupe, Institut de physique du globe de Paris, 97113 Gourbeyre, France, Eastern Caribbean
- ⁴Seismic Research Centre, University of the West Indies, St Augustine, Trinidad and Tobago, Eastern Caribbean
- ⁴Montserrat Volcano Observatory, Flemmings, Montserrat, eastern Caribbean
- *Now at: Università della Campania "Luigi Vanvitelli", Dipartimento di Ingegneria, Via Roma 29, 81031 Aversa (CE), Italy

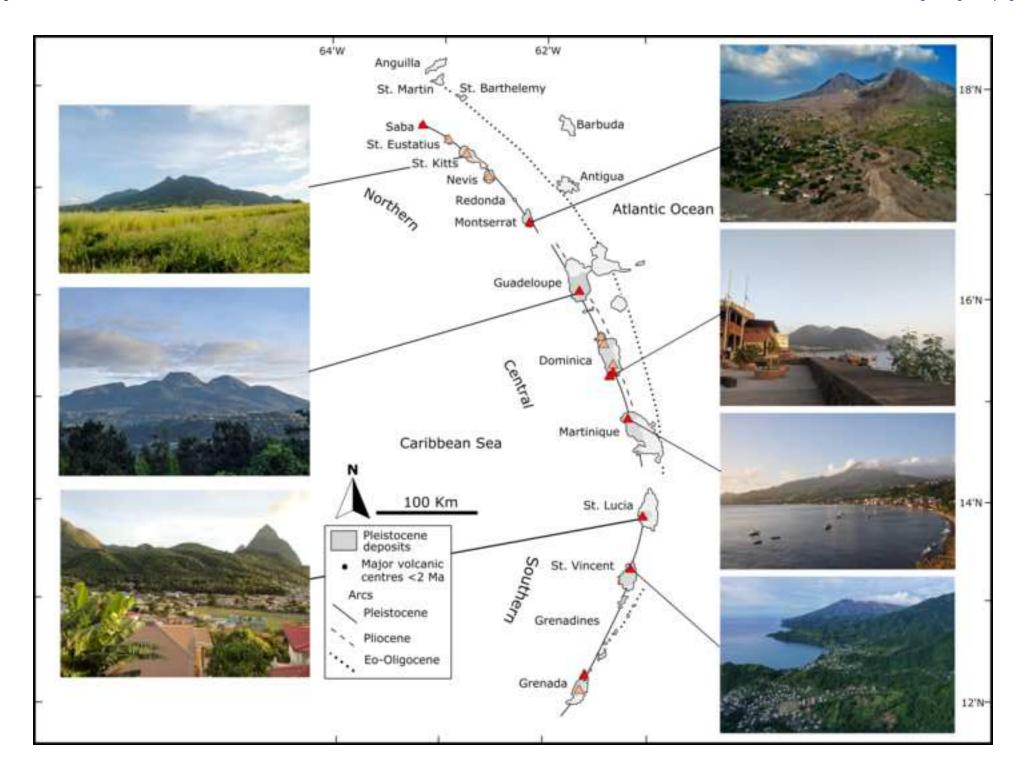
Key Words: Lesser Antilles; Geochemistry; Magma Storage; Eruption Style; Arc Volcanism; Melt Inclusions; Magma Mush, Volcanic Unrest, Volcanic Eruption

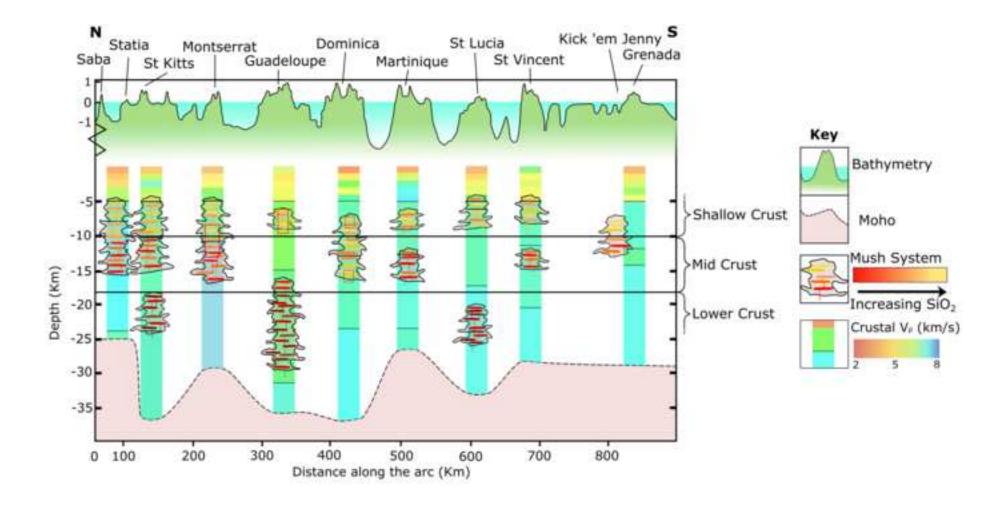
Abstract

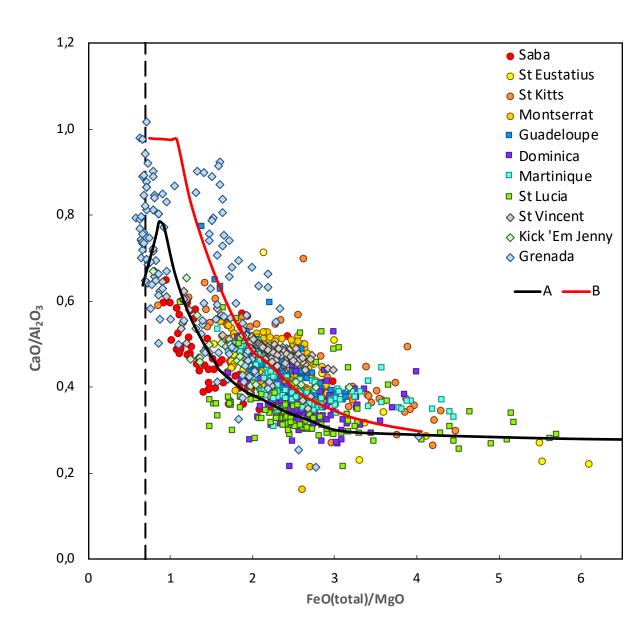
Understanding variations in eruptive style and defining the processes and controls on different eruption styles is particularly important at arc volcanoes. This is due to the range of eruption styles which vary from phreatic behaviour to effusive magma extrusion and large explosive Plinian eruptions. Such eruptions can have wide-ranging and long-term impacts on vulnerable communities living near volcanoes. Magma storage and chemistry are key to understanding the origins of such variations along-arc. The Lesser Antilles Arc provides a perfect setting to investigate magma storage, magma composition and eruptive style variations associated with arc volcanism. This arc is comprised of eleven volcanically active islands. Since 1900, there have been 24 eruptions. Many eruptions have resulted in thousands of deaths, large scale and long-term displacements and severe economic impacts, which have had profound impacts on the people living in this region. Through this review we highlight the variations observed in magma storage, which is described as a vertically extensive trans crustal mush system. We hypothesise that across the arc there are generally three levels of the mush storage system. First, a deep system at 25 km (ca. >400 MPa). This system is poorly constrained and contains the most primitive magmas which fractionate to produce magmas which ascend into the second mid-crustal system at 10 – 18 km (ca. 3200 - 400 MPa). The mid-crust stores basalt to basaltic

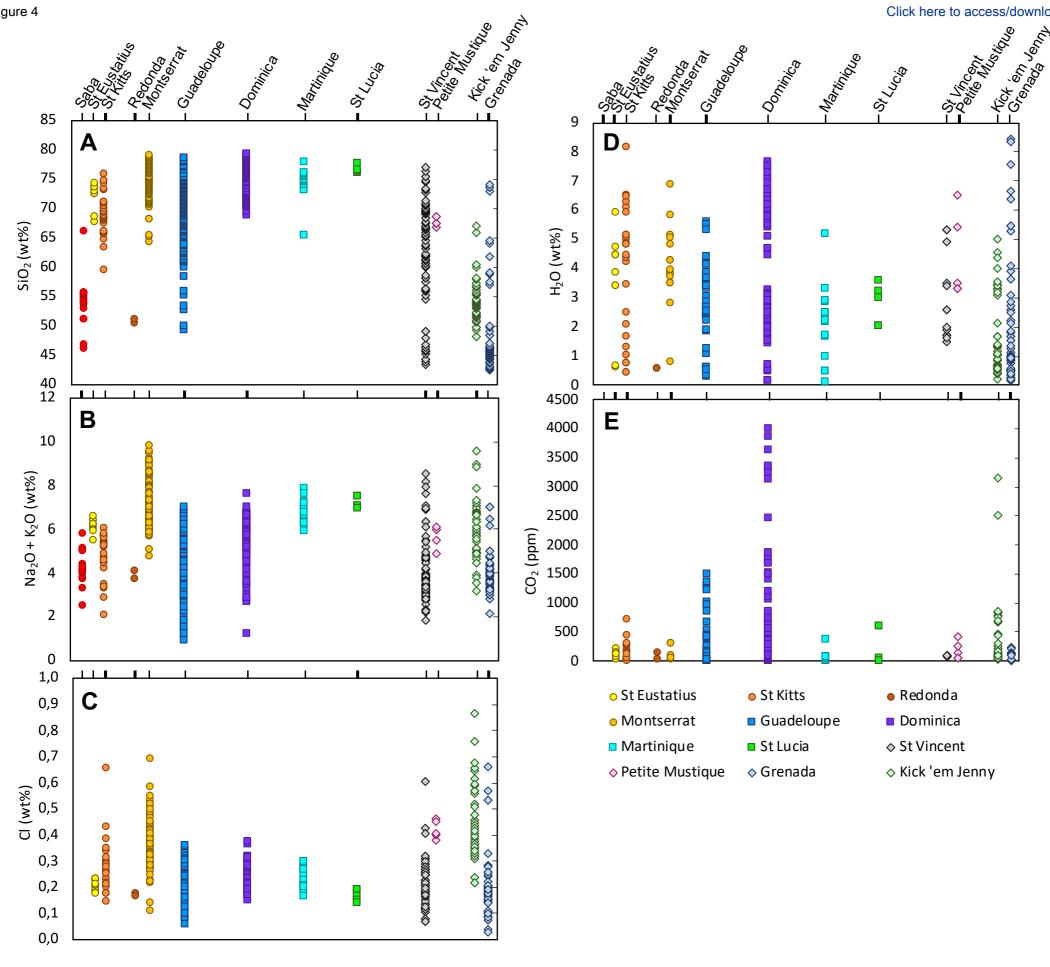
²Laboratoire Magmas et Volcans, OPGC, Clermont-Ferrand, CNRS UMR 6524, France

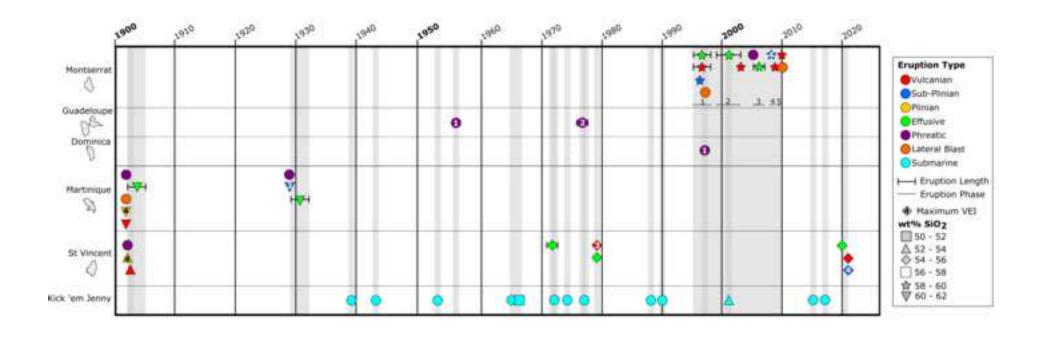
andesite which supplies and remobilises the third and last shallow system at <10 km (ca. <200 MPa) which hosts evolved dacitic - rhyolitic magmas. This is the most well-defined part of the magma system and is the region supplying eruptions. The remobilisation of the shallow system and the production of eruptible magma can result in eruption, with magma composition considered a first order control on eruption style. This is observed with the northern and central arcs, which produce evolved compositions, large explosive and dome-forming eruptions, with associated hazards. Magmatic productivity compositional variation and variation in magma storage depth is controlled by the distribution of subducted serpentine. This is particularly important to consider in the central arc which has the highest magma productivity and evolved magmas stored at shallow depths. These magmas are likely to erupt explosively in the near future, given the unrest observed at many systems in the central arc. Despite the fact that advancements in science, technology and our understanding of volcanoes in the arc undoubtedly prevented large numbers of casualties in the late 20th and 21st centuries, large evacuations of people remain unavoidable. In some cases, evacuation becomes long term displacement and results in major socio-economic impacts. This highlights the need for future crises to be effectively managed so as to limit the socio-economic impacts and maintain the relationship between scientists, authorities and the population.




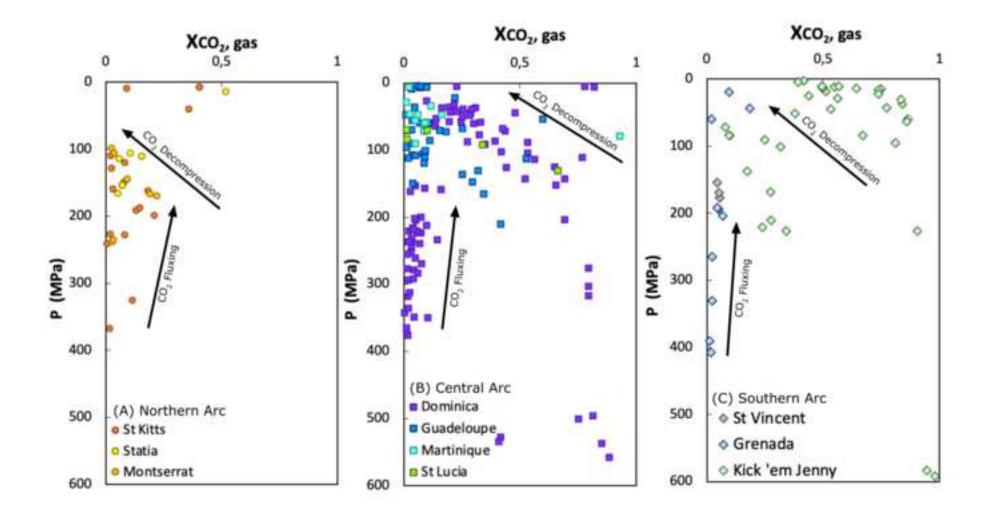












Conflict of Interest

Declaration of interests

⊠The authors declare that they have no known competing financial interests or personal relationships
that could have appeared to influence the work reported in this paper.
□The authors declare the following financial interests/personal relationships which may be considered
as potential competing interests:

- <u>On the Eruptive Style Across a Volcanic Arc? An Example of the Lesser Antilles Arc.</u>
- 3 A. Metcalfe^{1*}, S. Moune^{1,2,3}, J-C. Komorowski¹, R. Robertson⁴, TE. Christopher^{4,5}, EP. Joseph⁴, R.
- 4 Moretti^{1,3,**}

- ¹Université Paris Cité, Institut de physique du globe de Paris, CNRS UMR 7154, F-75005 Paris, France
- 6 ²Laboratoire Magmas et Volcans, OPGC, Clermont-Ferrand, CNRS UMR 6524, France
- 7 ³ Observatoire volcanologique et sismologique de Guadeloupe, Institut de physique du globe de Paris,
- 8 97113 Gourbeyre, France, Eastern Caribbean
- 9 ⁴Seismic Research Centre, University of the West Indies, St Augustine, Trinidad and Tobago, Eastern
- 10 Caribbean
- 11 ⁴Montserrat Volcano Observatory, Flemmings, Montserrat, eastern Caribbean
- 12 *Now at: ² Laboratoire Magmas et Volcans, OPGC, Clermont-Ferrand, CNRS UMR 6524, France
- 13 **Now at: Università della Campania "Luigi Vanvitelli", Dipartimento di Ingegneria, Via Roma 29, 81031
- 14 Aversa (CE), Italy
- 15 Corresponding Author: A. Metcalfe (abigail.metcalfe@uca.fr)
- **Key Words:** Lesser Antilles; Geochemistry; Magma Storage; Eruption Style; Arc Volcanism; Melt
- 17 Inclusions; Magma Mush, Volcanic Unrest, Volcanic Eruption
- 18 Abstract
- 19 Understanding variations in eruptive style and defining the processes and controls on different
- eruption styles is particularly important at arc volcanoes. This is due to the range of eruption styles
- which vary from phreatic behaviour to effusive magma extrusion and large explosive Plinian eruptions.
- 22 Such eruptions can have wide-ranging and long-term impacts on vulnerable communities living near
- volcanoes. Magma storage and chemistry are key to understanding the origins of such variations
- along-arc. The Lesser Antilles Arc provides a perfect setting to investigate magma storage, magma
- composition and eruptive style variations associated with arc volcanism. This arc is comprised of
- eleven volcanically active islands. Since 1900, there have been 24 eruptions. Many eruptions have
- resulted in thousands of deaths, large scale and long-term displacements and severe economic
- impacts, which have had profound impacts on the people living in this region. Through this review we
- highlight the variations observed in magma storage, which is described as a vertically extensive trans
- crustal mush system. We hypothesise that across the arc there are generally three levels of the mush
 - storage system. First, a deep system at 25 km (ca. >400 MPa). This system is poorly constrained and

 contains the most primitive magmas which fractionate to produce magmas which ascend into the second mid-crustal system at 10 – 18 km (ca. 3200 - 400 MPa). The mid-crust stores basalt to basaltic andesite which supplies and remobilises the third and last shallow system at <10 km (ca. <200 MPa) which hosts evolved dacitic - rhyolitic magmas. This is the most well-defined part of the magma system and is the region supplying eruptions. The remobilisation of the shallow system and the production of eruptible magma can result in eruption, with magma composition considered a first order control on eruption style. This is observed with the northern and central arcs, which produce evolved compositions, large explosive and dome-forming eruptions, with associated hazards. Magmatic productivity compositional variation and variation in magma storage depth is controlled by the distribution of subducted serpentine. This is particularly important to consider in the central arc which has the highest magma productivity and evolved magmas stored at shallow depths. These magmas are likely to erupt explosively in the near future, given the unrest observed at many systems in the central arc. Despite the fact that advancements in science, technology and our understanding of volcanoes in the arc undoubtedly prevented large numbers of casualties in the late 20th and 21st centuries, large evacuations of people remain unavoidable. In some cases, evacuation becomes long term displacement and results in major socio-economic impacts. This highlights the need for future crises to be effectively managed so as to limit the socio-economic impacts and maintain the relationship between scientists, authorities and the population.

1 Introduction

Arc volcanism is often considered as one of the most hazardous types of volcanism due to the range of eruption styles observed (e.g., Roobol and Smith, 1989; Brown et al., 2017). This variability makes it difficult to define the processes, timescales and controls on eruptions and resulting hazards. Understanding the drivers of changes in eruptive style is particularly important, as eruption style dictates many of the hazards presented by a volcano (e.g., Komoroswki et al., 2005; Lindsay et al., 2005; Cassidy et al., 2018). Eruptions at arc volcanoes range from phreatic behaviour (generated in the hydrothermal system and not resulting in magma extrusion, e.g., Kilgour et al., 2019) to effusive eruptions in the form of lava domes and spines (e.g., Sheldrake et al., 2016), to explosive behaviour ranging from small vulcanian eruptions (e.g., Druitt et al., 2002) to large Plinian eruptions (e.g., Vidal et al., 2015). There are multiple ways to generate an eruption and processes are unlikely to occur in isolation (Villemant and Boudon, 1998; Di Genova et al., 2017; Cassidy et al., 2018; Popa et al., 2021). For magmatic eruptions, many mechanisms involve recharge of the system by magma from depth and for explosive eruptions the supersaturation of volatiles in the magma and an increase in overpressure, which exert a control on the flow rate into the conduit (e.g., Burnham, 1975).

 Volcanoes are not limited to one eruption style and there are transitions in eruption style that are observed at arc volcanoes within the same eruption (e.g., effusive to explosive and vice-versa; e.g., Komorowski et al., 2008; Legendre, 2012; Boudon and Balcone-Boissard, 2021; Joseph et al., 2022) and across several eruptions with an observed repose period (Cassidy et al., 2018). Magma composition is often considered a first order control on eruption style (e.g., Sides et al., 2014; Firth et al., 2016). An explosive eruption is the result of brittle failure of a melt phase when the volume fraction of exsolved volatiles is sufficiently large (Sparks, 1978; Woods and Koyaguchi, 1994; Carr et al., 2020), when the strain rate is sufficiently high (Papale, 1999; Gonnermann and Manga, 2003), or when bubble overpressure exceeds a critical value (Zhang, 1999). Variations in eruption style therefore relate to the ability of that system to dissipate increasing pressure through degassing (Woods and Koyaguchi, 1994; Melnik and Sparks, 2002; Ruprecht and Bachmann, 2010; Kozono and Koyaguchi, 2012). Such variations are often linked to processes occurring in the magma storage system including magma mixing and magma recharge (Sparks et al., 1977; Murphy et al., 2000; Plail et al., 2018). However, recent studies also stress the importance of processes occurring external to the magmatic system (e.g., Hlinka et al., 2021; Metcalfe et al., 2022).

In recent years the effects of bottom-up vs top-down vs external forces has been shown to play an important role in transitions in the eruptive style, both during a single eruption and across multiple eruptions (e.g., Jaupart and Allègre, 1991; Sparks, 1997; Melnik and Sparks, 1999; Cassidy et al., 2018; Bernard and Bouvet de Maisonneuve, 2020; Hlinka et al., 2021; Metcalfe et al., 2022). Bottom-up controls drive an eruption through changes in the magma storage system. In comparison, top-down controls result from changes in the uppermost plumbing system affecting the late-stage decompression path of the magma that proceed downward. Another important control on eruption style and eruption style transition is caused by external effects such as: flank or dome collapse (Alidibirov and Dingwell, 1996); assimilation of external materials (Deegan et al., 2010; Troll et al., 2012); and external water interacting with magma (Shepherd & Sigurdsson, 1982; Zimanowski et al., 2015). A change in morphology of the volcanic edifice can also impact crater morphology and result in changes to the volcanic hazards produced (e.g., the generation of pyroclastic density currents at Soufriere St Vincent; e.g., Cole et al., 2019).

Another important consideration is how the magma is stored at depth, which can vary depending on, for example, the melt proportion, geometry, temperature and compositions (e.g., Cashman et al., 2017). A now widely accepted interpretation of the magma storage zones in arc volcanoes is that magma is stored in a mush system. Mush systems are formed from repeated intrusions of melt from depth and are composed of an interlocking framework of crystals with the presence of melt, containing dissolved volatiles, distributed in varying volumetric proportions within the network of

crystals (e.g., Humphreys et al., 2006; Cashman and Blundy, 2013; Cashman and Sparks, 2013; Cooper and Kent, 2014; Christopher et al., 2015; Edmonds et al., 2016). The crystalline parts of the mush system are deformable, meaning melt and fluid can be segregated within the mush system (Mckenzie 1984; Solano et al 2012; Connolly et al., 2015; Spiegleman et al., 2001), with the strength of the framework increasing as melt fraction decreases (Marsh, 1981; Rosenberg and Handy, 2005).

Geophysical methods identify laterally and vertically elongated low-velocity zones with <10% melt more consistent with a crystal mush system (Koulakov et al., 2013; Ward et al., 2013; Sinton, 1992; Lees, 2007; Farrell et al., 2014; Huang et al., 2015; Kiser et al., 2016; Pritchard and Gregg, 2016; Pritchard et al., 2018; Cordell et al., 2018). A magma mush can exist at a lower temperature due to the close crystal contacts and the high viscosity which prevents convection and thereby limits most heat lost through conduction (Balmforth and Rust, 2009; Dufek et al 2010; Blundy and Annen, 2016). The heat loss prevents large volumes of eruptible magma from forming but allows the mush system to be maintained over long periods of time (Blundy and Annen, 2016; Cashman et al., 2017; Karakas et al., 2017; Glazner, 2021). Periodic injections of recharge magma have also been shown by numerical models to be sufficiently high or long enough to maintain some eruptible melt within a crystal mush (Huber et al., 2012; Annen et al., 2015; Cooper, 2017). Long-lived, trans-crustal mush systems are consistent with many of the features of arc volcanoes and the long-lived volcanic activity observed in the arc (e.g., Balcone-Boissard et al., 2018; Metcalfe et al., 2022; Higgins et al., 2022).

The transition from crystal mush to an eruptible magma occurs over a narrow crystal content (Shaw, 1969; Caricchi et al., 2007; Costa et al 2009; Burgisser and Bergantz, 2011; Sparks et al., 2019). The energy required to remobilize a crystal mush depends on the initial melt content; mushes with a higher initial melt content requirie less energy to remobilise (Bachmann and Bergantz, 2006; Bergantz et al., 2017; Sparks et al., 2019). Magma recharge and addition of volatiles are considered the main drivers of remobilization (Scandone et al., 2007; Costa et al., 2009; Mader et al., 2013; Rubin et al., 2017; Cooper and Kent, 2014; Sparks and Cashman, 2017; Jackson et al 2018). There are several hypotheses on how a mush is remobilised. Many models involve a reduction in crystallinity through, for example, reactive melt flow (Jackson et al., 2018) and the growth of a buoyant mobile layer (Burgisser and Bergantz, 2011). This increases the melt fraction and leads to remobilization of the cold mush system through overturn or unzipping of the mush system (Burgisser and Bergantz, 2011; Bergantz et al., 2015, 2017; Schleicher et al., 2016; Schleicher and Bergantz 2017; Carrara et al., 2019) The different proposed mechanisms of remobilisation indicate that this is a complex process and may involve a combination of mechanisms.

The Lesser Antilles Arc (LAA) is a good example of an active island arc, with a range of eruption styles recorded and a wealth of geochemical data available, making it an excellent arc to investigate links

 between magma storage, magma composition and the eruptive style. Few petrologic studies investigate the arc as a whole (e.g., Cooper et al, 2020; Melekohova et al., 2019), instead choosing to focus on individual islands and magmatic systems. This has resulted in a significant amount of data available for the LAA, which has expanded greatly in the last few years (e.g., VOILA project; Goes et al., 2019). Here, we provide a review of the available LAA data, focusing on the geochemistry, magma storage and eruptive style, adding to the reviews already available from Macdonald et al. (2000) (geochemistry), Lindsay et al. (2005) (volcanic hazard atlas) and Smith et al. (2013) (geological and tectonic setting).

2 The Lesser Antilles Arc

The Lesser Antilles Arc is an active volcanic arc in the Caribbean, which spans 850 km from Saba in the north to Grenada in the south (Fig 1). The active arc is made up of eleven main volcanic islands, an archipelago of nineteen smaller islands (the Grenadines) with a total of twenty-one volcanoes active in the Holocene, including a submarine volcano. The LAA is formed due to subduction of the American plate beneath the Caribbean plate at a rate of approximately 1.0 – 2.4 cm/yr (Macdonald and Holcombe, 1978; McCann and Sykes, 1984; Rosencrantz and Sclater, 1986; Jarrard, 1986; Deng and Sykes, 1995; Dixon et al., 1998; DeMets et al., 2000; Jarrad, 2003; Feuillet et al., 2011; Symithe et al., 2015). This slow subduction rate results in low magma production rates in comparison to other subduction zones. Wadge (1984) reports a magma production rate of 5 km³ Ma⁻¹ km⁻¹ for the past 300 years in the LAA. In comparison, the Central American arc has a magma production rate of 62 km³ Ma⁻¹ km⁻¹ for the past 300 years (Wadge, 1984).

To the north of Martinique, the arc bifurcates into an inactive eastern limb and an active western limb (Schlaphorst et al., 2018). The older eastern arc is composed of several islands which are now covered in a carbonate platform – the Limestone Caribbees, which experienced active volcanism from the Eocene to the mid-Oligocene. Activity on the arc has migrated westward forming the western arc, which has been active since 20 Ma (Early Miocene to present (Fig 1); Westercamp and Tazieff, 1980). Pleistocene to recent volcanism has occurred in narrow 10 km wide zones which are split into three segments: the Northern Arc (Saba to Montserrat), the Central Arc (Guadeloupe to Martinique) and the Southern Arc (St Lucia to Grenada (Sigurdsson and Carey, 1981; Wadge and Shepherd, 1984; Fig 1).

Each island has at least one active volcanic complex except for Dominica, which has nine potentially active volcanoes (e.g., Brown et al., 2015; Leone et al., 2019; Fig 1) and Guadeloupe which has two active volcanoes (Komorowski et al., 2005; Komorowski et al., 2022). Eruptions range from small phreatic to effusive dome forming (ca. $9 - 47 \times 10^6 \,\mathrm{m}^3$; e.g., Shepard and Sigurdsson, 1982; Loughlin

 et al., 2010; Martel, 2012) to large explosive eruptions (VEI 2 – 6; Legendre, 2012; Howe et al., 2014; Palmer et al., 2016; Carazzo et al., 2020; Joseph et al., 2022). The twenty-three eruptions that have occurred in the LAA since 1900 provide examples of how devastating an eruption in the LAA can be (Table 1). Recent eruptions have resulted in thousands of deaths (e.g., 29,800 at Montagne Pelée in 1902 (Lacroix, 1904); 1350 at La Soufrière St Vincent in 1902 (Brown et al., 2017; Pyle et al., 2018; Table 1), the short and long-term displacement of thousands more (e.g., La Soufrière de Guadeloupe, 1976; Soufrière Hills Volcano, Montserrat, 1995; Soufrière St. Vincent, 2021 (Lepointe, 1999; Komorowski et al., 2005; Feuillard, 2011; Joseph et al., 2022); Table 1) and long-lasting economic impacts (e.g., La Soufrière de Guadeloupe, 1976; Soufrière Hills, Montserrat, 1995-present; Lepointe, 1999; Blérald, 1986; Kokelaar, 2002), all of which have profound impacts on the lives and livelihoods of people in the LAA. Approximately one million people are threatened by the direct effect of volcanic activity in the Lesser Antilles, and related phenomena threaten approximately two and a half million people (Lindsay et al., 2005a; Leone et al., 2019).

There are notable variations in geochemistry, volcanic activity, crustal structure and seismicity observed along the LAA, including variations (Boynton et al., 1979; Macdonald et al., 2000, Melekhova et al., 2019; Hayes et al., 2014; Schlaphorst et al., 2018; 2021; Cooper et al., 2020). An example of this is the variation in Wadati-Benioff zone dip, which diverges from 50° - 60° in the Northern Arc to subvertical in the Southern Arc (e.g., Wadge and Shepard, 1984; Schlaphorst et al., 2018). In the Central Arc the slab dips at ca. 20° until 50 km depth where it increases to $45^{\circ} - 55^{\circ}$ (Paulatto et al., 2017). Systematic variations in crustal thickness are observed along the Lesser Antilles Arc, with a greater crustal thickness observed in the Northern and Central arcs. North of Martinique crustal thickness is estimated between 30 – 37 km (Arnaiz-Rodrígues et al., 2016; Melekhova et al., 2019; Schlaphorst et al., 2021). South of Martinique the crust thins with crustal thickness estimated between 20 – 30 km (Arnaiz-Rodrígues et al., 2016; Melekhova et al., 2019; Schlaphorst et al., 2021). The range of crustal thickness (20 – 37 km) is considered to relate to long-term variations in magma productivity (Melekova et al., 2019; Cooper et al., 2020). Another contributing factor to the variation in magma production is the shift of the Marathon-Mercurius fracture zone from St Kitts (Northern Arc) to Dominica (Central Arc), which is reflected in the greater crustal thickness in the Northern Arc (Paulatto et al., 2017; Bie et al 2019; Cooper et al., 2020; Bie et al 2022).

Two crustal layers are observed using seismic discontinuities (Boynton et al., 1979). The first discontinuity is the upper crust, which extends to a variable depth of 2 -30 km along the arc and is a plutonic igneous layer (Wadge, 1986; Schlaphorst et al., 2018). Below this is a layer of dense mafic igneous rocks including cumulates directly overlying the mantle (the Moho), estimated between 30 - 60 km depth (e.g., Boynton et al., 1979; Christeson et al., 2008; Kopp et al., 2011; Laigle et al., 2013;

 Arnaiz-Rodrígues et al., 2016; Schlaphorst et al., 2021). Both discontinuities are found at greater depths in the northern part of the arc, with the along arc variation in the discontinuities being unusually strong (Schlaphorst et al., 2018). The strong variation in the nature of the discontinuities results from variation in melt generation and differentiation (Schlaphorst et al., 2018).

Variations in upper plate mantle seismic velocities are also observed, seismicity is shown to be closely related to hydration and dehydration processes and are controlled by thermal structure, composition and state of stress (Paulatto et al., 2017; Ezenwaka et al., 2022). Three main phases of dehydration occur in the Atlantic slab: (1) $5-20~\rm km$ - compaction and draining of pore fluids from the sediments; (2) $40-100~\rm km$ - chemical dehydration of the crust; (3) $120-160~\rm km$ lithospheric mantle deserpentinization (van Keken et al., 2011; Paulatto et al., 2017). Notably slower seismic velocities are observed below Guadeloupe, Dominica and Martinique where thicker crust occurs and is bound by two major fracture zones to the north (Paulatto et al., 2017; Cooper et al., 2020; Harmon et al., 2019; Schlaphorst et al., 2021). The anomalies are thought to be related to either the upwelling of hot mantle material or partial melt and fluids. A high δ^{11} B anomaly is also observed in the Guadeloupe and Dominica melt inclusions thought to be related to dewatering of serpentinised oceanic crust, occurring close to the fracture zone to the north of the Central Arc (Cooper et al., 2020). Alternatively, the curvature of the arc (e.g., Harris et al., 2018; Schlaphorst et al., 2017), ponding of melt and resulting redistribution of fluids (Ha et al., 2020) or along-strike variability in the subducted plate morphology could also account for the velocity anomalies observed.

3 Magma Composition and Magma Storage Across the Lesser Antilles Arc

A crystal mush is often described to be vertically extensive and consist of melt-rich lenses and solid crystals (Cashman and Blundy, 2013; Cashman and Sparks, 2013; Cashman et al., 2017; Blundy et al., 2019). The mush exists under sub-solidus conditions for long timescales before remobilisation (e.g., Bachmann and Bergantz, 2006; Bergantz et al., 2015; Burgisser and Bergantz, 2011; Parmigiani et al., 2014). The chemical and dynamic features of magmatic systems of the LAA volcanoes can be explained by the model of a transcrustal, vertically (and often laterally) extensive mush system as described by Cashman et al. (2017).

Conditions of the mush system are calculated through: [1] Melt inclusion volatile contents which are converted into minimum entrapment pressures (e.g., Balcone-Boissard et al., 2018; Pichavant et al., 2018; Camejo-Harry et al., 2019; Metcalfe et al., 2022) using H₂O-CO₂ solubility models (e.g., Papale et al., 2006); [2] Thermobarometry (e.g., Bezard et al., 2017; Higgins et al., 2022) which relates mineral phase chemistry to a known pressure, temperature and melt composition (e.g., Nimis & Taylor, 2000; Blundy and Cashman, 2008; Putirka, 2008; Ridolfi et al., 2010); [3] Equilibrium experiments with the

 pre-eruptive physical parameters defined by the experimental phase equilibria and chemistry (e.g., Pichavant et al., 2002, 2018; Solaro et al., 2019, 2020).

Pressures determined by melt inclusions are considered minimum estimates of storage pressures due to degassing processes that can occur prior to entrapment or if the melt was not volatile saturated at the point of entrapment (e.g., Steele-Macinnis et al., 2011; Cannatelli et al., 2016). Additionally, postentrapment processes can result in volatiles leaking (e.g., Steele-Macinnis et al., 2011; Wallace et al., 2015; Cannatelli et al., 2016). In particular, H₂O loss can occur through H⁺ diffusion through the host mineral and CO₂ is lost to vapour bubbles forming during post-entrapment cooling (e.g., Wallace et al., 2015). However, when melt inclusions are used to determine pressure careful checks are made to ensure the melt inclusion has not experienced post entrapment processes (e.g., using deuterium values for instance; e.g., Metcalfe et al., 2022) and to ensure the melts were volatile-saturated at the time of entrapment (e.g., using CO₂ vs Th; Balcone-Boissard et al., 2018).

Additionally, crustal density affects depth-pressure conversions, depth-pressure conversions range from 2450 – 2800 kg/m³ across the arc (e.g., Kopp et al., 2011; Christeson et al., 2008; Barnoud et al., 2016, Gómez-García et al., 2019). The mean crustal density of 2660 kg m⁻³ is also widely used for conversions (Christeson et al., 2008).

Studies of the LAA magmatic systems indicate the deepest storage areas occur at >25 km, but will likely depend on the slab dip and crustal thickness which varies across the arc (Schlaphorst et al., 2018; Melekhova et al., 2019; Schlaphorst et al., 2021). A product of the differentiation and fractionation processes are cumulates with the mineral proportions dependent on the magmatic conditions and depths. Cumulates, along with xenoliths, are brought to the surface and can provide further insights into the plumbing system (e.g., Baker 1968; Parkinson et al., 2003; Stamper et al., 2014; Cooper et al., 2016; Melekhova et al., 2019).

Many studies indicate that differentiation to produce evolved melts is occurring deeper in the system, generally in the range 13 to 16 km (ca. 300 - 400 MPa; Edmonds et al., 2016; Pichavant et al., 2002; Boudon and Balcone, 2021). Though this is often less well resolved by geophysical and geochemical data in comparison to the shallow regions that are better sampled by eruptions and imaged through geophysics. This is consistent with the transcrustal magma mush model (e.g., Cashman et al., 2017).

The existence of this deeper region has various implications for the system, with recharge of the shallow storage system with less evolved magma often cited as the principal cause of unrest and eruption (e.g., Humphreys et al., 2010; Howe et al., 2015; Pichavant et al., 2018). From the deeper region fluids, heat and magma inputs into shallow depths may promote the formation of eruptible magma. However, recent studies also suggest melts migrating within the shallow zone and volatile

 oversaturation can result in an eruption without the requirement for a deep mafic recharge event (e.g., Moretti et al., 2019; Boudon and Balcone-Boissard, 2021). Despite this, the deeper system is important for the production of more-evolved magmas through fractionation processes, the triggering of eruption through recharge, and may also be evacuated in the more voluminous eruptions.

The active part of the systems supplying eruptions are located in the range of 5 - 9 km (ca. 100 - 200 ±50 MPa), with some evidence of melt at <5 km (e.g., Martel et al., 1998; Pichavant et al., 2002; Christopher et al. 2015; Edmonds et al., 2016; Pichavant et al., 2018; Balcone-Boissard et al., 2018 and Solaro et al., 2019; d'Augustin, et al., 2020; Metcalfe et al., 2021; Fig 2). These shallow storage regions are typically formed of evolved magmas and are often the main zone from which magma is erupted.

Magma production rate is relatively low compared to the global range of subduction zones, with the rate varying along the arc, the Central Arc produces the largest volumes of volcanic deposits, particularly in the past $0.1 \, \text{Ma}$ ($40 \, \text{km}^3$ for Dominica and $8 \, \text{km}^3$ for Guadeloupe and Martinique; Wadge 1984; 1986; Macdonald et al., 2000). In comparison, the Northern and Southern parts of the arc have produced smaller volumes (ca. $0-5 \, \text{km}^3$; Macdonald et al., 2000).

A wide range of magma types are observed across the arc, with variation in sediment input into the arc playing a role in the changing chemistry of primitive parental magmas (Carpentier et al., 2008). In the Southern Arc, the incoming plate is rich in clastic detritus, in comparison to the Northern Arc, which has limited sediment supply and is richer in pelagic marine sediments (Faugères et al., 1993; Carpentier et al., 2008). The LAA magmas have fractionated from a parental magma hypothesised by MacDonald et al. (2000) as a picritic, silica-undersaturated magma, though due to the variation in sediment input the trace element compositions is likely to vary across the arc.

The LAA magmas vary from tholeiitic suites in the Northern Arc, to calc-alkaline suites in the Central Arc and silica-undersaturated, highly magnesian suites in the Southern Arc (Macdonald et al., 2000). The trends observed in the geochemical data show the various magmas are the result of fractional crystallisation (Fig 3; MacDonald et al., 2000). However, crustal contamination, and minor magma mixing are also occurring, particularly in the Central Arc (MacDonald et al., 2000), minor assimilation of crust or sediments is also observed in St Lucia and Martinique magmas (Bezard et al., 2015).

Here, we provide a summary of the magma storage systems and a summary of the wealth of geochemistry data available for the LAA.. This is important to understand any common depths of magma storage, along arc variations and to eventually provide a coherent model of magma storage along the arc. We note that, the geochemical dataset is biased towards both what is erupted and what is analysed out of large amounts of samples, providing an incomplete view of the system. Our dataset is available in Supplementary dataset 1 (built on compilation by DIGIS Team, 2022).

299 3.1 The Northern Arc

1 2

3

5

6 7 8 303

9 10

11 12 305

13 14 306

15 16 307

17

18 19

21

22 23

24

26 27

28 29 30 314

31

32 33

34 35 317

36 37 318

38

39 40

41 42 321

43 44 322

45

46 47

48 49 50 325

51

52 53

54 55 328

56 57 329

58 59 330

64 65 315

316

319

320

323

324

326

327

304

308

300 In the Northern Arc (Saba to Montserrat) the dominant rock type ranges from basalt to andesite (e.g., 4 301 Rea and Baker, 1980; Fig 3). However, on several islands the compositional range can vary greatly, 302 from basalt to rhyolite.

3.1.1 Saba

- Eruption deposit compositions from Saba range from basalts to andesites (49 66 wt% SiO₂), with the basalts representing some of the least evolved compositions observed in the Northern Arc (Fig 3; Defant et al., 2001; Roobol and Smith, 2004). Evidence of magma mixing in banded pumices and rounded enclaves is observed (Defant et al., 2001). However, no compositional differences between the enclaves and other magmas are discussed (Defant et al., 2001).
- 20 309 Melt inclusions (MIs) are also unevolved, particularly in comparison to other MIs in the Northern Arc, 310 and generally fall in the range 46 - 56 wt% SIO₂ (Fig 4A; Roobol and Smith, 2004). However, Na₂O + 311 K_2O contents (1.7 – 4.6 wt% Na_2O , 0.36 – 0.45 wt% K_2O ; Fig 4B) fall into the range observed in the.
- 25 312 Northern Arc (Roobol and Smith, 2004). No volatile data or pressure data is reported for Saba.

313 3.1.2 St Eustatius (Statia)

Magmas erupted from The Quill on St Eustatius (Statia) are dominantly andesitic in composition, however, a broader range of compositions are observed ranging from basalt to rhyolite (50 - 72 wt% SiO₂; Roobol and Smith 2004). The compositions are generally relatively evolved, particularly in comparison to magmas erupted from Saba and St Kitts (Fig 3; Roobol and Smith 2004). MIs hosted in clinopyroxene from Statia shows a similar range of SiO₂ contents (68 – 74 wt% SiO₂; Fig 4A) to those from other systems in the Northern Arc. The $Na_2O + K_2O$ contents also fall into a range typical of the Northern arc $(0.9 - 1.2 \text{ wt}\% \text{ K}_2\text{O}, 4.4 - 5.3 \text{ wt}5 \text{ Na}_2\text{O}; \text{Fig 4B})$. Volatiles recorded in MIs from Statia show CI content is relatively low in comparison to other systems in the Northern Arc (0.18 - 0.23 wt), Fig 4C). A wide range of H₂O is recorded (0.61 - 5.93 wt%; Figure 4D), and CO₂ is comparable to other systems in the Northern arc (26 – 216 ppm) (Copper et al., 2019). Bubbles are reported by Cooper et al. (2019), and the pressure estimated calculated are considered minima.

Cumulates from Statia have mineral assemblages and textures that are similar to those observed in xenoliths from Martinique (Cooper et al., 2019) with plagioclase, olivine, clinopyroxene, orthopyroxene, amphibole and spinel interstitial melt also present (Cooper et al., 2016, 2019). Cooper et al. (2019) calculate minimum volatile saturation pressures ranging from 0 - 426 MPa, which indicates storage at <15 km.

3.1.3 St Kitts

 St Kitts eruption products show a wide range of compositions ranging from basalt to rhyolite (e.g., Toothill et al., 2007; Melekohva et al., 2017; Higgins et al., 2021). The most recent active volcano on St Kitts is Mt Liamuiga where basaltic-andesites and andesites are most common (42.1 – 65.4 wt% SiO₂; Baker, 1984; Toothill et al., 2007; Melekhova et al., 2017; Higgins et al., 2021). Many Mt Liamuiga eruption products are considered to be hybrid magmas from mixing of basalt, basaltic andesite and andesite magmas, and are the product of open-system processes (Toothill et al., 2007). These magmas cover nearly the whole range of compositions observed in the LAA (Fig 3).

MIs hosted in plagioclase, clinopyroxene, orthopyroxene, ilmenite and amphibole from St Kitts range from 59-76 wt% SiO_2 , 1.3-4.8 wt% Na_2O and 0.6-2.5 wt% K_2O , which is within the range observed in the Northern Arc (Fig 4A, B; Toothill et al., 2007; Melekhova et al., 2017; Cooper et al., 2020). Volatiles in MIs from St Kitts record CI contents in the range 0.15-0.43 wt% (Fig 4C; Toothill et al., 2007; Melekhova et al., 2017; Cooper et al., 2020) with one MI recording 0.66 wt% CI. H_2O recorded in the MI is variable ranging from 0.4-8.2 wt%; Fig 4D; Toothill et al., 2007; Melekhova et al., 2017; Cooper et al., 2020), this is the highest H_2O content recorded in the Northern Arc. CO_2 ranges from 15-721 ppm (Fig 4E; Toothill et al., 2007; Melekhova et al., 2017; Cooper et al., 2020), though this is the highest CO_2 recorded in the northern Arc, this is still relatively low in comparison to the rest of the arc. Bubbles are reported in the St Kitts MIs (Toothill et al., 2007; Melekhova et al., 2017), however, MIs with lower H_2O or CO_2 are not associated with larger bubbles (Melekhova et al., 2017). Xenoliths from St Kitts are reported to be rich in plagioclase and amphibole.

An extensive, transcrustal magmatic mush system has been proposed by Melekhova et al. (2017) and Higgins et al. (2022) for the production of magmas at St Kitts. Depths are estimated from thermobarometry of xenoliths and seismic modelling and range from 3 – >25 km. Though the deepest part of the system is more difficult to distinguish as the cumulates are rarely observed, the deep system is hypothesised to generate basalts -basaltic andesites through fractionation which ascend to 18 – 25 km where they experience differentiation (Melekhova et al., 2017) (Fig 2). These basalticandesites are considered the parental magmas for more evolved compositions which migrate upwards and equilibrate with existing crystal mush (Melekhova et al., 2017; Fig 2). This means many eruption products will have an equilibration pressure corresponding to shallow depths despite differentiation beginning much deeper in the system. The majority of lavas erupted are supplied from the upper portion of the transcrustal system, this is consistent with experimental data which indicates many eruption products from St Kitts can be generated at 200 – 550 MPa (ca. 3 km – 15 km; Melekhova et al., 2017; Higgins et al., 2022). Though many magmas correspond to shallow depths, some melts are shown to bypass equilibration with the shallower mush system and so preserve evidence of their origin in the deeper system (Melekhova et al., 2017).

3.1.4 Montserrat

The ongoing, multiphase eruption of Soufrière Hills Volcano on Montserrat has allowed many in depth studies to be conducted on the eruption products. Soufrière Hills Volcano on Montserrat, has produced a restricted bulk composition of andesite (56 - 62 wt% SiO₂; e.g., Murphy et al., 2000; Wadge et al., 2014). No systematic changes in bulk composition have been observed since the beginning of the most recent eruption in 1995. Mixing and mingling textures are reported on Montserrat with rare, banded lava and pumice observed, however no significant difference in composition is noted between layers (Murphy et al., 2000).

Mafic enclaves are hosted throughout the andesite, with the proportion of mafic enclaves increasing from the Phase 1 (1995) deposits to the Phase 5 (2010) deposits (Barclay et al. 2010). The mafic enclaves are generally less evolved than the andesite they are hosted in (49 - 56 wt% SiO_2 (Murphy et al., 2000; Christopher et al., 2014; Plail et al., 2018)), and some overlap in composition is observed with the South Soufrière Hills magmas found in the south of the island (e.g., Baker, 1984; Murphy et al., 2000; Wadge et al., 2014). The eruption products are some of the most evolved in the Northern Arc, and do not extend to the same unevolved compositions observed on Saba and St Kitts (Fig 3).

Montserrat has a large amount of MI data available due to the large amount of work done on the 1995 – present eruption deposits. MI hosted in plagioclase, quartz and clinopyroxene from Soufrière Hills volcano are the most evolved in the Northern Arc (64 - 79 wt% SiO_2 ; Fig 4A; Devine et al., 1998; Humphreys et al., 2020; Mann et al., 2013; Cooper et al., 2020). The highest $Na_2O + K_2O$ values observed across the whole LAA arc are also from Soufrière Hills volcano MIs (2.4 - 6.3 wt% Na_2O , 0.9 - 6 wt% K_2O ; Fig 4B; Devine et al., 1998; Humphreys et al., 2020; Mann et al., 2013; Cooper et al., 2020). Xenoliths from Montserrat are reported to be comparable to those from Guadeloupe and St Lucia and are felsic and olivine-free (Kiddle et al., 2010; Melekhova et al., 2019).

MIs from Montserrat record the highest CI contents in the Northern Arc, generally ranging from 0.22 -0.59 wt% (Fig 4C; Devine et al., 1998; Humphreys et al., 2010; Mann et al., 2013; Cooper et al., 2020). H₂O contents range from 0.78 -6.9 wt%, which falls in the range recorded across the Northern arc (Fig 4D; Mann et al., 2013; Cooper et al., 2020). CO₂ contents are low, as observed in the other systems in the Northern Arc, ranging from 23 -304 ppm (Fig 4E; Cooper et al., 2020). Vapour bubbles are not reported by Cooper et al. (2020).

This provides a snapshot of the magma system as it was directly prior to the eruption. Our understanding of this system is based on the key hypothesis that an andesitic magma body is recharged by an intruding basaltic magma, which releases heat and volatiles and drives eruption (e.g., Murphy et al., 2000; Wadge et al., 2014). Studies of South Soufrière Hills Volcano reveal a distinct

 geochemical signatures in comparison to the active Soufrière Hills Volcano. This indicates that isolated melt bodies within the crystal mush result in a heterogenous system, which is vertically and laterally extensive (Devine et al., 2003; Edmonds et al., 2016).

As well as being chemically heterogenous, the Soufrière Hills system is thought to be composed of layers of mush (solid and crystalline), liquid (sub-solidus, eruptible magma) and exsolved fluid layers (volatiles exsolved from the magma on saturation; Christopher et al., 2015; Edmonds et al., 2016). The presence of fluid layers with exsolved fluids, resulting from magma recharge, may lead to instabilities in the mush system and may result in overpressures that could fuel explosive eruptions (Christopher et al., 2015; Edmonds et al., 2016). The cyclicity observed in the vulcanian eruptions was thought to be related to the ascent of different magma batches. The ascent of magma to the surface was calculated to take 5 – 13 hours, consistent with the 12-hour cyclicity of the Vulcanian eruptions. Geochemistry, petrology (e.g., Christopher et al., 2015; Edmonds et al., 2016) and geophysical studies (e.g., Paulatto et al., 2012) show the mush system extends from <4 to 16 km, with the main active reservoir between 8 – 12 km (Paulatto et al., 2012; Christopher et al., 2015; Edmonds et al., 2016; Fig 2).

3.2 The Central Arc (including St Lucia)

In the Central Arc (Guadeloupe to Dominica) andesites are dominant, with some basalts and dacites (Fig. 3; 4). St Lucia is more commonly included in the Southern Arc based on seismic data (Wadge and Shepherd, 1984), but fits into the Central Arc based on geochemistry and volcanology, so is also discussed in this section.

3.2.1 Guadeloupe

The whole rock composition of La Soufrière de Guadeloupe eruption products have also remained consistent, though they do span a wide range of compositions (51 – 61 wt% SiO₂; Touboul et al., 2007; Boudon et al., 2008; Samper et al., 2009; Ricci et al., 2017; Pichavant et al., 2018; Metcalfe et al., 2022). The 1530 CE sub-Plinian eruption (Komorowski et al., 2008; Boudon et al., 2008; Esposti Ongaro et al., 2020) shows black-and-white banded pumices with characteristic mixing and mingling textures between andesitic (ca. 62 wt% SiO₂) and basaltic-andesite (55 wt% SiO₂) compositions (Semet et al., 1981; Poussineau, 2005; Boudon et al., 2008; Pichavant et al., 2018). Deposits from the Echelle scoria cone also show a bimodal composition, with mixing textures between basaltic andesite and dacitc compositions observed. To the south of La Soufrière de Guadeloupe, the Mont Caraïbes complex erupted a basaltic composition (47 – 50 wt% SiO₂) and is often interpreted to represent the parental magma for La Soufrière de Guadeloupe (Bissainte, 1995; Metcalfe, 2022). Eruption products Mont

 Caraïbes are the least differentiated in the Central Arc, while eruption products from La Soufrière de Guadeloupe are more typical of those observed (Fig 3).

Analysis of MIs found in clinopyroxene, orthopyroxene and plagioclase from La Soufrière de Guadeloupe, and the neighbouring monogenetic cone of Echelle range from 58 - 79 wt% SiO_2 (Fig 4 A; Poussineau, 2005; Boudon et al., 2008; Pichavant et al., 2018; Cooper et al., 2020; Metcalfe et al., 2022). Major elements show no systematic changes across the Holocene eruptions (Poussineau, 2005; Boudon et al., 2008; Pichavant et al., 2018; Metcalfe et al., 2022; Fig 4). MIs hosted in clinopyroxene, orthopyroxene, plagioclase and olivine from the basaltic parental magma from Mont Caraïbes have also been measured for Guadeloupe. These MIs are notably less evolved in comparison to the MIs from La Soufrière de Guadeloupe (49 - 56 wt% SiO_2) and are the least evolved inclusions observed in the Central Arc (Metcalfe, 2022; Fig 4). Guadeloupe xenoliths are reported as plagioclase-rich, isotropic and homogeneous, but texturally diverse. Bissainte (1999) describe gabbroic cumulates and granodioritic enclaves which are interpreted as fragments of a granodioritic basement.

Guadeloupe MIs record variable CI contents ranging from 0.06 - 0.36 (Fig 4C; Cooper et al., 2020; Metcalfe et al., 2022; Metcalfe, 2022). H₂O generally falls in the range 1.85 - 4.42 wt%, with a maximum of 5.6 wt% H₂O (Fig 4D; Pichavant et al., 2018; Cooper et al., 2020; Metcalfe et al., 2022). The CO₂ contents from Guadeloupe are much higher than those recorded in the Northern arc ranging from <50 – 1500 ppm (Fig 4E; Cooper et al., 2020; Metcalfe et al., 2022). MIs from from La Soufrière de Guadeloupe are reported to be bubble-free (Metcalfe et al., 2022).

Most models of the current La Soufrière de Guadeloupe magma storage system have been based on data collected for the 1530 CE eruption (Semet et al., 1981; Touboul et al., 2007; Boudon et al., 2008; Pichavant et al., 2018). The observation of the compositionally banded 1530 CE eruption products imply that the La Soufrière de Guadeloupe reservoir is chemically and physically heterogenous. However, the relative compositional homogeneity of mineral phases observed in the 1530 CE eruption products is difficult to reconcile with this scenario.

In the absence of any geophysical evidence for a deep long-lived magma reservoir, early interpretations hypothesise the presence of an andesite magma body formed from fractional crystallisation of a basaltic-andesite parental melt (Touboul et al., 2007; Pichavant et al., 2018). The shallow andesite body must be remobilised by a magma, as the andesite body is considered to be homogenous until remobilisation caused by the arrival of basaltic magma (Semet et al., 1981; Touboul et al., 2007; Pichavant et al., 2018). With the arrival of a mafic recharge magma chemical and physical changes occur in the magma storage zone. A hybrid magma may also be formed through incomplete mixing (Pichavant et al., 2018). The magma mixing and development of instabilities in the reservoir

 can lead to eruption (e.g., Gourgaud et al., 1989; Murphy et al., 1998, 2000; Pichavant et al., 2002). Pichavant et al. (2018) suggest, based on melt inclusion volatile concentrations and experimental data, a minimum depth of the La Soufrière Guadeloupe magma reservoir between 5.6 and 7.1 km (135 – 170 MPa, based on a density of 2450 kg m $^{-3}$; Barnoud et al., 2016), and a maximum depth of 8.5 km given the absence of amphibole phenocrysts in the juvenile eruptive products .

Moretti et al. (2020a) proposed a deep gas supply from a crystal mush conceptual model as used at many similar systems to explain observations and activity (e.g., Cashman et al., 2017). This was refined by Metcalfe et al. (2021, 2022) to a vertically and laterally extensive mush system extending 6-9 km in depth (190 – 220 MPa, based on a density of 2450 kg m⁻³; Barnoud et al., 2016), which hosts evolved magmas (Fig 2). Remobilization of this mush system to produce eruptible magma may occur through the injection of mafic magma from depth into the shallow system, resulting in magma mixing. Alternatively, in eruptions where no mixing textures are observed (e.g., 1657 CE), exsolved fluids and heat from magma at depth may allow remobilization with no interaction with a mafic magma. Investigation of major and volatile elements of melt inclusions across several Holocene eruptions shows the composition of the storage zone has remained stable during this time period (Metcalfe et al., 2022). There is some evidence for a deeper storage zone, hosting less -evolved compositions based on the presence of a basaltic parental magma (Monts Caraïbes) and the basalt produced by the Echelle and Citerne scoria cones (Bissante, 1999; Legendre, 2012; Metcalfe et al., 2022). Bissainte (1999) calculated crystallization pressures of 400 – 900 MPa for Mont Caraïbes cumulates, which is equivalent to ca. 16 to 30 km depth (Fig 2).

Moretti et al. (2020) show the mush system is the source of heat and deep magmatic fluids that rise and contribute to the hydrothermal system. The heat and fluids supplied by intrusions into the mush system below 5 km are considered to be one possible cause of seismic activity (White and McCausland, 2016) and unrest episodes, as well as the potential cause of some of the more violent and long-lasting historical non-magmatic phreatic activity produced from the long-lived hydrothermal system (Feuillard et al., 1983; Komorowski et al., 2005; Villemant et al., 2005; Rosas-Carbajal et al., 2015, Moretti et al., 2020a).

3.2.2 Dominica

The whole rock composition of eruption products from Dominica ranges from 50 - 67 wt% SiO_2 (Lindsay et al., 2005; Howe et al., 2015; Boudon et al., 2017; d'Augustin et al., 2020), with no large-scale magma mixing or mingling textures reported (e.g., Howe et al., 2015; Boudon et al., 2017; Solaro et al., 2020). The eruption products are relatively evolved within the LAA whole rock trend (Fig 3), which is typical of the eruption products in the central arc. In comparison, the composition of MIs

 hosted in orthopyroxene, clinopyroxene and plagioclase from Dominica shows a narrower range (69 – 79 wt% SiO_2 , 0.2 - 4.5 wt% K_2O , 1.1 - 3.9 wt%; Fig 4A, B) and is homogenous, regardless of eruption (Balcone-Boissard et al., 2018; d'Augustin et al., 2020; Cooper et al., 2020; Ostorero et al., 2021). Xenoliths from Dominica are dominated by olivine with well-equilibrated textures (Ziberna et al., 2017; Melekhova et al., 2019).

MIs from Dominica record a similar range of CI contents (0.15 - 0.38 wt% CI) as observed in Guadeloupe and across the Central arc in general (Fig 4C; Balcone-Boissard et al., 2018; d'Augustin et al., 2020; Cooper et al., 2020). H_2O contents from Dominica are the highest observed in the Central Arc, with two distinct data clusters, one ranging from 4.5 - 7.3 wt% H_2O and the second from 1.4 - 3.3 wt% H_2O (Fig 4D; Balcone-Boissard et al., 2018; d'Augustin et al., 2020; Cooper et al., 2020). The highest CO_2 contents in the LAA are recorded in Dominica, CO_2 is variable but again generally falls into two clusters (3137 – 4012 ppm and <1856 ppm; Fig 4E; Balcone-Boissard et al., 2018; d'Augustin et al., 2020; Cooper et al., 2020). Bubble-free MIs were analysed by Balcone-Boissard et al. (2018) and d'Augustin et al. (2020).

A vertically and laterally extensive crystal mush system is also proposed for Dominica, with three components: an underplating basalt, a basaltic—andesitic crystalline mush with a liquid hybrid layer, and an interstitial rhyolitic melt which may accumulate at the top of the reservoir in a silicic cap (e.g., Howe et al., 2015). This system is hypothesised to have formed through continuous fractionation, accumulation, and disaggregation of the crystalline material of a crystal-mush along with interstitial melt. This is highlighted by crystals with disequilibrium features indicating they have experienced different histories (Howe et al., 2015). Volatile release from the underplating basalt is thought to cause vigorous convection prior to eruption. Mafic phases observed in the Dominica eruption products are remnants of incomplete mixing of basaltic material (Halama et al., 2006; Howe et al., 2015). Following the eruption and the cessation of recharge of the underplating basalt, the liquid remaining in the reservoir will begin to crystallise to ultimately remain in a crystalline state between eruptive periods (Howe et al., 2015).

However, more recently the model of mafic recharge has been discarded for some eruptions (e.g., Layou and Roseau) due to the lack of evidence for mixing in groundmass glasses and melt inclusion compositions (Balcone-Boissard et al., 2018; Solaro et al., 2020). Instead, mixing of different parts of the mush, without the need of a mafic magma, can explain many features observed for the Layou and Roseau eruptions. The system prior to the eruption is considered as a cooling system which is disturbed by a slightly hotter magma of a similar composition a decade prior to eruption (Solaro et al., 2020). This suggests the system is heterogeneous in temperature (Solaro et al., 2019, 2020).

 The large ignimbrite eruptions observed on Dominica (e.g., 60 and 24 ka BP) were fed from magmas stored at ca. 16 km, ca. 400 MPa (based on a crustal density of 2450 g/m³; Balcone-Boissard et al., 2018 and Solaro et al., 2019; Fig 2). In comparison, more recent Plinian eruptions (e.g., 8–18 ka) were fed from magma that was sourced in shallower storage regions \leq 7.3 km, ca. <200 MPa (based on a mean crustal density of 2800 kg/m³; d'Augustin et al., 2020), this is consistent with the system described for Montserrat (Christopher et al., 2015; Edmonds et al., 2016; Fig 2). The similarities in mineralogical and chemical composition, including comparable volatile element ratios for magma that fed the ignimbritic eruption and the more recent Plinian eruptions indicate a common source. This supports the existence of a transcrustal magmatic system extending from <7 – 16 km (d'Augustin et al., 2020; Fig 2).

3.2.3 Martinique

Most studies on Martinique focus on the homogeneity of the composition of eruption products in the last 13,500 years of activity, though a wide range of compositions are recorded (51 - 66 wt% SiO₂; Gourgand et al., 1989; Smith and Roobol, 1990; Pichavant et al., 2002; Annen et al., 2008). The majority of eruption products appear to be evolved in comparison to the Northern and Southern Arc eruption products (Fig 3). Mafic lavas, mafic enclaves, and mingled/mixed products are also reported in the eruptive history of the volcano (Bourdier et al., 1985; Fichaut et al., 1989a, 1989b; Gourgaud et al., 1989). MIs hosted in orthopyroxene and plagioclase from Montagne Pelée, Martinique are evolved in composition and fall into a similar range to MIs from Guadeloupe and Dominica (65 – 78 wt% SiO₂; Fig 4A; Cooper et al., 2020; Martel et al., 1998). Na₂O + K₂O falls in the upper range observed in the central arc (3.1 - 5.0 wt% Na₂O, 1.7 - 4.1 wt% K₂O; Fig 4 B; Cooper et al., 2020; Martel et al., 1998). Martinique xenoliths are comparable to those from St Kitts and are plagioclase-bearing (Cooper et al., 2016).

Volatiles from Martinique MI are reported by Cooper et al. (2020). Cl contents (0.27 - 0.30 wt% Cl; Fig 4C) fall into the range observed in the Central arc. H_2O contents, however, are generally lower than the others systems in the Central arc (<3.3 wt% H_2O ; Fig 4D) with one MI recording 5.2 wt% H_2O . CO_2 in Martinique MIs (<381 ppm; Fig 4E) is lower than observed in Guadeloupe and Dominica and is most comparable to St Lucia (Cooper et al., 2020). Vapour bubbles are not reported by Cooper et al. (2020).

The main andesitic magma reservoir beneath Montagne Pelée is inferred using the petrology of erupted rocks as well as results from experimental petrology to be at pressures of 6-9 km, ca. 200 ± 50 MPa (based on a density of 2650 kg m³; Martel et al., 1998; Fig 2). Mafic magmas have been experimentally determined to be stored at > 16 km (400 to 500 MPa), suggesting that the magmatic transcrustal system below Montagne Pelée also has a similar deeper component, like magmatic

 feeding systems identified in Dominica and Montserrat (Pichavant et al., 2002; Edmonds et al., 2016).

The model proposes that magma rising from a depth > 16 km stalls and forms a deeper storage zone

located between 12 - 16 km depth (Pichavant et al., 2018; Boudon and Balcone, 2021).

The presence of mafic magmas with an andesite bulk composition leads to the interpretation of the existence of a zoned magma storage system with a mafic zone below an andesitic zone (Pichavant et al., 2002), similar to that presented for Guadeloupe by Pichavant et al. (2018). Annen et al. (2008) proposed a mush system for Montagne Pelée based on experimental determination of the thermal evolution of the system. The formation of a long-lived persistent magma chamber was determined to be unlikely based on realistic magma injection and cooling rates. Instead, the magma system is built up by accreting sills. This injected magma then completely solidifies, existing as a highly crystalline mush with only a small part (10–20 vol%) remaining as eruptible melt to feed eruptions (Annen et al., 2008). Magmas are calculated to ascend in < 1 day from a shallow reservoir of 6 km (ca. 200 ± 50 MPa) (Martel, 2012).

3.2.4 St Lucia

In the Soufrière volcanic complex of St Lucia no large-scale mixing or mingling textures are reported in the silica-rich deposits (62 - 68 wt % SiO_2 ; Bezard et al., 2014, 2015, 2017). A wider range of compositions (basalt to rhyolite) are observed in older deposits extending this range to 50 - 68 wt% SiO_2 (18 and 1.1 Ma; Briden et al., 1979; Aquater, 1982; Le Guen De Kerneizon et al., 1983; Samper et al., 2008; Bezard et al., 2017). The most differentiated eruption products in the central arc are found on St Lucia, though generally the data fits with the trends observed in the Central Arc (Fig 3).

Fewer MIs have been studied for St Lucia; the clinopyroxene hosted MIs fall at the more evolved end of the Central Arc compositional range (76 – 78 wt% SiO_2 , 3.3 – 3.9 wt% Na_2O , 3.2 – 3.8 wt% K_2O ; Fig 4A, B; Cooper et al., 2020). The xenoliths from St Lucia contain abundant amphibole and plagioclase and only scarce olivine and are more comparable in composition to those from the central arc in comparison to xenoliths from the Southern Arc (Melekhova et al., 2019).

Cooper et al. (2020) report volatiles from St Lucia MIs, CI is relatively low compared to other systems in the Central Arc (0.14 - 0.20 wt% CI; Fig 4C). MI H_2O content falls into the range observed in the central arc, ranging from 2.0-3.6 wt%. CO_2 content (<600 ppm; Fig 4E) is comparable to that observed in Martinique MIs. Vapour bubbles are not reported by Cooper et al. (2020).

Bezard et al. (2017) present a schematic model for the St Lucia magma system. This model hypothesises three storage zones with fractionation occurring at the base of the crust (>25 km). Storage of basaltic-andesite to andesite magma is hypothesised to occur in the mid-crust, in a chamber at 580 – 720 MPa (ca. 20–26 km depth, based on a crustal density of 2660 kg/m (Christeson et al.,

 2008). A shallow chamber is also hypothesised at, 110 - 210 MPa (4–8 km depth based on a crustal density of 2660 kg/m (Christeson et al., 2008). Magma from the mid-crustal chamber recharges the shallow chamber with mixing hypothesised between the two magmas, shown by resorption textures observed in plagioclase.

3.3 The Southern Arc

3.3.1 St Vincent

Magmas from St Vincent have a narrow range of compositions, with Soufrière St Vincent producing basalt to andesite compositions (47 - 62 wt% SiO₂; Graham and Thirlwall, 1981; Heath et al., 1998; Cole et al., 2019; Fedele et al., 2021; Joseph et al., 2022). The majority of eruption deposits are basalt to basaltic andesite, with andesite mainly found in mixed magma deposits as the more evolved component. For example, banded and mingled textures are observed in the 1902–03 and 1979 eruption deposits (Carey and Sigurdsson, 1978; Graham and Thirlwall, 1981; Heath et al., 1998a). The greatest compositional variation is observed in samples from the 1902-03 eruption (50 - 55 wt% SiO₂; Cole et al., 2019) with magmas from older eruptions generally being more homogenous and more evolved (e.g., 1440 CE and 1580 CE; Cole et al., 2019). Despite the range of compositions, most of the whole rock compositions appear relatively evolved within the LAA whole rock trend (Fig 3).

MIs hosted in plagioclase, orthopyroxene, clinopyroxene and titano-magnetite from Soufrière St Vincent (55 – 77 wt% SiO₂; Heath et al., 1998; Cooper et al., 2020), are more comparable to those from the Central Arc, spanning a similar range to the MIs from La Soufrière de Guadeloupe (Fig 4A). As with the systems in the Central Arc (e.g., La Soufrière de Guadeloupe and Dominica) the MIs from Soufrière St Vincent generally, indicate the system is fed by homogenous magmas with episodic rejuvenation events (Fedele et al., 2021). Devine and Sigurdsson (1982) and Bouvier et al. (2010b) measured MIs in olivine from basaltic-andesite eruption products (43 – 60 wt% SiO₂). St Vincent xenoliths lack orthopyroxene and are rich in olivine (Melekhova et al., 2019).

The majority of MIs from St Vincent record Cl contents ranging from 0.08-0.29 wt%, with a few MIs extending the range to 0.61 wt% Cl (Fig 4C; Heath et al., 1998; Bouvier et al., 2010b; Cooper et al., 2020;). H₂O content is variable ranging from 1.50-5.3 wt% (Fig 4D; Bouvier et al., 2010b; Cooper et al., 2020), and CO₂ contents are low (76 – 103 ppm), however, this may be due to the small amount of CO₂ data available (Fig 4E; Cooper et al., 2020;). Vapour bubbles are reported by Heath et al. (1998) and Bouvier et al. (2010b), therefore pressures must be considered minimum estimates.

Soufrière St Vincent experiences relatively steady-state behaviour, fed by homogenous magmas initially stored at 7 km, ca. 200 MPa (based on a 2660 kg/m (Christeson et al., 2008)). Petrological and geochemistry studies indicate magmas are stored in a shallow crustal reservoir at ca. 7 km (and

 perhaps as shallow as 3.5 km. ca. 100 MPa (based on a 2660 kg/m (Christeson et al., 2008)). The magmas evolve and undergo homogenisation, leading to the eruption of chemically homogeneous magmas (Fedele et al., 2021) (Fig 2). The stored magmas exsolve volatiles which contribute to the build-up of pressure in the shallow system which may trigger eruptions (Cole et al., 2019; Fedele et al., 2021). The 2020 -2021 eruption is inferred to have begun with the remaining 1979 high-viscosity, degassed magma in the conduit being pushed up by the injection of new gas-rich magma (Joseph et al., 2022). The injection of gas rich magma is thought to have occurred at ca. 6 km based on the depth of seismic events (Joseph et al., 2022). The displacement of the high-viscosity magma cap by the new lower viscosity gas-rich magma resulted in an acceleration in extrusion rate and on reaching the surface experienced explosive fragmentation (Joseph et al., 2022).

However, eruption products from the 1902 -03 eruption and the presence of cumulates indicates the shallower reservoir experiences episodic perturbations by magma rejuvenation events from a less-evolved basaltic, parental magma at a deeper level calculated at ca. 13 km, ca. 400 MPa (Fedele et al., 2021) (Fig 2).

3.3.2 Kick 'em-Jenny

Kick 'em-Jenny has produced the most eruptions in the Lesser Antilles in the 20^{th} and 21^{st} centuries. Whole rock compositions range from 48-59 wt% SiO_2 , with an evolution in magma composition observed (Devine and Sigurdsson, 1995; Camejo-Harry et al., 2019). The 1972 eruption produced predominantly basalts while the more recent eruptions (e.g., 2013/2014) produced basaltic andesites (Camejo-Harry et al., 2019). Kick 'em Jenny eruption products are some of the least differentiated across the arc (Fig 3).

MIs hosted in olivine, clinopyroxene and hornblende from Kick 'em-Jenny also extend to unevolved compositions (48-67 wt% SiO₂; Fig 4A; Devine and Sigurdsson, 1995; Camejo-Harry et al., 2019) particularly when compared to the Central arc. Kick 'em-Jenny MIs also have a higher Na₂O + K₂O content in comparison to other systems in the Southern arc (2.2-7.2 wt% Na₂O, 0.7-4.3 wt% K₂O; Fig 4B; Devine and Sigurdsson, 1995; Camejo-Harry et al., 2019). MIs record the highest Cl contents across the LAA, with the majority of Cl contents generally in the range 0.31-0.66 wt%, with some MIs recording up to 0.87 wt% Cl (Fig 4C; Camejo-Harry et al., 2019). H₂O content ranges from 0.2-5.0 wt%, which is comparable to H₂O contents recorded in the Southern Arc (Fig 4D; Camejo-Harry et al., 2019). Kick 'em Jenny MIs record the highest CO₂ contents in the southern Arc, with the majority of MIs falling in the range <50-784 ppm, with two MIs at 2513 ppm and 3157 ppm (Fig 4E; Camejo-Harry et al., 2019). Bubble-free MIs were analysed by Camejo-Harry et al. (2019).

 Camejo-Harry et al. (2019) present data on the magma storage system for the submarine volcano Kick 'em Jenny, suggesting the presence of a main storage region at ca. 7 – 12 km, ca. 170 - 325 MPa (based on densities of 2500 – 2750 kg/m³; Camejo-Harry et al., 2019), with some shallower networks of melt and mush (Fig 2). Combining petrology, geochemistry and seismic data they show that the magmatic system extends through the crust with fractionation occurring deep in the system. This feeds the shallower system, which becomes increasingly evolved in composition. This vertically extensive system produces eruptions through the build-up of volatiles, generation of overpressure and destabilisation of the system. Periods of dormancy are ended by basaltic recharge at depth, which leads to fractionation and the migration of more evolved melts and the liberation of volatiles and renewed eruptive activity of the system.

3.3.3 Grenada

Eruptions on Grenada produce basalt to basaltic-andesite from scoria cones and explosion craters (Arculus, 1976; Van Soest, 2000; Stamper et al., 2014), with andesite and dacite much less common in comparison to other islands (Arculus, 1976). The most primitive compositions are observed on Grenada (42 – 67 wt% SiO₂; Cawthorn et al., 1973; Arculus et al., 1976; Thirwall and Graham, 1984; Thirwall et al., 1996; Woodland et al., 2002; Rojas-Agramonte et al., 2017), the least evolved compositions can be considered the primitive magmas of the LAA (Fig 3). The basalts in Grenada can be split into two groups: the 'low-Sr' series which are Mg-rich olivine basalts, and the 'high-Sr' series which are clinopyroxene-phyric series (Stamper et al., 2014).

The most primitive MI host in olivine are recorded in eruption deposits from Grenada however, more evolved MIs are also present (42 - 74 wt% SiO_2 ; Fig 4A; Bouvier et al., 2010a; Cooper et al., 2020). $Na_2O + K_2O$ fall into a range typical of the Southern Arc (1.5 - 4.5 wt% Na_2O , 0.3 – 3.1 wt% K_2O ; Fig 4B; Bouvier et al., 2010a; Cooper et al., 2020). Grenada xenoliths are dominated by mafic minerals but have few orthopyroxenes and plagioclase-free samples (Melekhova et al., 2019).

MIs from Grenada record CI contents in the range 0.04 - 0.33 wt%, with three points in the range 0.54 – 0.67 wt% CI and fall into the range observed in the Northern arc (Fig 4C Bouvier et al., 2010a; Cooper et al., 2020). The highest H_2O contents in the LAA are recorded in MIs which fall in the range 0.2 - 8.4 wt% (Fig 4D; Bouvier et al., 2010a; Cooper et al., 2020). CO_2 contents are low <50 – 111 ppm and are similar to the other systems in the Northern Arc (Fig 4E; Bouvier et al., 2010a; Cooper et al., 2020). Vapour bubbles are reported by Bouvier et al. (2010a), however, no relation between bubble size and water content is observed.

4 Volcanism, Eruptive Style and Volcanic Unrest Across the Arc

 The LAA has a long history of eruptions with 24 eruptions of varying types occurring since 1900, including 9 from volcanoes on Guadeloupe, Martinique, St Vincent, Montserrat and Dominica and 14 from the submarine volcano Kick 'em Jenny (Lindsay et al., 2005a; Table 1; Fig. 5). Most islands have a single volcano from which Holocene eruptions have occurred, and which are likely to erupt again in the future (e.g., Saba, Statia, Nevis, Montserrat, Martinique, St Vincent). However, more complicated systems are present with two active volcanoes in Guadeloupe (La Soufrière de Guadeloupe volcano, and the Trois-Rivières-Madeleine volcanic complex; Komorowski et al., 2005; Samper et al., 2009; Komorowski et al., 2013; 2022) and nine potentially active volcanoes in Dominica (Lindsay et al., 2003, 2005c). Since 1900, eruptions have varied in size and style ranging from subaerial phreatic (e.g., Guadeloupe 1956 and 1976-1977 (Le Guern et al., 1980; Feuillard et al., 1983; Zlotnicki et al., 1992; Komorowski et al., 2005; 2018; Hincks et al., 2014); Dominica 1997 (Mayer et al., 2017; ; Global Volcanism Program, 2023) to magmatic (e.g., Montserrat 1995 – present (Wadge et al., 2014) and St Vincent in 2020-2021 (Joseph et al., 2022). Submarine eruptions have also occurred at Kick 'em Jenny (Devine and Sigurdsson, 1995; Allen et al., 2018); Table 1; Fig 5).

Most volcanoes in the LAA are stratovolcanoes which have often experienced lava domes eruptions, particularly in the Northern and Central arcs (including St Lucia). The Northern and Central volcanoes can produce large explosive eruptions generating pyroclastic flows as well as lava domes and associated block and ash-flows (e.g., Macdonald et al., 2000; Lindsay et al., 2013; Smith et al., 2013; Bezard et al., 2014; Howe et al., 2015). Volcanoes of the Central Arc (Soufrière of Guadeloupe and Montagne Pelée) also have produced numerous explosive Plinian, VEI 4 eruptions (e.g., the P3 79 CE Plinian eruption of Montagne Pelée (Boudon and Balcone, 2021; Carazzo et al., 2020; Michaud-Dubuy et al., 2021), the 1010 CE GDS 3 eruption of La Soufrière (Legendre, 2012; Komorowski et al., 2012; Metcalfe et al., 2021a; 201b) as well as Subplinian VE3 eruptions such as the 1530 CE eruption of Soufrière of Guadeloupe (Boudon et al., 2008; Komorowski et al.? 2008; Esposti Ongaro et al., 2020). Larger magnitude VEI 5 Plinian eruptions have also been recorded, for example in Guadeloupe (e.g., the Pintade eruption ca. 42 ka from the Grande Découverte-La Soufrière volcanic complex, Komorowski et al., 2005), Dominica (e.g., the Roseau Tuff; Carey and Sigurdsson, 1980; Solaro et al., 2020) and St Lucia (e.g., the Belfond unit; Lindsay et al., 2013). However, such activity occurred 20,000 to 45,000 years ago, and Plinian eruptions of this scale are not recorded in recent history. As well as stratovolcanoes, the Southern Arc activity has produced a diversity of eruptive phenomena including small explosion craters and lava flows, whereas large dome-forming eruptions are rare due to the magma chemistry (Lindsay and Robertson, 2018).

Some of the most recent sub-aerial, magmatic activity has occurred on the islands of Martinique (e.g., 1902 – 1905; 1929 - 1932), St Vincent (e.g., 1902; 1971-1972; 1979 and 2020 - 2021) and Montserrat

 (e.g., 1995 – present). These eruptions exemplify the multi-phase, transitional activity style that occurs at volcanoes in the Lesser Antilles (Table 1; Fig 5). Here, we discuss some of the most recent and important eruptions in the Lesser Antilles. Therefore, we demonstrate the hazards the volcanoes pose, and the potential impact for the people living on the islands. We also discuss recent unrest at these systems and the implications for future eruptions.

4.1 Soufrière Hills Volcano, Montserrat

Soufrière Hills volcano in Montserrat has experienced a long period of eruptive activity, beginning in 1995 and continuing to the present day. This eruption has provided insights into a range of phenomena regarding andesite dome building eruptions including: [1] cyclicity of magma transport linked with ground deformation, [2] shallow seismicity and eruptive activity, [3] growth and collapse of andesite lava domes, [4] sector collapse and formation of debris avalanches, [5] dynamics of lateral blasts and vulcanian explosions, [6] eruption transitions from effusive to explosive activity triggered by dome collapse, and [7] sub-surface processes and structure of the system, amongst many others.

This eruption is split into five phases with intervals of minimal activity which escalated to the next phase (Cole et al., 2014a). Phases 1 - 3 were long-lived in comparison to Phases 4 - 5 which were shorter but more vigorous (Wadge et al., 2014a). The onset of the eruption was preceded by three years of elevated local seismicity (Robertson et al., 2000; Young et al., 2002; Shepherd et al., 2002; Odbert et al., 2014b) which was followed by an explosive phreatic phase that began on 18 July 1995 and lasted until 15 November 1995. At this point the onset of dome growth was observed marking the transition into the magmatic phases of the eruption.

Phase 1 (15 November 1995 – 10 March 1998) began with a cycle of dome extrusion and Vulcanian explosions leading to dome collapse and pyroclastic density current surges (Voight et al., 1998; Sparks et al., 1998; Cole et al., 1998, 2002; Robertson et al., 1998; Calder et al., 2002; Kokelaar, 2002; Wadge et al., 2014). The explosion on 17 September 1996 produced a column that reached up to 15 km and may have been of Sub-Plinian magnitude and intensity (Robertson et al., 1998). A noticeable pumice deposit was produced with ashfall in the Caribbean region, which was particularly heavy in Guadeloupe. In 1997 activity changed and two series of Vulcanian explosions occurred with a sub-daily cyclic pattern that produced a total of 88 explosions (Druitt et al., 2002b). On 26 December 1997, this phase of the eruption ended with partial edifice collapse of the old pre-eruption crater wall and part of the growing dome. This led to the emplacement of a debris avalanche deposit that reached the South-West coast and triggered a small tsunami with a maximum wave run-up height of 1 m on the western shores of Montserrat (Sparks et al., 2002). The partial edifice collapse also resulted in a sudden decompression at the base of the growing dome, triggering a violent laterally-directed

 explosion. This generated a high-energy, high-velocity, turbulent, dilute pyroclastic density current, and resulted in the most widespread destruction recorded during the eruption (Young et al., 2002; Voight et al., 2002). This first paroxysmal event in Montserrat was followed by an 18 month pause in lava extrusion (Kokelaar, 2002).

Phase 2 (27 November 1999 – 28 July 2003) was preceded by seismic swarms, ash venting and small explosions (Norton et al., 2002). This culminated in pumice-bearing explosions and later initiated the longest period of continuous lava extrusion (Wadge et al., 2014). This phase was characterised by major dome collapse events, with cyclic processes of magma flux and gas flux observed. Dome collapse events in this phase resulted in ash columns up to 9 km high (Carn et al., 2004), which also caused repeated minor ashfalls in the Caribbean region, with much of the collapse material deposited by block-and-ash flows into the sea (e.g., Le Friant et al., 2010). Phase 2 ended with a series of Vulcanian explosions and a total dome collapse of ca. 2x10⁶ m³ of lava (Edmonds et al., 2006; Voight et al., 2010b).

Prior to Phase 3 (1 August 2005 – 20 April 2007) a 3.5 month-long series of phreatic episodes was observed, these eruptions resulted in additional fracturing of the shallow regions of the volcanic edifice which facilitated magma transport (Wadge et al., 2014). Dome growth began in August 2005, with the growth rate increasing four-fold by December 2005, allowing rapid growth (Ryan et al., 2010; Wadge et al., 2014). Through the beginning of 2006 dome growth rate and direction varied and by May 2006 a lava spine with an approximate diameter of 50 m had grown. Complete dome collapse, which included the remnants of the Phase 2 dome, occurred in May 2006, producing PDCs. Following this further dome and growth collapses were observed, with magma extrusion varying, some ash venting was observed at the end of 2006 on the rapidly expanding dome. This phase was different to the previous two phases with little explosive activity observed in comparison to Phase 1 - 2 (Wadge et al., 2014).

Phase 4 is split into two periods of activity, 4A (Aug 8th to Oct 8th) and 4B (Dec 2nd to Jan 3rd), with some possible explosive activity preceding this in March 2008. Phase 4A began with escalating seismicity over 48 hours, 12 hours after this seismicity ended, a large explosion occurred producing a 12 km high eruption column and dome collapses (Chardot et al., 2010; Komorowski et al., 2010). Additional Vulcanian explosions that produced pumice fallout deposits and small pumice-rich pyroclastic density currents occurred on 3 December 2008, and 3 January 2009 (Komorowski et al., 2010). Phase 4 was short but was characterised by a high degree of explosivity leading to pyroclastic density currents. Lava extrusion rates were also high and there was a different cyclicity than observed in the previous phases (Wadge et al., 2014).

 Phase 5 (9th October 2009 – 11th February 2010) began with ash venting followed by lava extrusion and pyroclastic density currents. This was followed by large Vulcanian explosions and the termination of phase 5 with a major dome collapse on 11 February 2010 (Stinton et al., 2014b). This generated the second laterally directed explosion of the eruption, which directed high-energy, high-velocity, turbulent, dilute pyroclastic density currents northward. This resulted in significant damage on areas previously affected by pyroclastic density currents in 1997. This paroxysmal event, the last of the ongoing eruption so-far, also generated widespread ashfalls in the Caribbean region from Guadeloupe to Saint-Lucia (Komorowski et al., 2011; Cadelis et al., 2013). Since 11th February 2010, a pause in the dome growth began, which has continued up to the time of writing, making it the longest pause so far in the eruption.

Overall, the eruption at Soufrière Hills has been characterised by periods of dome-growth, dome collapse and a diversity of Vulcanian to Sub-Plinian explosions, with the eruption becoming increasingly vigorous (Druitt and Kokelaar, 2002; Fig 5). In particular, the cyclicities of this eruption have provided important observations on the nature of eruptions and have allowed a better understanding of the drivers and behaviour of this volcano (Odbert et al., 2014). The cyclicity in eruptive styles and the unique longevity of the eruption, highlight the importance of the continuous monitoring of this system, which remains active and hazardous even during quiescence periods.

Following the end of lava extrusion and the last collapse event which occurred on 11th February 2010, the Hazard Level was lowered from Level 4 to Level 3 and a pause in the eruption began (MVO Scientific Updates, 2010-21). This followed the previous pattern in the eruption where activity was minimal between eruption phases. However, it is unclear how long this pause in activity will last. Through 2010 seismicity and SO₂ emissions continued, as well as minor incandescence on the dome related to hot gasses from a deep source passing through fractures. The observed deformation pattern showed slow inflation of the volcano, with ash venting and degradation of the lava dome observed along with occasional, small pyroclastic flows. This low level of activity continued into 2011, with the Hazard Level reduced again to Level 2 in November 2011 (MVO Scientific Updates, 2010-21).

Activity remained at a low level in 2012 and was characterized by spots of incandescence on the lava dome and continued fumarolic activity and seismic swarms. Peaks in activity were often associated with ash venting, with significant ash venting observed in March 2012, resulting in the formation of a new crater. Large VT events associated with the venting are interpreted to be related to increasing pressure below the volcano from uprising magma, while the ash venting was interpreted to be phreatic in origin (MVO Scientific Updates, 2010-21).

 This low level of activity continued through 2013 and 2014 with periods of elevated seismicity and gas emissions. However, no changes to fumarolic activity or the dome were observed and in August 2014 the Hazard Level was lowered again to Level 1 (MVO Scientific Updates, 2010-21). Since 2017, activity has remained low and consistent with short-lived seismic swarms and SO₂ output generally at 200 - 400 tons per day, though some short-lived peaks in seismic activity and SO₂ output do occur (MVO Scientific Updates, 2010-21). In recent years, lahars, pyroclastic flows and rockfalls pose the most significant threat, particularly following heavy rainfall. Some larger earthquakes continue to be felt by the population, however, most felt earthquakes are now unrelated to Soufriere Hills Volcano (MVO Scientific Updates, 2010-21). The monitoring data is consistent with the previous pauses in activity observed during this eruption, with escalation in activity possible as the eruption has not been declared to be officially over. For the eruption to be considered over, the seismic activity, gas emissions and deformation must all return to substantially lower levels than have so far been observed.

4.2 La Soufrière de Guadeloupe

Though La Soufrière de Guadeloupe has not experienced a magmatic eruption since 1657 CE, the 1976 - 1977 phreatic eruption demonstrates the impact a limited VEI 2, non-magmatic, explosive eruption can have (Komorowski et al., 2005; Legendre, 2012; Komorowski et al., 2012; Rosas-Carbajal et al., 2016; Metcalfe et al., 2021a, b; Komorowski et al., 2022). This eruption also highlights the importance of clear, effective and efficient crisis response management, and risk reduction plans. The eruption posed a significant risk to the population of Guadeloupe and resulted in severe socio-economic difficulties associated with the evacuation of >70,000 people from Basse-Terre, and had a lasting influence on the population of Guadeloupe (Le Guern et al., 1980; Feuillard et al., 1983; Komorowski et al., 2005; Hincks et al., 2014; Chenet et al., 2014; Komorowski et al., 2015). One year prior to the 1976 - 77 event, volcanic seismicity began to increase with three distinct earthquake swarms (Feuillard et al., 1983; Komorowski et al., 2005; Hincks et al., 2014). Despite this increase in seismicity, no large changes in fumarolic activity were observed (Dorel and Feuillard, 1980; Feuillard et al., 1983). One month prior to the eruption a minor landslide occurred and new fractures formed (Feuillard, 2011). Between July 1976 and March 1977, 26 phreatic explosions occurred, which changed the mechanical state of the dome through the opening of new major fractures and widening and deepening of existing fractures and craters.

Some controversy has surrounded the scientific management of this eruption and the resulting crisis response decisions made by authorities (Feuillard, 2011; Komorowski et al., 2005; Beauducel, 2006; Hincks et al., 2014: Chenet et al., 2014; Komorowski et al., 2015; Komorowski et al., 2018). Particularly concerning the report of fresh, unaltered, glassy andesite which was taken as evidence for the

presence of new magma close to the surface and that the eruption was escalating rapidly (Marinelli, 1976; Brousse et al., 1977; Heiken et al., 1980). This observation had a major influence on the scientific management of the crisis, though ultimately the material was identified as non-juvenile clasts removed from a pumice fallout deposited during the 1530 CE eruption (Boudon et al., 2008; Komorowski et al., 2008).

There is also some debate on the cause of this eruption with two models proposed. The more widely accepted model relates the phreatic eruption to a 'still-born' magmatic event (Feuillard et al., 1983). Evidence for this model is provided by the depth of seismicity at ca. 6 km, consistent with the depth of the magma reservoir and SO₂ and Cl signatures which were magmatic in origin. The migration of earthquake hypocentres from depth towards the shallower system over a few hours was also observed and considered to support this model (Feuillard et al., 1983; Villemant et al., 2005; Boichu et al., 2011; Li et al., 2016). Ruzié et al. (2012) suggest new magma is being continuously injected into a shallow magma reservoir at ca. 6 km based on modelling of the flux of noble gas isotopes (⁴He/³He; R/Ra) in hydrothermal fluids and on petrological analysis of the 1530 CE eruption deposits (Semet et al., 1981; Pichavant et al., 2018). Magmatic gases are buffered by the hydrothermal system but an increase in heat flux and migration of chemically reactive fluids in the hydrothermal system are responsible for the sealing of the host-rock and resulting pressurization of the system leading to the phreatic activity observed. The injection of magma into the reservoir is interpreted as the triggering source of several unrest episodes in La Soufrière de Guadeloupe's history including new pulses in 1992, 1997-1998 (Villemant et al., 2014) and 2018 (Moretti et al., 2020).

However, Zlotnicki et al. (1992) proposed that new magma arrival is not required for a phreatic eruption to occur. Therefore, hydrothermal activity alone, with deposition of impermeable clay minerals that seal of fractures combined with high fluid circulation can result in pressurization of aquifers and phreatic eruption. Moune et al. (2022) also discuss this model for generating phreatic eruptions in the context of the more recent unrest. Independent of the exact mechanism required to generate the phreatic event of 1976-77, all gas data and the hydrothermal fluid C, He and Cl isotopic ratios indicate a persistent magma reservoir degassing and supplying fluids and heat to the shallow hydrothermal system (Brombach et al., 2000; Ruzié et al., 2012; 2013; Allard et al., 2014; Jean-Baptiste et al., 2014; Villemant et al., 2014; Tamburello et al., 2019; Inostroza et al., 2022a, b; Moretti et al., 2020a, b; Moune et al., 2022).

Following the 1976-77 eruption, monitoring of this volcano was increased to include continuous seismic and geodetic monitoring (using global navigation satellite system; GNSS), gas plume monitoring, meteorological networks, periodic extensometric surveys of lava dome fractures, fumarole gas and thermal spring sampling and thermal monitoring (OVSG-IPGP, 1999–2023;

¹₂ 893

2 893 3 894

Komorowski et al., 2005; Jacob et al., 2005; Beauducel, 2006; Villemant et al., 2005; 2014; Moretti et al., 2020a,b; Jessop et al., 2021; Moune et al., 2022; Komorowski et al., 2022). This allowed decreasing activity to be observed from 1984, with minimal activity observed through the 1980s until May 1992 when seismic swarms and a new degassing phase began with summit fumarole reactivation (Zlotnicki et al., 1994; Komorowski et al., 2001; Komorowski et al., 2005; OVSG-IPGP, 1999-2023). Over the next five years fumarolic activity extended at the summit, and then more recently along its eastern flanks, and to the top of the lava dome with the reactivation of three fumaroles (OVSG-IPGP, 1999-2021; Komorowski et al., 2005; Tamburello et al., 2019; Jessop et al., 2021). Late 1997 and early 1998 marked the onset of highly acidic chlorine-rich fluids degassing, which has continued till present day (Komorowski et al., 2005; OVSG-IPGP, 1999-2023; Villemant et al., 2014; Moretti et al., 2020a,b).

Seismic activity is characterised by numerous, low magnitude (M <1), high-frequency volcano-tectonic earthquakes which have been observed to increase in frequency and rate with twenty felt volcanic earthquakes since 1992, including ten since 2013 (Komorowski et al., 2005; Moretti et al., 2020a). Between April 2017-December 2018 unrest reached the highest level since 1976-77 (Moretti et al., 2020a), with a peak in seismicity observed on 27 April 2018 when a M 4.1 earthquake was felt by the Basse-Terre population, the largest earthquake in 42 years (OVSG-IPGP, 1999-2023; Moretti et al., 2020a).

Changes in gas chemistry were also detected before and after the April 2018 earthquake. Low CO_2/H_2S and SO_2/H_2S ratios were observed until November 2017 when a strong chemical perturbation occurred. Perturbations at the time of the earthquake resulted in high SO_2/H_2S , CO_2/CH_4 , H_2/H_2O and CO/CO_2 and He/CH_4 recorded by MultiGas and Giggenbach bottles (Moretti et al., 2020a,b; Moune et al., 2022). From June to December 2018 a decrease in SO_2/H_2S and CO_2/H_2S ratios was then observed. These ratios indicate a pulse of fluid with deep hydrothermal/magmatic origin heated and pressurised the hydrothermal system (Moretti et al., 2020a).

This episode period of accelerating unrest is interpreted as a failed phreatic eruption triggered by the ascent of heat and fluids from the deep hydrothermal and magmatic system to shallow depths (Moretti et al. 2020). Two hypotheses are formulated by Moretti et al. (2020a): [1] The deep magmatic fluids, stored at mid- to low-crustal depths in the mush system, generated an upstreaming of magmatic gases through the mush system and the crystallizing magma reservoir. This process leads to cyclic rejuvenation of the magma and exsolution of dissolved volatiles that are released into the hydrothermal system and cause heating and pressurisation. [2] Episodic fresh injections of basaltic magma from mid-crustal depths into the shallow magma reservoir of La Soufrière de Guadeloupe, located between a depth of 5.1 and 8 km triggers the pulsatory ascent of high-temperature and high-

pressure magmatic fluids into the hydrothermal system. This causes heating and pressurisation that may exceed the tensile strength of the rocks and lead to a phreatic eruption.

However, for both hypotheses, Moretti et al. (2020a) show that the multiparameter unrest data recorded prior to and after the M 4.1 earthquake, indicate that the high degree of fracturing and permeability of the dome allowed fluid pressure to be released laterally, on pre-existing deep tectonic discontinuities of the upper regions of the Grande-Découverte-La Soufrière volcanic complex (Moretti et al., 2020a). Moreover, Moretti et al. (2020a) concluded, regardless of which of these hypotheses is more realistic, the reoccurrence of unrest sequences could escalate to a magmatic eruption. This scenario would result from the presence of either; a rejuvenated magma at shallow depth (ca. 3 km below the summit) resulting from stalled small intrusions (Villemant et al., 2014), or injections of fresh undegassed magma from depth resupplying the shallow magma storage zone of the upper mush system.

Measurements of temperature and mass flux at fumaroles and thermal springs and ground temperature measurements shows that between 2010 and 2020 widespread ground heating of the summit occurred with an increase of the heat output from 0.2 ± 0.1 MW to 5.7 ± 0.9 MW (Jessop et al., 2021). The total heat flux density has also increased over the 2010 - 2020 period from 326 ± 69 W/m² - 403 ± 24 W/m², indicating an increase in thermal intensity at the summit. These changes are related to the spread of fumarolic sites over the dome and also the propagation of thermal anomalies on the summit. The observed increases in temperature, mass and heat flux correlate well with the observed accelerating seismic and degassing unrest of La Soufrière de Guadeloupe over the last decade. On the basis of this measured heat loss per unit (heat flux density, W/m²), La Soufrière de Guadeloupe is one of the most intense heat emitters globally among volcanic domes with an active hydrothermal system (Jessop et al., 2021).

Looking more closely at the long term unrest at La Soufrière de Guadeloupe, particularly at the rate of fracture opening and evolution of the permeability of the system through degassing and gas ratios, could be interpreted as cycles of sealing and reopening of the hydrothermal system (Moune et al., 2022) For example, in March 2017 during a phase of increased permeability, liberation of native S and sulphate and resulting increase of H₂S degassing and a decrease in the CO₂/H₂S ratio could indicate the release of the seal which prevented escalation to a phreatic eruption (Zlotnicki et al., 1992; Moune et al., 2022). Despite this, the cycle of sealing and reopening of fractures and transfer of heat from a lower aquifer, to an upper one (with high fluid circulation) raises concerns for a future phreatic eruption (Zlotnicki et al., 1992; Moune et al., 2022). As the shallow hydrothermal system is hosted in the hydrothermally altered core of the dome (Heap et al., 2021a; 2021b; 2022a; 2022b), any pressurisation may reduce friction and increase pore pressure along mechanically weak pre-existing

 structural discontinuities. This may lead to a partial edifice collapse with potentially devastating consequences (e.g., Peruzzetto et al., 2019; Heap et al., 2021b). Such edifice collapses could occur without the involvement of magma, as observed in the La Soufrière de Guadeloupe stratigraphic record (Komorowski et al., 2005; Rosas-Carbajal et al., 2016). These collapses are associated with moderate laterally directed explosions (up to VEI2) that can generate turbulent pyroclastic density currents of limited extension (< 5 km) as described for the 1797-1798, 1836-1837, and 1976-1977 phreatic eruptions (Komorowski et al., 2005; Rosas-Carbajal et al., 2016).

4.3 Dominica

Dominica has nine active Holocene volcanic centres spread across the island which makes it one of the highest concentrations of active volcanoes in the world (Lindsay et al. 2005; Mayer et al., 2017). These volcanoes have produced the highest erupted magma volume in the LAA (40 km³; Wadge 1984; 1986; Macdonald et al., 2000; Di Napoli et al. 2014; Mayer et al., 2017). Only one recent eruption is recorded on Dominica, but unrest in the form of seismicity and hydrothermal activity has been recorded for the nine volcanic centres. The Valley of Desolation-Boiling Lake area is one of the more active centres and experiences vigorous hydrothermal activity (Sapper 1903; Robson and Wilmore 1955; Lindsay et al., 2005; Mayer et al., 2017) and is monitored regularly by UWI-SRC.

The two most recent eruptions on Dominica have occurred from the Valley of Desolation-Boiling Lake area in 1880 and 1997, with neither eruption witnessed (Lindsay et al., 2005; Fig 1). The 1880 eruption was a large phreatic eruption with ash covering 55 km², resulting in a slight ash fall 19 km out to sea and the generation of lahars (Nicholls et al., 1880b). In comparison, the phreatic eruption occurring on 8th – 9th July 1997 was very small magnitude, however, as this eruption was unobserved little is known about the dynamics. Subsequent investigation reported non-altered lava, hydrothermally altered igneous minerals and hydrothermal minerals present (Komorowski and Hammouya, 1998). This eruption may have been triggered by the occurrence of several landslides. Fumarolic vents were observed to be covered by landslide deposits, which has been hypothesised to have resulted in pressurization of the hydrothermal system and produced a phreatic eruption (James, 1997; Komorowski and Hammouya, 1998; Lindsay et al. 2005; Mayer 2017). The Boiling Lake itself experiences considerable water level and temperature variations and experienced a small explosion of CO₂ and other gases in 1901, killing two people (Ober 1880; James 1988).

Activity at the other complexes varies greatly, with the majority of seismic and hydrothermal activity occurring on the south of the island (Lindsay et al., 2005; Fig 1). The Plat Pays volcanic complex, which is mainly comprised of lava domes, experiences a high number of seismic swarms and fumarolic activity, this complex was active as recently as 450 years ago. Also, in the south of the island are the

Morne Anglais and Morne Watt complexes which have a history of explosive eruptions and experience regular seismic swarms (Lindsay et al., 2005; Fig 1). One of the potentially most dangerous complexes is the Wotten Waven complex, which has a history of large explosive eruptions and produced the Roseau Tuff. This complex experiences hydrothermal and fumarolic activity and a future explosive eruption has the potential to affect most of Dominica (Lindsay et al., 2005).

In the north of the island the Morne Diablotins and Morne Aux Diables complexes also experience considerable periods of unrest (Fig 1). Though no historical eruptions are recorded from these complexes, and the majority of seismicity occurs in the south of the island, several periods of increased seismic activity have been recorded in 1841, 1893, 2000 and 2003 (Lindsay et al., 2005).

Finally, the Trois Pitons and Grand Soufriere Hills complexes are the least active complexes and have no evidence for recent eruptions (Lindsay et al., 2005; Fig 1). However, they are poorly studied and do still experience periods of increased seismic activity. The eruptive record is poorly understood, particularly at Grand Soufriere Hills, and until new data is available on the eruptive history, the complex is considered active (Lindsay et al., 2005).

All of Dominica's volcanoes are at the green volcanic alert level and continue to be monitored (UWI SRC Scientific Updates, 2001-22). A background level of seismicity is recorded with occasional swarms of elevated seismicity which, though significant, are considered part of the normal pattern of activity (UWI SRC Scientific Updates, 2001-22). Volcanic unrest has in the past been observed in northern (Morne aux Diables) and southern Dominica (Plat Pays Volcanic Centre). Swarms occurring in the southern complexes, particularly Morne Plat Pays and Morne Anglais, which are the youngest volcanoes on the island, are particularly significant as this is considered the most likely site of the next eruption (UWI SRC Scientific Updates, 2001-22).

4.4 Montagne Pelée, Martinique

992

996 7

999

1 993

2 3 994

4 5 995

6

8 9 997

10 11 998

12

13 $^{14}_{15}1000$

16 171001

18 191002

23 241005

25

29 301008

31 321009

36 371012

40 411014

42

46 471017

48 491018

51 ⁵²1020

53 541021

55 561022

64 65

 $^{20}_{21}1003$

²²1004

 $^{26}_{27}1006$

281007

 $^{33}_{34}1010$

³⁵1011

391013

 $^{43}_{44}1015$

451016

⁵⁰₋₁1019

 $^{57}_{58}1023$

⁵⁹1024

The eruptive record of Montagne Pelée shows a history of sub-Plinian to Plinian and dome-forming eruptions (Westercamp and Traineau, 1983; Carazzo et al., 2012; Michaud-Dubuy, 2019; Michaud-Dubuy et al., 2019; Boudon et al., 2015; Boudon and Balcone-Boissard, 2021). Many of the 8 Plinian eruptions of the last 9000 years at Montagne Pelée (e.g., P1 eruption at ca. 1350 CE; P2 eruption at ca. 330 CE, P3 eruption at ca. 79 CE) are thought to be associated with 20 – 30 km high columns which underwent collapse and produced pyroclastic density currents (Carazzo et al., 2012, 2019, 2020; Michaud-Dubuy et al., 2019). At least 5 of the numerous phases of eruptions in the last 2000 years are associated with lava dome growth and collapse (Carazzo et al., 2019, 2020; Michaud-Dubuy, 2019; Boudon and Balcone-Boissard, 2021) along with violent laterally directed explosions at the base of the dome. These explosions produced devastating, highly energetic and mobile pyroclastic density currents with a laterally spreading, dilute flow, as well as valley-channelled denser flows (Lacroix, 1904; Perret, 1935; Boudon et al., 2005; Boudon and Balcone-Boissard, 2021) as exemplified by one of the world's most devastating eruptions that occurred on 8th May 1902.

1025

 $^{1}_{2}1026$

 $_{4}^{3}1027$

⁵61028

 $^{7}_{8}1029$

 $\begin{smallmatrix}9\\10\end{smallmatrix}$

111031

12 13**1032**

 $^{14}_{15}1033$

 $^{16}_{17}1034$

181035

311042

³⁶₃₇1045

³⁸1046

 $^{43}_{44}1049$

 $^{4\, 5}_{4\, 6} 1050$

471051

 $^{50}_{51}1053$

 $^{56}_{57}1056$

⁵⁸1057

48 49**1052**

52 53**1054**

 $\begin{smallmatrix}54\\55\\1055\end{smallmatrix}$

59¹⁰³⁷601058

616263

64 65

32 33**1043**

 $^{34}_{35}1044$

39 40**1047**

 $\substack{\frac{41}{42}1048}$

19 20**1036** Prior to this eruption, a repose period of three centuries was observed. This was then interrupted by two short-lived phreatic eruptions in 1792 and 1851-52 (Tanguy, 1994; Boudon et al., 2005). Following these minor eruptions activity, a new period of unrest began in 1889 in the form of renewed fumarolic activity reaching a peak in 1902 (Chrétien, 1983; Chrétien and Brousse, 1988; Boudon et al., 2005). Seismic activity also increased, inferred from the breaking of submarine cables due to submarine landslides and mudflows and the increasing number of earthquakes felt by the population of St Pierre. The onset of eruptive activity began with phreatic eruptions on $23^{rd} - 25^{th}$ April 1902 which increased in intensity and transitioned to phreatomagmatic activity, perhaps as early as the 2^{nd} or 3^{rd} May. Activity transitioned to magmatic activity on the night of 5^{th} May, and a large glowing dome was seen on the night of $6^{th} - 7^{th}$ May 1902, and continued to grow rapidly (Lacroix, 1904; Tanguy, 1994; Tanguy, 2004; Boudon et al., 2005; Boudon and Balcone-Boissard, 2021).

The rapid rise of pressurized hot hydrothermal fluids and groundwater led to the sudden drainage of the summit crater lake, causing devastating lahars that killed 23 people on 5th May 1902 in St Pierre. Continuing explosive phreatomagmatic activity triggered new lahars during the night of 7 – 8th May that destroyed the town of Le Prêcheur killing another 400 people (Tanguy, 1994). Sudden decompression of the over-pressurised and rapidly growing lava dome resulted in a small vertical column but a large laterally-directed explosion on 8th May 1902 (Lacroix, 1904; Tanguy, 1994; Boudon and Lajoie, 1989; Boudon et al., 1990; Boudon et al., 2005; Boudon and Balcone-Boissard, 2021. This produced a very mobile pyroclastic density current which expanded rapidly and moved across topographic ridges as a high-energy, low-density pyroclastic surge (Boudon and Lajoie, 1989; Boudon et al., 1990; Bourdier et al., 1989). More concentrated block-and-ash pyroclastic flows rich in solid material from the dome were channelled in numerous valleys down to the coast. These high-velocity and highly turbulent surges caused the complete destruction of St Pierre and the death of 28,000 people on 8th May 1902 (Lacroix, 1904; Tanguy, 1994; Tanguy, 2004; Bourdier et al., 1989; Boudon and Lajoie, 1989; Boudon et al., 1990; Boudon et al., 2005; Brown et al., 2017; Gueugneau et al., 2020; Boudon and Balcone-Boissard, 2021).

Following this deadly phase, activity remained high but intermittent with strong vertical eruptions and further concentrated, high-energy, turbulent pyroclastic density currents which again affected St Pierre on 20th and 26th May, 6th June, 9th July and 30th August 1902. The 30th August flow destroyed the towns of Morne Rouge and Ajoupa Bouillon which caused an additional 1500 - 2000 deaths (Brown et al., 2017). During this explosive phase, a vertical Vulcanian explosion on 9th July occurred on the

lava dome, producing a small volume pumiceous fallout and an eruption column that collapsed to generate a concentrated, channelised pyroclastic density current (Boudon and Lajoie, 1989; Bourdier et al., 1989; Boudon et al., 1990; 2005; Boudon and Balcone-Boissard, 2021). Following this initial explosive phase, the eruption proceeded until 1905 with effusive dome and lava spine growth (Tanguy, 1994; Boudon et al., 2005; Boudon and Balcone-Boissard, 2021). This continued to produce numerous block-and-ash pyroclastic density currents from gravitational dome collapse. The currents were channelled in valleys to the south and south-west of the volcano without overflowing.

1059

 $\frac{1}{2}1060$

 $\frac{3}{4}$ 1061

51062

71063

⁸₉1064

 $^{10}_{11}1065$

 $\begin{smallmatrix}12\\13\\1066\end{smallmatrix}$

 $^{14}_{15}1067$

 $^{16}_{17}1068$

181069

²⁷₂₈1074

²⁹₃₀1075

311076

391080

 $^{40}_{41}1081$

 $^{42}_{43}1082$

441083

 $^{47}_{48}1085$

 $^{53}_{54}1088$

⁵⁵1089

45 $4\,61084$

49 501086

51 521087

56 571090

58 591091

64 65

19 201070

26

32 331077

34 351078

36 371079 This 1902-1905 eruption highlights the long periods of unrest which can be observed preceding an eruption, in this case unrest began in 1889 and continued to build to a magmatic eruption in 1902, 13 years after the onset of phreatic unrest. In comparison, the less destructive eruption of 1929 had only a couple of months of felt unrest, yet followed a similar sequence of events as the 1902 eruption. The 1929 eruption began with phreatic eruptions followed by the main explosive magmatic phase, which was followed by dome building activity and then a decrease in activity until the eruption ended in 1932 (Bourdier et al., 1989). This eruption was less powerful compared to the 1902 eruption, and as a result the impact on Martinique was much less severe (Bourdier et al., 1989).

As with the current Soufrière Hills Volcano, Montserrat eruption (1995 - ongoing), the 20th century eruptions of Montagne Pelée eruption also provides an account of transition in styles with phreatic and explosive and effusive magmatic activity observed during one eruption. Finally, the 1902 eruption in particular, reminds us of the continuing hazards posed by active LAA volcanoes.

Montagne Pelée is currently experiencing a new phase of volcanic unrest which began in late December 2018. This was observed by the network which recorded a swarm of 17 deep, distal, volcano-tectonic (VT) earthquakes (the hypocentral distance is ≤ 25 km, depth between 10-20 km below sea level) as well as a swarm of shallow-depth (down to 4 km depth) volcano-tectonic earthquakes located on the volcano (Fontaine et al., 2021; 2022). At the time the distal VT seismicity had not been entirely recognized as being of volcanic origin. Therefore the shallow-depth VT seismicity was interpreted as evidence for a reactivation of the hydrothermal systems, which is not necessarily associated with the arrival at depth of magmatic fluids.

In November 2020, the seismic unrest accelerated with respect to the rate and energy of shallowdepth, proximal VT seismicity but also, for the first time, of low frequency, volcanic seismicity. Together this indicated the onset of an increased circulation of pressurized hydrothermal fluids. This unprecedented volcanic unrest prompted the Observatoire Volcanaologique et Sismologique de Martinique (OVSM-IPGP) to recommend an increase to the yellow volcanic alert level to the authorities in charge of civil protection. This was implemented by the authorities on 4th December

2020 (OVSM-IPGP, 2020-2022). In addition, 41 hybrid and 25 long-period seismic signals have been recorded up to the time of writing on 1st September 2022 (OVSM, 2020-2022; Fontaine et al., 2021; 2022).

Signs of the current unrest have been detailed in OVSM, 2020-2022 and Fontaine et al., (2021; 2022), these signals are as follows: [1] an ongoing perturbation of the hydrothermal system, perhaps related to the circulation of hot and pressurized fluids of hydrothermal and/or magmatic origin, observed via the seismicity with high and low frequencies content. No felt earthquakes have been reported since the onset of unrest, though the number of VTs is above the base level recorded between 1st January 1999 and 1st January 2019; [2] strongly degraded, browned and dead vegetation zones observed in 2021 on the southwest flank of the volcano which show a pulsatory increase and decrease in size; [3] a minor deformation from June 2021 to June 2022 is revealed by continuous GNSS data, best modelled as a source of inflation located about 1 km below and slightly SW of the summit, above the hydrothermal system; [4] the detection of an area of underwater gas emission at shallow depths since June 2021.

The ongoing unrest features most likely reflect the ascent of a limited volume of deep magmatic fluids which reinvigorated the shallow hydrothermal circulation. Though no surface fumarolic activity is observed, extensive monitoring of this system is still required given the fact that there is no pre-eruptive unrest monitored by a multiparameter network. Although an extended period of 13 years preceded the major eruption of Montagne Pelée in 1902, we cannot expect that this is a characteristic of magmatic eruptions at Montagne Pelée after extensive times of quiescence.

4.5 Soufrière St Vincent

1092

¹₂1093

³₄1094

61095

 $^{7}_{8}1096$

 $\begin{smallmatrix}9\\10\end{smallmatrix}$

111098

12 13**1099**

 $^{14}_{15}1100$

 $^{16}_{17}1101$

181102

²¹₂₂1104 ²³₂₄1105

²⁷₂₈1107

²⁹₃₀1108

311109

³⁹1113

411114

 $^{4\,6}_{4\,7}1117$

481118

⁵³₅₄1121

 $^{57}_{58}1123$

⁵⁹1124

32 33**1110**

 $^{34}_{35}1111$

36 37**1112**

42 43**1115**

44 45 1116

49 50**1119**

51 52**1120**

 $\begin{smallmatrix} 55\\ 561122 \end{smallmatrix}$

64 65

19 20**1103**

²⁵ 26**1106**

Soufrière St Vincent is the most active subaerial volcano in the Lesser Antilles due to numerous recent eruptions (Table 1). The major historic eruptions of 1440, 1580, 1718 and 1812, and recent eruptions of 1902-03, 1971-72, 1979 and 2020 - 21 are well documented, however, the prehistoric eruptive history is less well known. The recent eruptive history reveals a range of activity from major explosive phases to periods of completely effusive dome growth (e.g., Anderson and Flett, 1903; Aspinall et al., 1973; Shepard et al., 1979; Robertson, 1992; Robertson, 1995; Cole et al, 2019; Fedele et al., 2021; Joseph et al., 2022). Two additional prehistoric eruptions (1580 and 1440 CE) suggest a cyclicity with repose period ranging between 77 and 140 years that appears to be systematically decreasing (Cole et al 2019).

The 1902-3 eruption was the deadliest eruption recorded for St Vincent with 1500 deaths (Pyle et al., 2018; Table 1). As with the 1902 Montagne Pelée eruption, unrest prior to the 1902 Soufrière St Vincent began with an increase in seismic activity. However, unlike Montagne Pelée's extended period

of unrest, increases in seismic activity are only reported from 1901, one year prior to the eruption (though a longer period of unrest, with earthquakes going unfelt by the population, cannot be discounted (Pyle et al., 2018)). Seismic activity culminated in phreatic eruptions which transitioned into a violent magmatic eruption producing pyroclastic density currents and lahars (Anderson and Flett in 1903; Roobol and Smith, 1975; Pyle et al., 2018). The eruption continued with intermittent vulcanian explosions until March 1903 (Roobol and Smith, 1975; Pyle et al., 2018).

1125

¹₂1126

 $\frac{3}{4}$ 1127

 51128

71129

91130

 $^{14}_{15}1133$

 $^{16}_{17}1134$

181135

261139 27 281140

²⁹301141

311142

³⁶₃₇1145

³⁸1146

 $^{43}_{44}1149$

 $^{45}_{46}1150$

471151

⁵²₅₃1154

⁵⁴1155

 $^{56}_{57}1156$

⁵⁸1157

48 49**1152**

⁵⁰₅₁1153

55

59¹¹³/60**1158**

616263

64 65

32 33**1143**

 $^{34}_{35}1144$

39 40**1147**

 $\substack{\frac{41}{42}1148}$

19 20**1136**

10 11**1131**

 $\begin{smallmatrix}12\\13\\1132\end{smallmatrix}$

In comparison, a completely effusive eruption was observed in 1971-72. This eruption saw the aseismic emplacement of a basaltic-andesite dome, a direct contrast to the major explosive eruption observed in 1902 (Aspinall et al., 1973; Shepard et al., 1979; Robertson, 1992). Explosive activity began 13th April 1979 following elevated seismicity and lasted for 13 days until 26 April. The explosive phase of the eruption consisted of 11 vulcanian explosions that produced eruptions columns up to 18 km. Pyroclastic flows affected several valleys surrounding the volcano, but only reached the sea at Larikai valley. The explosive phase of the eruption was followed by six months of effusive dome growth (Shepard et al., 1979; Robertson, 1995).

The most recent eruption of Soufrière St Vincent began in December 2020, making this the most recent period of volcanic activity in the Lesser Antilles (Global Volcanism Program, 2021; Joseph et al., 2022). This eruption began with an effusive phase on 27th December 2020 with dome growth in the south-west sector of the crater floor, adjacent to the 1979 dome. Increasing seismicity culminated in April 2021 with a transition from effusive to explosive behaviour, following three months of dome growth. On recommendation from the scientists from the Seismic Research Center (UWI Trinidad) the volcanic alert level was raised by the authorities from orange to red on the afternoon of 8th April 2021. This is the highest level on a four-level scale (UWI-SRC Scientific Updates, 2020-21). The increase in alert level was followed that day by the onset of rapid evacuations from the red zone (Joseph et al., 2022). The first explosion occurred on the morning of 9th April and was vulcanian in nature. This was then followed by a pause of roughly 5 hours after which sub-Plinian activity began, lasting until the 11th of April, when the first pyroclastic density currents appeared. This was followed by a period of pulsing, explosive activity that continued for the next 20 hours. Between 9th April and 22nd April 2021, 32 identifiable explosions (using seismicity, satellite imagery and visual observations) occurred with eruption columns reaching up to 16 km. After the initial intense phase of activity, discrete vulcanian explosions continued with decreasing frequency and energy (UWI SRC scientific updates 2020-21; Global Volcanism Program, 2021; Joseph et al 2022).

The explosions were associated with ashfall and pyroclastic density currents with lahars occurring later after heavy rainfall. The explosions produced significant damage to the northern parts of the island with tephra accumulation leading to collapse of buildings and destruction of crops. In May 2021, the

alert level was reduced to orange, though the volcano continued in a state of unrest with escalation in activity possible with little warning (UWI SRC scientific updates 2020-21). No casualties occurred from the eruption but with >16,000 people evacuated from the North of the island, this eruption will no doubt have socio-economic impacts on the population of St Vincent.

Through June and July 2021 activity continued to decline, thermal anomalies continued to be detected on the crater floor and were interpreted to be from a small body of magma remaining close to the floor of the Summit Crater (UWI SRC scientific updates 2020-21). Along with thermal anomalies, daily seismic activity and substantial degassing continued to occur with persistent steam emissions as the dominant observable feature, indicating the system was still in unrest. During August 2021 heavy rainfall resulted in lahars in most of the valleys on the volcano, showing the volcano still posed significant hazards. In September 2021, the alert level was reduced to yellow given that visual observations confirmed that no major changes had occurred in the crater since the end of explosive activity in April. At the end of 2021 and beginning of 2022 seismic activity continued at a low level with no significant deformation recorded since May 2021. In February 2022 plume chemistry showed decreasing SO₂ and CO₂ concentrations and by March the levels had become lower than the detection threshold, as observed in 2020 pre-eruption.

The latest update on the volcano was in March 2022 when seismic activity was reported to have reached a minimum, no significant change in deformation signal had been observed and no change in gas composition has been observed in the plume. This activity is considered to be at levels similar to background activity recorded prior to the 2020 – 2021 eruption and the alert level was lowered to green.

4.6 Kick 'em Jenny

1159

 $\frac{1}{2}1160$

³₄1161

51162

 $^{7}_{8}1163$

⁹1164

111165

12 13**1166**

 $^{14}_{15}1167$

 $^{16}_{17}1168$

181169

²¹₂₂1171

²³₂₄1172

²⁵1173

²⁹301175

311176

³⁶₃₇1179

26 27**1174**

28

32 33**1177**

 $^{34}_{35}1178$

 $\substack{38\\39}1180$

 $\begin{smallmatrix}4\,0\\4\,1\,1\,181\end{smallmatrix}$

 $\begin{smallmatrix}42\\43\\1182\end{smallmatrix}$

 $^{44}_{45}1183$

49

53 54**1188**

 $\begin{array}{c} 55 \\ 561189 \end{array}$

64 65

 $^{4\,6}_{4\,7}1184$

⁴⁸1185

⁵⁰₅₁1186

⁵²1187

 $^{57}_{58}1190$

⁵⁹1191

19 20**1170**

The submarine volcano Kick 'em Jenny has erupted 14 times in the 20th and 21st centuries, making this the most active volcano in the LAA (Figure 5). The most recent eruption occurred in 2017, following this eruption the alert level was reduced to yellow (UWI SRC scientific updates 2020). This alert level has remained at yellow due to periods of seismic unrest being recorded (UWI SRC scientific updates 2020).

Prior to the 2001 eruption, Kick 'em Jenny eruptions were not associated with precursory seismicity, as far as is known (UWI SRC scientific updates 2020). The 2001 eruption marked a change in behaviour, with this and the following 2015 and 2017 eruptions associated with precursory seismicity. Following the 2017 eruption several periods of high level seismic unrest have been recorded. The most recent period of unrest occurred from April to June 2020, which included >1000 volcanic earthquakes with a maximum magnitude 3.1 earthquake recorded (UWI SRC scientific updates 2020).

This period of unrest is interpreted to relate to magma intrusion or pressure changes (due to crystallisation or degassing) (UWI SRC scientific updates 2020). It is also hypothesised the system may have experienced sufficient magma recharge to generate eruptions without further high level seismicity, as observed for the pre-2001 eruptions. However, further periods of seismic unrest without eruption are also considered likely (UWI SRC scientific updates 2020).

⁸ 91197

10

1192

¹₂1193

³₄1194

51195

71196

5 Discussion

121198

5.1 How Reliable is the Melt Inclusion Data?

13 14**1199**

 $^{15}_{16}1200$

 $^{17}_{18}1201$

MIs can undergo significant post entrapment modifications (PEM) which can result in changes to the composition of the MI (e.g., Steele-Macinnis et al., 2011; Wallace et al., 2015; Cannatelli et al., 2016). In order to ensure the MIs are representative of the original melt care must be taken when choosing the MIs and also when processing the data.

 $^{19}_{20}$ 1202

23 24 12 04

 $\begin{smallmatrix}25\\261205\end{smallmatrix}$

²²1203

 $^{27}_{28}1206$

²⁹₃₀1207

311208

³⁶₃₇1211

³⁸1212

 $^{43}_{44}1215$

481217

 $^{55}_{56}$ 1221

 $^{57}_{58}$ 1222

32 33**1209**

 $^{34}_{35}1210$

39 40**1213**

 $\substack{\frac{41}{42}1214}$

The majority of studies have avoided or discarded MIs with obvious signs of post entrapment crystallization (PEC), cracks or bubbles (e.g., Mann et al., 2013; Cooper et al., 2020; Metcalfe et al., 2022; Supplementary datasheet 2). This ensures the MIs have experienced minimal PEMs and the composition has not been altered. For studies which report PEC, MIs with >10% PEC have been discarded (e.g., Camejo-Harry et al., 2019; d'Augustin et al., 2020). This leaves some MIs in the dataset presented here which have experienced <10% PEC, however, PEC has been shown to have negligible effects on both major and volatile elements for up to 11% PEC (Moretti et al., 2018). (Supplementary datasheet 2). Bubbles can also have a major impact on the volatile content, particularly CO₂ with up to 90% CO₂ sequestered in th bubble (e.g., Moore et al., 2015; Venugopal et al., 2020). In most studies, mis with bubbles were not analysed (e.g., Balcone-Boissard et al., 2018; d'Augustin et al., 2020). In cases where they were analysed, care has been taken to ensure the bubble size and volatile concentration did not correlate and the volatile contents were comparable to MIs without bubbles present (Supplementary datasheet 2).

 $\begin{smallmatrix}45\\46\\47\\1216\end{smallmatrix}$

49¹²¹⁷ 501218

51 52**1219**

 $\begin{smallmatrix} 53\\541220\end{smallmatrix}$

Many studies have also included additional checks on the MIs to ensure the MI has experienced minimal PEM. For example, studies which report bubbles in the MIs ensure lower H₂O and CO₂ values are not associated with larger bubbles (e.g., Melekhova et al., 2017). Balcone-Boissard et al. (2018) ensure their MIs were volatile saturated by comparing CO₂ content of melt inclusions with increasing crystallization, shown through increasing contents of incompatible trace elements (Wallace et al., 1999; Blundy and Cashman, 2008). d'Augustin et al. (2020) also show minimum H+ diffusion by comparing H₂O content with Li content. The effect of H+ diffusion has also been ensured to be minimal through analysis of deuterium (e.g., Metcalfe et al., 2022; Bouvier et al., 2010b), with MIs outside the

accepted range of δD values discarded. Finally, ensuring the MIs fall in the same liquid line of descent can provide assurance that there has been minimal PEM affecting the inclusions.

Corrections and checks to the MIs have been applied by: Toothill et al., 2007, Bouvier et al., 2010 a,b,

Melekhova et al., 2017, Balcone-Boissard et al., 2018, Camejo-Harry et al., 2019, Cooper et al., 2019

d'Augustin et al., 2020, and Metcalfe et al., 2022 (Supplementary dataset 2). However, for the Martel

et al., 1998, Mann et al., 2013 and Cooper et al., 2020 may have a higher error on pressure estimates

(Supplementary dataset 2). Based on the checks performed by the studies included here, and the fact

that MIs have minimal PEC and are not associated with cracks or Fe-Ti oxides we can be confident that

the MI dataset presented here have experienced minimal PEM. This indicates the MIs provide good

18 19 20**1234**

21

25 26**1237**

 $^{27}_{28}1238$

 $^{22}_{23}$ 1235

 $^{24}1236$

²⁹₃₀1239

 $^{31}_{32}1240$

331241

 $^{36}_{37}1243$

³⁸₃₉1244

 $^{40}1245$

 $^{45}_{46}1248$

 $^{47}_{48}1249$

491250

 $^{54}_{55}$ 1253

561254

50 51**1251**

⁵²₅₃1252

57 58**1255**

64 65

41 42**1246**

 $\begin{smallmatrix}43\\44\\1247\end{smallmatrix}$

 $\begin{smallmatrix} 34\\35\\1242\end{smallmatrix}$

1224

 $\frac{1}{2}$ 1225

5.2 Controls on Along Arc Variations

preservation of the original major and volatile composition.

Slab structure controls are also hypothesised to influence the central portion of the LAA. Slab age does not vary greatly along strike (Cooper et al., 2020; Braszus et al., 2021) and instead: (1) sediment input (Plank and Langmuir, 1998; Carpentier et al., 2008), (2) subduction of the Tiburon and Baracuda bathymetric ridges (Bouysse and Westercamp, 1990) and, (3) subduction of strongly hydrated fracture zones (Schlaphorst et al., 2019; Cooper et al., 2020; Bie et al., 2022) have been hypothesised to control along arc variations (e.g., Allen et al, 2019). The increased presence of water in the subduction zone lowers the melting point of the rocks promoting melt genesis. Fracture zones have recently been proposed to have a primary control on along arc variations in various subduction zones (e.g., Venugopal et al. 2020), but also in the LAA, in particular the Marathon and Mercurius fracture zones which underlay the Northern and Central LAA (Müller et al., 2019; Cooper et al., 2020; Bie et al., 2020; Fig. 6). Cooper et al. (2020) demonstrated this through δ^{11} B studies of melt inclusions across the arc with higher $\delta^{11}B$ values observed in the Central Arc (Fig 6) related to fluids from serpentine dehydration. In comparison, $\delta^{11}B$ values in the Northern and Southern arc are related to fluids from altered oceanic crust and sediment dehydration. The higher $\delta^{11}B$ values in the Central Arc coincide with the location of the Marathon and Mercurius fracture zones subducted beneath the Central Arc. These fracture zones most likely host the serpentine and supply substantial volumes of fluid to the Central Arc (Fig 6). This suggests that the along arc compositional variation and magmatic productivity is controlled by the distribution of subducted serpentine (Cooper et al. 2020). In turn, these variations, will result in variations in magma storage due to changes in density contrasts and influence the ascent of the magma, volatiles exsolving will reduce the density further until the neutral buoyancy point is reached. This is particularly important when considering the Central Arc which has the highest magma

productivity, shallowest storage depths and the largest number of volcanoes in a state of unrest (Fig 6).

The distribution of serpentine in the slab is hypothesised to control magma productivity and crustal thickness (Fig 6). This could also relate to the variation in composition observed along the arc with the Northern and Central (including St Lucia) arcs erupting generally more evolved compositions and the Southern Arc producing less evolved compositions and dominated by basalts and basaltic andesites (Fig 6). The correlation between the eruption of evolved magmas and the thicker crust is hypothesised to occur due to basaltic magmas becoming more likely to pond as the crust thickens, allowing further fractionation to more evolved compositions (Baker, 1982; Devine, 1995; Macdonald et al., 2000; Fig 6). This suggests that the homogenous composition produced from a narrow range of shallow storage depths in the central arc, is due to the thicker crust which is allowing for the ponding and fractionation of basaltic magmas (Fig 6). Subsequently, magma composition, which is at least partly controlled by density contrasts, crustal thickness, magma productivity and serpentine distribution, is a first order control on eruption style. This is observed in the Central arc which produce evolved compositions and large volume, explosive, caldera eruptions, dome building eruptions and associated voluminous pyroclastic density current deposits from stratovolcanoes (Macdonald et al., 2000; Lindsay et al., 2013; Smith et al., 2013; Bezard et al., 2014; Howe et al., 2015a; Lindsay and Robertson, 2018; Fig 6). In contrast, the thinner crust in the Southern Arc which allows the eruption of more basaltic magmas erupting in explosion craters and mafic lava flows, with large dome-forming eruptions being less common (e.g., Arculus, 1976; Brown et al., 1977; Thirlwall and Graham, 1984; Robertson, 2003; Lindsay and Robertson, 2018; Fedele et al., 2021).

5.3 Magma Composition, Storage and Controls on Eruption Style

5.3.1 Magma Chemistry

1256

¹₂1257

 $\overset{\circ}{6}1259$

 $^{7}_{8}1260$

⁹1261

111262

 $^{14}_{15}1264$

 $^{16}_{17}1265$

 $^{18}1266$

 $^{21}_{22}1268$

²³₂₄1269

²⁵1270

³⁰31273

³²₃₃1274

341275

 $^{40}_{41}1278$

461281

48 49 1282

501283

35 361276

37 ³⁸1277

39

42 431279

44 451280

47

51 521284

53 541285

55 561286

57 581287

61 62 63

64 65

601288

26 271271

28 291272

19 201267

12 131263

3 41258

> The Grenada magmas are the most primitive and are particularly silica-poor and could represent a potential parental magma composition which would fractionate to produce the suites of magma observed across the Arc. The whole rock compositions in equilibrium with a primitive magma are shown on Figure 3, and plot below the FeO/MgO ratio corresponding to olivine Fo₉₀, using Kd^{Ol-liq} = 0.3 (e.g., Melekhova et al., 2019). Using the compositions of the primitive Grenada whole rock we provide two models of fractional crystallisation starting at pressures of 300 MPa (White et al., 2017) using RhyoliteMELTS v1.2.0 (Fig 3; Ghiorso and Sack, 1995; Gualda et al., 2012).

> In the first model (A), the starting composition is the average of the most primitive whole rock compositions (FeO/MgO <0.7; Fig 3). In the second model (B), we used the average of the most primitive whole rock compositions with the highest CaO/Al₂O₃ ratio. The same input parameters were

used for both starting compositions which included a starting pressure of 300 MPa, a starting temperature of 1200°C (liquidus calculated by MELTS) and an oxygen fugacity buffered at NNO (stamper et al., 2014). The melt was then cooled and decompressed in three iterations due to failed convergence. The iterations were completed at increasing dP/dT (details in supplementary datasheet 3), determined by the decompression and cooling intervals. This simulated fractional crystallisation involving phases including olivine, plagioclase, orthopyroxene, clinopyroxene, amphibole, hornblende and spinel (supplementary datasheet 3). This modelled assemblage is coherent with the observed assemblage in whole rock samples across the LAA. The fractional crystallisation models predict nonlinear liquid lines of descent which both reproduce the general trend of the LAA whole rock data. This indicates the LAA magmas are related to one another by fractional crystallisation, and the differentiation trend observed can be explained by fractionation of a primitive melt with a composition similar to the most primitive Grenada eruption products (Fig 3). However, there is a large spread of data, indicating magma mixing and crustal contamination are also occurring to produce the trends within the individual systems. For example, minor assimilation of crust or sediments is observed in St Lucia and Martinique magmas (e.g., Bezard et al., 2015) and mixing textures observed in Guadeloupe (e.g., Boudon et al., 2008).

The magmas from individual volcanoes are often compositionally homogenous across long lasting eruptions (e.g., Montserrat) and across several eruptions (e.g., Guadeloupe). For the volcanoes which have been most recently active (i.e., those in the central arc, Montserrat and St Vincent) the eruption products are described as having restricted bulk compositions and few systematic compositional changes. Together this indicates the 'active region' of the magma mush system being tapped and supplying eruptions has remained consistent in composition and also stable. Indeed, in their study of CO₂-SO₂-H₂S gas emissions from Soufrière Hills in Montserrat, Edmonds et al. (2010) demonstrated that released gases must result from the mixing of shallow volatile-depleted rhyolitic gases with deep volatiles supplied by unerupted underplating mafic magma (basaltic andesite). Water content across the LAA from melt inclusions varies greatly, with large ranges observed at individual systems (Fig 6; Cooper et al., 2020). Lower water contents are generally observed in melt inclusions from the central arc, with higher water contents observed in the northern and southern arcs (Fig 6). However, the fact that melt inclusion water contents can often be affected by processes including: magma differentiation, degassing and post-entrapment crystallization or diffusion, suggests that the observed trend may be the result of additional processes following magma differentiation. Therefore, the highest water content recorded at a given volcano is considered the best estimate of the water content (Rasmussen et al., 2022).

5.3.2 Magma Storage

1289

¹₂1290

³₄1291

51292

71293

91294

 $^{10}_{11}1295$

¹²1296

 $^{17}_{18}$ 1299

 $^{19}_{20}1300$

211301

 $^{26}_{27}1304$

³⁰₃₁1306

³²₃₃1307

³⁴1308

³⁹401311

⁴¹1312

 $^{4\,6}_{4\,7}1315$

481316

 $^{55}_{56}1320$

⁵⁷1321

35 36**1309**

37 38**1310**

42 43 **1313**

 $\begin{smallmatrix}4&4\\4&5&1314\end{smallmatrix}$

⁴⁹ ⁵⁰ **1317**

51 52**1318**

⁵³₅₄1319

58 59 60 1322

61 62 63

64 65

22 23**1302**

 $^{24}_{25}1303$

28 29**1305**

13 14 12 97

 $\begin{smallmatrix}15\\161298\end{smallmatrix}$

At many systems along the arc the mush model is now the accepted storage model, with a transcrustal mush system often described. Looking closer at the individual systems, we can hypothesise that across the arc there are generally three levels of the mush storage system which varies in depth across the northern, central and southern arcs. Storage depths are often considered to be the depths at which the magma is at neutral buoyancy (Sparks et al., 2019), and due to the rheological properties of the magma (e.g., composition, crystal content, volatile abundance, gas/liquid ratios and temperature) which drive magma emplacement at different depths (e.g., Burov et al., 2003). However, more recently magma H₂O concentration has been hypothesised as a major control on the storage depth (Rasmussen et al., 2022). Storage depths have in some cases been shown to be consistent with the predicted depths of water degassing and related processes (Rasmussen et al., 2022). The variations in storage depths in the LAA are not reflected in magma storage temperature variations (Fig 6), with temperature remaining consistent across the arc. This may be due to the different methods and techniques used across the arc to calculate temperature. Bias towards measurement of one phase (e.g., cpx+liquid) and crystal rims + matrix glass, may exacerbate this and contribute to the homogenous temperature profile (Higgins et al., 2022). Melekhova et al. (2019) use an inversion approach which combines xenolith petrology and seismic receiver functions to present crustal structure along the LAA. This model shows four crustal layers which vary laterally (Figure 2). The magma system depths presented in the literature generally fit within layers 2 (6 - 15 km) and 3 (12 -32 km), except for St Lucia where the lower crust system fits into layer 4 (26 – 38 km).

5.3.2.a Lower Crust (ca. >18 km, ca. >400 MPa)

1323

¹₂1324

³₄1325

 51326

71327

91328

 $^{10}_{11}1329$

¹²1330

 $^{17}_{18}1333$

 $^{19}_{20}1334$

211335

 $^{26}_{27}$ 1338

²⁸1339

22 23**1336**

 $^{24}_{25}1337$

29 30**1340**

31 32**1341**

 $\substack{33\\34\\35}1342$

36 37**1343**

391344

 $^{40}_{41}1345$

421346

43 441347

 $\begin{smallmatrix}45\\461348\end{smallmatrix}$

 $^{47}_{48}1349$

49 50**1350**

51 52**1351**

53 54 **1352**

55 56**1353**

64 65

 $^{57}_{58}1354$

⁵⁹1355

13 14 **1331**

 $\begin{smallmatrix}15\\161332\end{smallmatrix}$

Melekhova et al. (2017) infer a depth of 25 km from primitive cumulate composition of ol+cpx+sp from St Kitts which are in equilibrium with the most primitive magmas. This is in agreement with the estimates for cumulates from other islands (>15 - >30 km; e.g., Bissante, 1999; Parkinson and Arculus, 1999; Stamper et al., 2014; Fig 6). Fractionation occurs to produce magmas which ascend into the middle crustal storage zone. However, as cumulates from this lower storage level are rarely observed it is unclear whether this is applicable across the arc. Despite this, this does provide a good estimation for the deepest part of the LAA system.

5.3.2.b Mid Crust (ca. 10 – 18 km, ca. 200 - 400 MPa)

Above the lower crustal zone is a zone of mafic-intermediate magma which, depending on the system, is generally described as basalt to basaltic-andesite in composition and associated cumulates (Tollan et al., 2012; Stamper et al., 2014; Melekhova et al., 2019). The magmas stored here are often described as the parental magmas for the more evolved magmas stored in the shallow system. Again, this mid crustal part of the system is less well studied than shallower parts but is commonly reported

between 10 – 18 km (Pichavant et al., 2002; Edmonds et al., 2016; Boudon and Balcone-Boissard 2021; e.g., Melekhova et al., 2017; Balcone-Boissard et al., 2018; Fedele et al., 2021; Fig 6). Within the transcrustal mush system, the parental magmas can migrate into the shallow part of the system and undergo processes including fractional crystallisation and magma mixing. For example, during the most recent eruption of Soufriere St Vincent seismicity indicates the initial activity during the explosive phase (23 - 24 March 2021) involved the shallow system (~6 km). This was then followed by deeper seismicity (~10 km depth; 5-6 April 2021) interpreted as fresh magma migrating from the mid system up into the shallow system (Joseph et al., 2022).

14 151364

 $^{17}_{18}1365$

¹⁹1366

²² 23**1368**

²⁴₂₅1369

 $^{26}_{27}1370$

281371

³³₃₄1374

³⁵1375

391377

 $^{40}_{41}1378$

421379

43 441380

45

49

53 541385

55 561386

29 301372

31 321373

36 371376

13

16

20 211367

1356

¹₂1357

 $\frac{3}{4}$ 1358

51359

71360

91361

 $^{10}_{11}1362$

 $^{12}1363$

5.3.2.c Upper Crust (ca. <10 km, ca. <200 MPa)

The most well-defined parts of the magma systems across the arc are the shallow zones. The shallow area of the system contains evolved magmas which are often described as homogenous (e.g., Dominica, St Vincent, Guadeloupe; e.g., Fedele et al., 2021; Metcalfe et al., 2022). Magmas from this system can display homogeneity from one eruption to the next, even with considerable repose periods (e.g., Martinique, Guadeloupe). Evolved magmas are reported to extend to the mid-crust in the Northern Arc (down to 15 km), but is consistent in the Central Arc, between 6 - 9 km (e.g., Pichavant et al., 2002; d'Augustin et al., 2020; Fedele et al., 2021; Metcalfe et al., 2022; Fig 6). Less data exists for the Southern Arc, but in St Vincent there is some evidence that the shallow system may extend up to <3.5 km (Fedele et al., 2021). However, we do acknowledge that more data is required in order to conclusively observe this trend. The upper crust system (<10 km) presented here fits into the layer 2 (6 - 15 km) proposed by Melekhova et al. (2019). This is particularly well defined in Guadeloupe, Martinique and St Vincent (Fig 2). Layer 3 (12 – 32 km) proposed by Melekhova et al. (2019) spans a wide range of depths and encompasses both the mid-crust (10 - 18 km) and lower crust (>18 km) systems presented here. This means, for example, in Guadeloupe the lower crust system fits into the Melekhova et al. (2019) layer 3 (fig 2). This highlights that the magma storage structure which is defined by magma chemistry and petrology provides a snapshot of the crustal structure along the arc.

461381 47

 $^{48}1382$

 $^{50}_{51}1383$

⁵²1384

 $^{57}_{58}1387$

⁵⁹1388

5.3.3 Processes Occurring in the Storage Zone

The shallow systems are hypothesised to contain an 'active region' with eruptible magma which supplies recent eruptions (e.g., Montserrat; Christopher et al., 2015; Edmonds et al., 2016). The active region of mush within the shallow system is generally hypothesised to be remobilised by recharge from the middle basalt to basaltic andesite region (12 - 18 km). Evidence for this is observed in the textures exhibited in lavas and pumices (e.g., banded pumices from Guadeloupe and enclaves from Montserrat; e.g., Boudon et al., 2008; Wadge et al., 2014), which are present in recent eruption

65

products showing this is an active process in triggering eruptions. However, it is important to note mixing textures are generally not consistent through a system's eruptive history (e.g., Guadeloupe; Metcalfe et al., 2022). This suggests that though recharge by the parental magma from the middle region may occur it does not always result in the eruption of mixed magma compositions. Instead, this may result in the remobilisation of the shallow system and eruption of homogenous magmas and dominantly more evolved liquids in the form of melt inclusions. Also suggested as a hypothesis for remobilisation of the shallow system, is mixing of magmas with a similar composition (Solaro et al., 2019). Or alternatively, through volatiles and heat released from the parental magma migrating up through the system and resulting in remobilisation in the shallower system, with no need for direct mixing (Christopher et al., 2010; Metcalfe et al., 2022).

1389

¹₂1390

³₄1391

51392

71393

 $\overset{\circ}{9}1394$

¹⁰₁₁1395

¹²1396

13 14 13 97

 $\begin{smallmatrix}15\\161398\end{smallmatrix}$

¹⁷ ¹⁸ **1399**

19 20**1400**

 $^{21}_{22}1401$

 $^{23}_{24}1402$

²⁵1403

 $^{29}_{30}1405$

311406

 $^{36}_{37}1409$

³⁸1410

 $^{45}_{46}1414$

471415

⁵²₅₃1418

⁵⁴1419

26 27**1404**

28

32 33**1407**

 $^{34}_{35}1408$

39 40**1411**

 $\begin{smallmatrix}41\\42\\1412\end{smallmatrix}$

 $^{43}_{44}1413$

48 49**1416**

⁵⁰₅₁1417

55 56**1420**

57 58**1421**

64 65 However, we cannot discount the effect of the well-developed hydrothermal systems present. The hydrothermal systems present at the active volcanoes, including Montserrat, Guadeloupe, Dominica, Martinique and St Vincent. This often complicates the interpretation of monitoring signals due to the scrubbing of magmatic gases, in particular SO₂, which often buffers and suppresses the magmatic signal (Moune et al., 2022). Recent research highlights the potential importance of the hydrothermal systems in generating eruptions (Zlotnicki et al., 1992; Mayer et al., 2017; Moune et al., 2022).

Phreatic eruptions in particular, which can be generated without any change in the magma recharge zone at depth, can be generated due to the sealing of fractures in the hydrothermal system which increases the pressure in deep aquifers to potentially generate an eruption (e.g., Moune et al., 2022). This has been discussed as a potential cause of the 1976-77 La Soufrière phreatic eruption (Zlotnicki et al., 1992) and given the build-up of hydrothermal pressure observed in 2018, it may have led to a phreatic eruption if the fractured state, hence the high permeability of the dome had not allowed for release of the pressure (Moretti et al., 2020a; Moune et al., 2022). The effect of the upper system has also been discussed in the context of magmatic eruptions from La Soufriere Guadeloupe, where the eruption style of magma ascending from the active region of the storage zone is affected by the state of the upper system. Though ultimately the main driver of an explosive eruption is the supersaturation of volatiles in the magma and brittle failure of a magma. Metcalfe et al. (2022) hypothesise that eruption style at La Soufriere de Guadeloupe is controlled by magma ascent rate, with faster magma ascents resulting in larger, more explosive eruptions. Along with magma composition and ascent rate, the state of the hydrothermal system can also influence eruption style and could be responsible for the range of eruption styles produced by each individual system. A slow ascending magma experiencing feedbacks between degassing and crystallization will be expected to erupt with low explosivity or effusively, however, sealing of the hydrothermal system and a reduction in permeability

may favour the accumulation of gas, leading to over pressurisation and an explosive eruption (e.g., Cassidy et al., 2018; Metcalfe et al., 2022).

1422

 $\frac{1}{2}$ 1423

61425

⁷₈1426

⁹1427

 $^{14}_{15}1430$

 $^{16}_{17}1431$

181432

 $^{21}_{22}1434$

 $^{23}_{24}1435$

²⁵1436

 $^{29}_{30}1438$

311439

 $^{36}_{37}$ 1442

³⁸1443

40**1444** 41 42**1445**

⁴⁵1447

 $^{52}_{53}$ 1451

541452

⁵⁹₆₀1455

26²⁷1437

28

32 33**1440**

 $^{34}_{35}$ 1441

39

 $^{4\,3}_{4\,4}1446$

46¹⁴⁴⁷448

 $\begin{smallmatrix}48\\491449\end{smallmatrix}$

⁵⁰₅₁1450

55 56**1453**

57 58**1454**

61 62 63

64 65

19 20**1433**

10 11428

 $\begin{smallmatrix}12\\13\\1429\end{smallmatrix}$

 $\begin{smallmatrix}3\\4\,1424\end{smallmatrix}$

In order to provide an appraisal of the prevalent degassing process (decompression degassing vs CO_2 -infiltration), integrated into a fast and comprehensive visualization of the volcano plumbing systems from their source to the surface, we provide pressure vs CO_2 (gas) diagrams (Fig 7). This has been used in literature to: [1] identify degassing processes such as decompression degassing and CO_2 -fluxing (Mangiacapra et al., 2008; Barsanti et al., 2009; Arienzo et al., 2010; Moretti et al., 2013, 2019; Caricchi et al., 2018; Papale et al., 2022), and [2] provide a straightforward petrologic/geochemical image of volcano plumbing systems which integrates geophysical information and highlights depth intervals of magma storage. The accuracy of this representation is highly dependent on the performance of the adopted model for volatile melt-saturation, in particular, the model's sensitivity to compositional variations from deep to shallow regions (Barsanti et al., 2009; Papale et al., 2022). Among compositional variations, the redox-induced partitioning of iron between FeO and Fe₂O₃ plays a major role in shifting the equilibrium pressure of H_2O-CO_2 saturation by a factor comparable, or even superior to, that of analytical errors on dissolved H_2O and especially CO_2 contents measured in melt inclusions (Moretti, 2022).

For given fO₂ values we calculated the iron oxidation state of each MI by means of the Ottonello et al. (2001) model extended to P> 1 bar and hydrous conditions, as in Moretti (2005). We first computed Fe³⁺/Fe_(tot) of MIs, and therefore FeO and Fe₂O₃ contents, by using guess pressure values. Saturation pressures (P_(fluid)) from the Papale et al. (2006) model were then used to update Fe³⁺/Fe_(tot) values via the redox model of Moretti (2005) and the new FeO and Fe₂O₃ values were entered into the Papale et al. (2006) computation for pressure. Two to three iterations were sufficient to obtain consistent sets of fO₂-Fe³⁺/Fe_(tot)-P_(fluid) values for the two models combined and solve the mutual effects played by FeO-Fe₂O₃ partitioning on equilibrium fluid pressures at H₂O-CO₂ saturation and the role of dissolved water on iron oxidation state (Moretti and Papale, 2004; Papale et al., 2006; Moretti, 2022, Moretti and Ottonello, 2022; Papale et al., 2022 for detailed discussions and examples on different melt compositions including basalt and andesite. When we begin to consider data from across the arc, the P vs CO₂ data (Fig 7) shows the processes of decompression and fluxing are occuring above the Moho, and between ca. 200 and 100 MPa (ca. 4 - 8 km). The data is spread over the whole H₂O-CO₂ range, giving us an estimate of the main levels of emplacement in the crust. Further spread in the gas composition may occur at this crustal level (ca. 200 -100 MPa, ca. 4 - 8 km) due to magma differentiation and magma mixing. There are two main scenarios: (1) the first scenario is a 'static' scenario, wherethe data is spread over a large XCO₂(gas) domain for a pressure interval. This is indicative of magma ponding at a given depth interval where H₂O and CO₂ fractionate due to fractional

crystallization or CO₂-driven dehydration processes. (2) the second scenario is a 'dynamic' scenario where we identify paths of magma ascent with either XCO₂ increase (CO₂-fluxing) or XCO₂ decrease (decompression degassing).

The P vs CO₂ data indicates in the Northern Arc, St Kitts and Montserrat MI CO₂ decreases with decompression of the magma across pressures of ca. 240 - 100 MPa (Fig 7A). However, MIs from Statia are experiencing CO₂ fluxing, shown by the CO₂ increasing with decompression across the same pressure range of ca. 240 – 100 MPa (Fig 7A). There are also a small cluster of St Kitts MIs at a higher pressure (>300 MPa) which are affected by CO₂ fluxing (Fig 7A). In the Central arc decreasing with decompression is affecting the CO₂ content in the majority of the MIs, this generally occurs across pressures of ca. <200 MPa (Fig 7B). Martinique and St Lucia MIs experience decompression over a narrower range (ca. <130 MPa) (Fig 7B). The Dominica MIs form a bimodal distribution, the data from Balcone-Boissard et al. (2018) (Fig 7B), has a very hydrous source and experiences CO₂ fluxing over pressures from 375 – 150 MPa. In comparison, the data from d'Augustin et al. (2020) is comparatively CO₂-rich, with CO₂ decreasing with decompression. The majority of these MIs from d'Augustin et al. (2020) experience decompression at <200 MPa, however, there are some MIs which are deeper at >500 MPa. In the Southern Arc, decompression and CO₂ fluxing are affecting MIs, generally these processes occur at < 200 MPa, however, Grenada has a deeper source down to ca. 400 MPa (Fig 7C). Though there are only a few MIs data points for St Vincent, MI CO₂ is decreasing with decompression across a narrow pressure range (150 – 180 MPa; Fig 7C), however, with more data this range may be extended. The Kick 'em Jenny MIs show a wide spread of data, which also shows CO₂ decreasing with decompression. There are also two high pressure (ca.600 MPa), CO₂-rich data points which are outliers from the distribution (Fig 7C). Grenada has a very hydrous source and experiences CO2 fluxing over a wide range of pressures (60 – 400 MPa; Fig 7C).

5.4 Perspectives and Limitations

1456

 $^{1}_{2}1457$

³₄1458

61459

 $^{7}_{8}1460$

⁹1461

111462

 $^{14}_{15}1464$

 $^{16}_{17}1465$

181466

 $^{21}_{22}1468$

²³₂₄1469

²⁵1470

³⁰₃₁1473

³²₃₃1474

341475

³⁹401478

35 36**1476**

³⁷₃₈1477

 $\substack{\frac{41}{42}1479}$

 $\begin{smallmatrix}43\\441480\end{smallmatrix}$

 $\begin{smallmatrix} 45\\ 461481\end{smallmatrix}$

 $^{47}_{48}1482$

52 53**1485**

 $\begin{smallmatrix} 54\\55 1486\end{smallmatrix}$

59¹⁴⁸⁹

616263

64 65

 $^{4\, 9}_{5\, 0}1483$

511484

^{5ο}571487

⁵⁸1488

26 27**1471**

 $\begin{smallmatrix}28\\29\\1472\end{smallmatrix}$

19 20**1467**

 $\begin{smallmatrix}12\\13\\1463\end{smallmatrix}$

Despite the wealth of knowledge and understanding of the LAA there is still much to be learned about each magmatic system and about the LAA as a whole. In particular, we need to improve our understanding of the geometry of the deeper parts of the LAA magma storage systems to provide a more complete picture of this system. Understanding the variations in pressure, temperature and depth of the deep magma storage system may help provide links with the variations in mineralogy and chemical composition observed through the system. This could be done, for example, through seismic imaging across larger areas and and over longer seismic lines which would extend the data collected by the VOILA project (refs). In addition, deep penetration multichannel seismic (e.g., Laigle et al., 2013), gravity surveys and magnetotellurics imaging at sea using ocean bottom stations (e.g., Darnet et al., 2020) may help to resolve and provide additional information on the structure of the

magmatic reservoir. This should include understanding the lateral extent of the storage systems and 'active regions' of mush, with particular focus on Dominica which appears to have a much more laterally extensive system in comparison to the other islands (Balcone-Boissard et al., 2018; d'Augustin et al., 2020).

1490

¹₂1491

³₄1492

51493

 $^{7}_{8}1494$

 $^{9}_{10}1495$

111496

12 13**1497**

 $^{14}_{15}1498$

 $^{16}_{17}1499$

181500

²³₂₆1504 ²⁷₂₈1505 ²⁹₃₀1506

311507

 $^{36}_{37}1510$

³⁸1511

 $^{42}_{43}1513$

441514

 $^{47}_{48}1516$

 $^{49}_{50}1517$

⁵¹1518

 $^{56}_{57}$ 1521

⁵⁸1522

52 53**1519**

 $\begin{smallmatrix}54\\55\\1520\end{smallmatrix}$

59¹³²²601523

616263

64 65

32 33**1508**

 $^{34}_{35}1509$

39 40**1512**

41

 $\begin{smallmatrix} 45\\461515\end{smallmatrix}$

19 20**1501** To understand the role of the parental magmas in the different systems and how this varies along the arc could include refining our understanding of how the parental magma remobilises the shallow system. Though remobilisation by a parental magma has been proven in many cases, there are many eruption products, which show no evidence for mixing a less evolved magma demonstrating the parental magma is not always erupted. This creates a bias in the geochemistry dataset as the evolved magmas from the shallow system are more often erupted, with fewer examples of the parental and primitive magmas. This along with the homogenous compositions observed in magmas erupted from the shallow system requires detailed investigation of eruption deposits to better understand if fine-scale mixing textures are present. This will allow us to better understand how the parental magma interacts with the shallow system and why it is not consistently erupted.

Understanding the volatile processes occurring, and in particular how degassing from various depths across the vertically extended magma system contributes to the gas ratios measured at the surface (e.g., Metcalfe et al., 2023,; Moretti et al., 2023). This requires an integration of melt inclusion volatile data and gas monitoring data which is available for many systems which have long-term monitoring. In addition, understanding the presence and accumulation of exsolved fluids in the system as the abundance of exsolved volatiles can affect the evolution and growth of the magma reservoir (e.g., Degruyter et al., 2017; Rasmussen et al., 2022). Understanding the relationship between the presence of exsolved volatiles to the depth and growth of the magmatic systems in the LAA, may be key to understanding along arc variations in the magmatic systems.

The majority of eruptive activity in the 20th century has occurred in the Central and Southern arcs, with the only eruption in the northern arc being in Montserrat. The majority of eruptions in this period have been vulcanian eruptions, dome eruptions and phreatic eruptions (Fig 5) and it would be reasonable to assume any future activity will also take this form, with less frequent sub-Plinian to Plinian size eruptions interspersed. However, it is also important to consider the large pumiceous pyroclastic flow deposits of Guadeloupe, Dominica and St Lucia. The Roseau and Layou tuffs in Dominica (Howe et al., 2014), the Belfond Unit on St Lucia (Lindsay et al., 2013) and large Plinian eruptions from Grande-Découverte and Carmichaël volcanoes on Guadeloupe (Komorowski et al., 2005; Legendre, 2012) and though much less frequent in the eruptive record, these large Plinian eruptions are important to consider, as such eruptions would impact the entire region (Lindsay and Robertson, 2018)

Volcano monitoring has shown major advancements over the last fifty years, however, the period of monitorable unrest can vary greatly even within the same system. In the case of St Vincent, the two most recent explosive eruptions have had very short periods of monitorable unrest (on the order of days for the 1979 eruption and 2 months for the 2020 eruption (onset in November 2020; Joseph et al., 2022; UWI SRC scientific updates 2020-21). In the case of the St Vincent 2020 eruption, the 2 months of unrest was followed by an effusive phase of eruption with evacuation not taking place until the explosive phase of eruption had begun (Joseph et al., 2022). Other systems such as La Soufrière de Guadeloupe could also potentially have short periods of monitorable unrest prior to eruption, as shown by diffusion timescales (e.g., Metcalfe et al., 2021 a,b). Diffusion timescales allow the calculation of the time between the last magmatic process that destabilizes the magma in the storage zone and eruption, for La Soufrière de Guadeloupe, this is calculated to be on the order of weeks for even large explosive eruptions at this system (Metcalfe et al., 2021a,b). The short time frames of escalation from monitorable unrest to eruption and then an explosive phase requires efficient and effective monitoring plans, to allow for timely and successful crisis management and evacuation, as was demonstrated by the remarkable crisis response to the Soufrière of St Vincent eruption in 2020 (Joseph et al., 2022). Much can be learnt from the handling of the 2020 Soufrière St Vincent eruption and the support that has been provided for the evacuated people. However, though people begun to return to their homes a few months after the eruption, some people remain displaced and support had to be continued over years after the eruption in order to facilitate social and economic recovery (Joseph et al., 2022). This is highlighted by the 1995 Soufrière Hills eruption on Montserrat, where following the evacuation of >6,000 people and a population reduction from ca. 11,000 pre-eruption to ca. 4,000 post-eruption, only 1000 people have returned (Kokelaar, 2002; Aspinall et al., 2009; Barclay et al., 2019). As previously discussed, a wide variation in eruption styles is observed across the arc as exemplified

1524

¹₂1525

³₄1526

51527

71528

91529

¹⁰₁₁1530

¹²1531

141532

 $^{17}_{18}1534$

¹⁹₂₀1535

211536

 $^{24}_{25}1538$

²⁶₂₇1539

²⁸1540

321542

³³₃₄1543

³⁵₃₆1544

³⁷1545

391546

 $\begin{array}{c} 431548 \\ 44 \\ 451549 \end{array}$

 $^{4\,6}_{4\,7}1550$

481551

⁵⁵₅₆1555

⁵⁷1556

49¹³³¹501552

51 52**1553**

⁵³₅₄1554

58 59**1557**

64 65

 $\begin{smallmatrix} 40\\41\\1547\end{smallmatrix}$

42

29¹³⁴⁰30**1541**

22 23**1537**

 $\begin{smallmatrix}15\\161533\end{smallmatrix}$

by the eruptions in the 20th century (Fig 5). The hazards posed by eruptions need to be clearly conveyed to the populations with volcanoes in a state of unrest, particularly on islands where volcanic risk is not necessarily considered high by the population (e.g., Guadeloupe; Chenet et al., 2014). Though the eruptions occurring in the early 20th century (e.g., Montagne Pelée 1902 and Soufrière St Vincent 1902) resulted in a large number of casualties (>30,000 deaths), advancements in science and technology have allowed a better understanding and monitoring of the volcanoes of the LAA. This has undoubtedly prevented large numbers of casualties in eruptions in the later 20th century, however, in most cases, evacuations of people remain unavoidable (Table 1). In some cases, evacuation becomes long term displacement and results in major socio-economic impacts and in the case of the La Soufrière de Guadeloupe 1976 eruption, a loss of trust in scientists and authorities (Hincks et al., 2014;

Chenet et al., 2014; Komorowski et al., 2018). This highlights the need for future crises to be managed with care and transparency to limit the socio-economic impacts and maintain the relationship between scientists, authorities and the population.

6 Conclusions

1558

¹₂1559

³₄1560

61561

101563

121564

¹³1565

151566

²² 23**1570**

²⁴₂₅1571

 $^{26}_{27}1572$

281573

³³₃₄1576

³⁵1577

371578

³⁹1579

 $^{4\,6}_{4\,7}1583$

⁴⁸1584

 $^{53}_{54}1587$

40 41 1580

42 43**1581**

 $^{44}_{45}1582$

49 50**1585**

 $\begin{smallmatrix} 51\\ 52 \end{smallmatrix} 1586$

55 56 1588

57 58**1589**

59 60**1590**

61 62 63

64 65

29 30**1574**

³¹₃₂1575

16 17**1567**

 $^{18}_{19}1568$

20 21**1569**

7 8**1562**

In this review of the LAA we have focused on the magma storage system, geochemistry and recent eruptive history. We have highlighted investigating trends across the arc can be useful to provide more context for each system. The distribution of subducted serpentine has a first order control on magmatic productivity (Fig 6), compositional variation and variation in magma storage depth as serpentine can supply substantial volumes of fluid to the arc (Cooper et al., 2020). This is particularly important to consider in the Central Arc where evolved magmas are stored at shallow depths and are likely to erupt explosively in the near future, given the unrest observed at many systems in LAA.

Through this review we show that there appears to be three different levels of magma storage within a vertical and laterally extensive, transcrustal magma mush. The deepest storage area is the least well defined but is most likely at >18 km depth. Above this, at ca. 10 - 18 km are the parental magmas which undergo fractional crystallization to produce more evolved magmas which are stored in the shallow system at ca. <10 km. Within the shallow mush system there is an 'active region' which has supplied the most recent eruptions, and is most likely remobilised by magma, heat and volatiles from the parental magmas at 10 - 18 km. Eruption products from recent eruptions are often described as having restricted bulk compositions with few systematic compositional changes. This indicates the 'active region' of the magma systems supplying eruptions can remain homogenous in composition and also stable over long periods of time, perhaps by buffering recharge from depth.

Relating the sub-surface processes occurring leading up to an eruption, and the monitorable surface observables remains a challenge. Adapting current monitoring strategies to detect, in a timely manner, the entire eruption timeline from the point at which sub-surface processes effectively generate recordable signals on the surface would greatly enhance monitoring and crisis management strategies. However, many uncertainties must be addressed within this including understanding the surface observables in terms of the sub-surface processes, timescales, and dynamics. In addition, understanding the modulation, abortion and escalation of sub-surface processes and the probability it can lead to an eruption are also important and complicated factors to consider for unrest thresholds, alert levels and early-warning systems.

Each island in the LAA has an active volcano with eruptions occurring in the Holocene, and 24 eruptions since 1900. Recent eruptions demonstrate the volcanoes of the LAA can result in thousands of deaths, large scale and long-term displacements and severe economic impacts. Though

advancements in science, technology and our understanding of LAA volcanoes has undoubtedly prevented large numbers of casualties in the late 20th and 21st centuries, large evacuations of people remain unavoidable. Long term displacements of people require continued support to facilitate social and economic recovery. The majority of recent eruptive activity has occurred in the Central and Southern arcs, and though the northern arc should not be neglected, research focus should be based on where the next eruption is most likely to occur. This should include understanding the lateral extent of the storage systems and 'active regions' of mush, and as mentioned previously, with particular focus on Dominica which appears to have a much more laterally extensive system in comparison to the other islands. This also provides an area where monitoring efforts should be concentrated, in particular renewed unrest in Martinique and ongoing unrest in Guadeloupe should continue to be monitored carefully. This should include further studies of past eruptions to provide further constraints on the magma storage and behaviour and also careful monitoring of the hydrothermal systems. Overall, further research on the LAA must continue to be underpinned by the hazardous nature of the system and the tens of thousands of people that can be affected by even a small eruption. Continuing our advancement in understanding of the LAA is essential to continue to improve monitoring techniques, reduce the impact of eruption and provide clear crisis management.

Data Availability

1591

¹₂1592

³₄1593

51594

71595

91596

¹⁰₁₁1597

¹²1598

141599

¹⁷₁₈1601

 $^{19}_{20}1602$

211603

 $\begin{smallmatrix}24\\25\\1605\end{smallmatrix}$

 $^{26}_{27}1606$

22 23**1604**

 $\begin{smallmatrix}28\\291607\end{smallmatrix}$

30 31**1608**

32 33**1609**

³⁴
³⁵1610

³⁶
³⁷
₃₈
1611

40 41 1613

42 43**1614**

 $\begin{smallmatrix}44\\45\\1615\end{smallmatrix}$

46

50 51**1618**

52 53**1619**

57 581**622**

59 60**1623**

616263

64 65

 $^{47}_{48}1616$

⁴⁹1617

551620

⁵⁶1621

³⁹1612

 $\begin{smallmatrix}15\\161600\end{smallmatrix}$

Our compiled whole rock and melt inclusion data set are available (supplementary material dataset 1), along with the MELTS models (supplementary dataset 3).

Author Contribution Statement

AM collated the data and drafted the manuscript and figures. J-CK and SM supervised AM during the PhD project and fieldwork this paper stemmed from. RM conceptualized the Pressure-CO₂,gas diagram, performed calculations and with AM discussed and interpreted the results. All authors discussed the data, wrote and revised the manuscript and the figures.

Acknowledgements

The PhD scholarship of AM was co-funded by the "Make our Planet Great Again" initiative (Campus France) and the IPGP Ecole Doctorale. We thank IPGP for general funding to the Observatoires Volcanologiques et Sismologiques (OVS), the INSU-CNRS for funding provided by Service National d'Observation en Volcanologie (SNOV), a Tellus-Aleas project to SM (2020), Insights into the dynamics of the active hydrothermal system of La Soufrière de Guadeloupe from past eruptions), and the French Ministère pour la Transition Ecologique et Solidaire (MTES) for financial support. This work has been supported by the Clervolc (UCA-LMV), the AO-IPGP 2018 project "Depth to surface propagation of fluid-related anomalies at La Soufrière de Guadeloupe volcano (FWI): timing and implications for

volcanic unrest" (coord.: R. Moretti), the project "Vers la Plateforme Régionale de Surveillance Tellurique du 50 uture" (PREST) co-funded by INTERREG Caraïbes V for the European Regional Development Fund, and the European Union's Horizon 2020 research and innovation programme, under grant agreement No 731070 (EUROVOLC project). This work was supported by the Institut National des Sciences de l'Univers (INSU-CNRS) and the CASAVA Project funded by the French Agence Nationale de la Recherche, 2009-2015 (ANR-09-RISK-02). The authors thank the OVSG-IPGP team for logistical support and help with data collection. We are grateful for help and information from Laurence and E. Barret (Vert Intense, Guadeloupe), we are grateful to P. Cole for providing St Vincent whole rock data and to T. Druitt for encouraging this review. We thank O. Higgins and two other anonymous reviewers for their constructive reviews which helped improved the manuscript. This study contributes to the IdEx Université Paris Cité ANR-18-IDEX-0001 and is Laboratory of excellence

Figure Captions

ClerVolc contribution number XX.

1624

¹₂1625

³₄1626

51627

71628

91629

 $^{10}_{11}1630$

¹²1631

 $^{17}_{18}1634$

¹⁹₂₀1635

²¹₂₂1636

²⁷₂₈1639

²⁹₃₀1640

311641

³⁶₃₇1644

³⁸1645

 $^{43}_{44}1648$

 $^{45}_{46}1649$

471650

 $^{52}_{53}$ 1653

 $^{56}_{57}1655$

⁵⁸1656

48 49**165**1

⁵⁰₅₁1652

 $\begin{smallmatrix}54\\55\\1654\end{smallmatrix}$

59 601657

616263

64 65

32 33**1642**

 $^{34}_{35}1643$

39 40**1646**

 $^{41}_{42}1647$

23 24**1637**

 $\begin{smallmatrix}25\\261638\end{smallmatrix}$

13 14**1632**

 $\begin{smallmatrix}15\\161633\end{smallmatrix}$

Figure 1 Schematic map of the Lesser Antilles (adapted from Wadge 1986 and Leone et al., 2019). The Lesser Antilles arc bifurcates at Martinique with the outer Eo-Oligocene arc making up the Limestone Caraïbes and the inner Pliocene and Pleistocene making up the current active arc. The major volcanic centres which are <2 Ma, are split into three areas of the arc: Northern, Central and Southern (Wadge and Shepherd, 1984) including the submarine volcano Kick 'em Jenny. Also shown are the active volcanoes which have had eruptions since 1270 CE (red triangles) and eruptions in the Holocene (orange triangles). These twenty-one Holocene active volcanoes have the potential to impact tens of thousands of people living in the Lesser Antilles. The photographs show the variation in morphology: St Kitts - the northern flank of Mt Lliamuiga; Montserrat - Soufriere Hills Volcano morphology following eruption, with collapse features and lahar deposits; Guadeloupe - the La Soufriere de Guadeloupe lava dome emplaced in 1530 CE (Boudon et al., 2008) and surrounding scoria cones (right of the image); Dominica - view of the lava domes within the Plat Plays Complex; Martinique - the edifice of Mont Pelee; St Lucia - the Pitons which make up the Soufriere Volcanic Centre; St Vincent Soufriere St Vincent prior to the recent eruption, visible is the crater structure in which the 2020 dome grew. Images from: Guadeloupe and Dominica (Metcalfe, 2020); St Kitts, St Lucia and St Vincent (UWI-SRC, 2015 – 2022); Martinique (Michaud-Dubuy, 2017), Montserrat (Fournier, 2005; Hickson et al. 2013).

Figure 2 Schematic summary diagram of magma storage across the arc adapted from Melekohva et al. (2019). Storage models from along the arc are superimposed over the crustal structure (see key). Laterally and vertically extensive mush systems are now proposed for many systems across the arc, which can be divided broadly into three levels: (1) >18 km; (2) 10 - 18 km; (3) <10 km. The location of

the mush systems, generally fit with the location of crustal layers (e.g., Guadeloupe, Martinique, St Vincent). The majority of research has focused on the shallow and middle systems. Many systems are hypothesised to have an active region of mush which has supplied recent eruptions in the shallow area of the system (<10 km). The shallow system is remobilised by less evolved magmas from >10 km. This highlights the need to refine storage models, particularly at depths greater than 10 km. Magmas may be produced from parental magmas fractionating at >18 km, as hypothesised for St Kitts, Guadeloupe and St Lucia. (Bissante, 1999; Melekhova et al., 2015; Melekovha et al., 2017; Paulatto et al., 2012; Christopher et al., 2015; Edmonds et al., 2016; Pichavant et al., 2018; Metcalfe et al., 2022; Balcone-Boissard et al., 2018; d'Augustin et al., 2020; Martel et al., 1998; Fedele et al., 2021; Camejo-Harry et al., 2019; Boudon and. Balcone-Boissard, 2021).

161667 17 181668

²¹₂₂1670

²³₂₄1671

²⁵₂₆1672

271673

³⁰₃₁1675

³²₃₃1676

³⁴1677

³⁹401680

⁴¹1681

35 36**1678**

³⁷₃₈1679

42

48 49**1685**

⁵⁰₅₁1686

55 56**1689**

 $\begin{smallmatrix} 57\\58 \\ 1690 \end{smallmatrix}$

 $\begin{smallmatrix}28\\29\\1674\end{smallmatrix}$

1658

¹₂1659

³₄1660

51661

71662

91663

¹⁰₁₁1664

¹²1665

13 141666

15

19 20**1669** Figure 3 Plot of CaO/Al₂O₃ vs FeO_(total)/MgO using whole rock data compilation from across the arc. As well as data from the northern (circle symbols), central (square symbols) and southern (diamond symbol) arcs, we present two MELTS models of fractional crystallisation (see discussion). This shows that the whole rock data is related through factional crystallisation, with the variability observed related to mixing. (Saba (Defant et al., 2001; Roobol and Smith, 2004); Statia (Roobol and Smith, 2004); St Kitts (Baker, 1968, 1980, 1984; Toothill et al., 2007; Higgins et al., 2021); Montserrat (Murphy et al., 2000; Zellmer et al., 2003; Christopher et al., 2015; Plail et al., 2018); Guadeloupe (including La Soufrière and Mont Caraïbes, Toubol et al., 2007; Boudon et al., 2008; Samper et al., 2009; Ricci et al., 2017; Pichavant et al., 2018; Metcalfe et al., 2021, 2022); Dominica (Lindsay et al., 2005; Howe et al., 2015; Boudon et al., 2017; Balcone-Boissard et al., 2018; d'Augustin et al., 2020); Martinique (Gourgand et al., 1989; Pichavant et al., 2002); St Lucia (Wright et al., 1984; Vidal et al., 1991; Lindsay et al., 2013; Bezard et al., 2015); St Vincent (Graham and Thirwall, 1981; Heath et al., 1988; Fedele et al., 2021; Cole et al., 2019; Joseph et al., 2022); Kick 'em Jenny (Devine and Sigurdsson, 1996; Camejo-Harry et al., 2019); Grenada (Arculus et al., 1976; Arculus, 1978; Cawthorn et al., 1973; Thirwall and Grahm, 1984; Thirwall et al., 1994, 1996; Woodland et al., 2002; Rojas-Agramonte et al., 2017).

 $^{431682}_{44}_{451683}$

471684

⁵²₅₃1687

⁵⁴1688

60¹⁶⁹1691

Figure 4 Melt inclusion data from across the Lesser Antilles (A) SiO₂; (B) Na₂O + K₂O; (C) Cl; (D) H₂O; € CO₂ vs volcano latitude. The most SiO₂ rich magmas are observed in the Central Arc, while the least evolved magmas are found in the Southern Arc. Though the most evolved magmas are in the Central Arc, the most alkali rich magmas are found on Montserrat in the Northern Arc. Volatile content varies greatly across the arc, particularly H₂O, however, magmas from the Central Arc notably more CO₂ rich than the Northern and Southern Arcs. For full melt inclusion dataset see supplementary dataset 1. (Saba (Roobol and Smith, 2004); Statia (Cooper et al., 2020); St Kitts (Toothill et al., 2007; Melekhova et al., 2017; Cooper et al., 2020); Redonda (Cooper et al., 2020); Montserrat (Devine et al., 1998; Humphreys et al., 2010; Mann et aal., 2013; Cooper et al., 2020); Guadeloupe (Poussineau, 2005;

1692 Boudon et al., 2008; Pichavant et al., 2018; Cooper et al., 2020; Metcalfe et al., 2022; Metcalfe, 2022); ¹₂1693 Dominica (Baalcone-Boissard et al., 2018; Cooper et al., 2020; d'Augustin et al., 2020; Ostorero et al., ³₄1694 2021); Martinique (Martel et al., 1998; Cooper et al., 2020); St Lucia (Cooper et al., 2020); St Vincent ⁵1695 (Devine and Sigurdsson, 1983; Heath et al., 1998; Bouvier et al., 2010b; Cooper et al., 2020); Petite 71696 Mustique (Cooper et al., 2020); Kick 'em Jenny (Camejo-Harry et al., 2019); Grenada (Bouvier et al., 91697 2010a; Cooper et al., 2020).

10 111698

 $^{14}_{15}1700$

 $^{16}_{17}1701$

181702

241705

12 $\frac{1}{3}1699$ Figure 5 Timeline showing the distribution of LAA 20th and 21st Century eruption styles. Grey bars indicate years an eruption was occurring in the Lesser Antilles. For each eruption we show the main eruptive styles which occurred and indicate the maximum VEI. Where the data is available, we show the average bulk rock SiO₂. Smaller and less explosive eruptions are more common (e.g., phreatic, vulcanian and dome) than larger explosive eruptions. Submarine eruptions are also common due to the high level of activity observed at Kick 'em Jenny.

21 ²²1704

25

19 201703

> Figure 6 Panels showing: The Lesser Antilles and the location of the Marathon and Mercurius fault zones, 20th century eruptions, crustal thickness, magma storage depth, magma temperature, MI SiO₂ content, MI H_2O content and MI $\delta^{11}B$ content variation. Crustal thickness is highest in the central arc, which coincides with the shallow storage magma zones, the most evolved magma compositions, the highest MI δ^{11} B content and the location of the Marathon and Mercurius fault zones.

391713

 $^{40}_{41}1714$

 $^{42}_{43}1715$

441716

⁴⁹₅₀1719

⁵¹1720

45 461717

47 $^{\frac{1}{4}}_{8}^{1}1718$

36 371712 Figure 7 XCO2 in the gas phase v pressure for (A) The Northern Arc; (B) The Central Arc; (C) The Southern Arc. From this we can see the process of decompression and CO₂ fluxing occurring across the arc, the direction of these processes are shown by the arrows. We highlight that in Dominica we see both process of CO₂ fluxing (increasing CO₂ with decreasing pressure) and decompression (decreasing CO₂ with decreasing CO₂). For full melt inclusion dataset see supplementary dataset 1. (Saba (Roobol and Smith, 2004); Statia (Cooper et al., 2020); St Kitts (Toothill et al., 2007; Melekhova et al., 2017; Cooper et al., 2020); Redonda (Cooper et al., 2020); Montserrat (Devine et al., 1998; Humphreys et al., 2010; Mann et aal., 2013; Cooper et al., 2020); Guadeloupe (Poussineau, 2005; Boudon et al., 2008; Pichavant et al., 2018; Cooper et al., 2020; Metcalfe et al., 2022; Metcalfe, 2022); Dominica (Baalcone-Boissard et al., 2018; Cooper et al., 2020; d'Augustin et al., 2020; Ostorero et al., 2021); Martinique (Martel et al., 1998; Cooper et al., 2020); St Lucia (Cooper et al., 2020); St Vincent (Devine and Sigurdsson, 1983; Heath et al., 1998; Bouvier et al., 2010b; Cooper et al., 2020); Petite Mustique (Cooper et al., 2020); Kick 'em Jenny (Camejo-Harry et al., 2019); Grenada (Bouvier et al., 2010a; Cooper et al., 2020).

56 571723 58

52 531721

54 551722

> Table 1 Sub-aerial eruptions in the LAA occurring in the 20th and 21st centuries (Lacroix, 1904; Jolivet, 1958; Aspinall et al., 1973; Shepard et al., 1979; Feuillard et al., 1983; Fournier et al., 2009; Wadge et

63

al., 2014; Komorowski et al., 2005, 2015, 2022; Pyle et al., 2018; Barclay et al., 2019; Joseph et al., 2022; Global Volcanism Program, 2023). 14 submarine eruptions have also occurred from Kick 'em Jenny (Lindsay et al., 2005a). *Current day summit temperatures Lindsay et al., 2005; Moretti et al., 2020a,b; Basan et al., 2022). **UWI-SRC 2020-22; Global Volcanism Program, 2020. ***some 'self-evacuation' occurred but no numbers are available (Pyle et al., 2018).

Figures and Tables

 $^{1}_{2}1726$

 $^{3}_{4}1727$

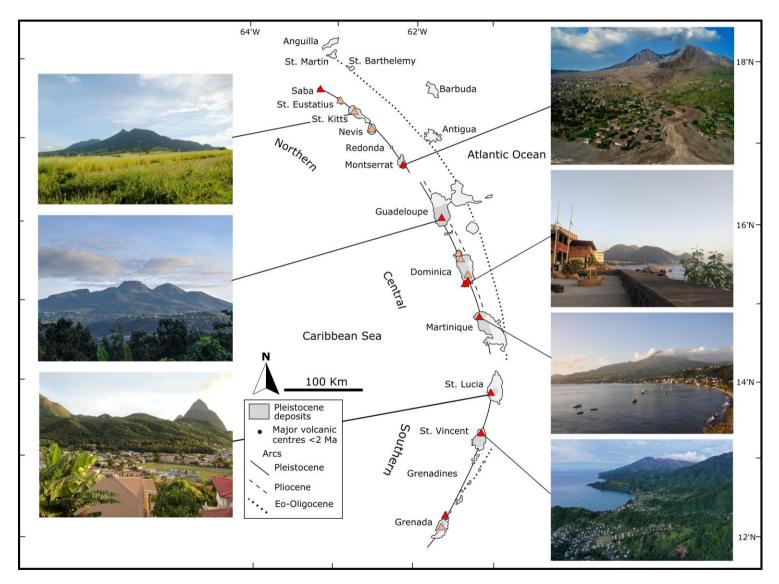
⁵1728

⁹1730

¹⁶1733

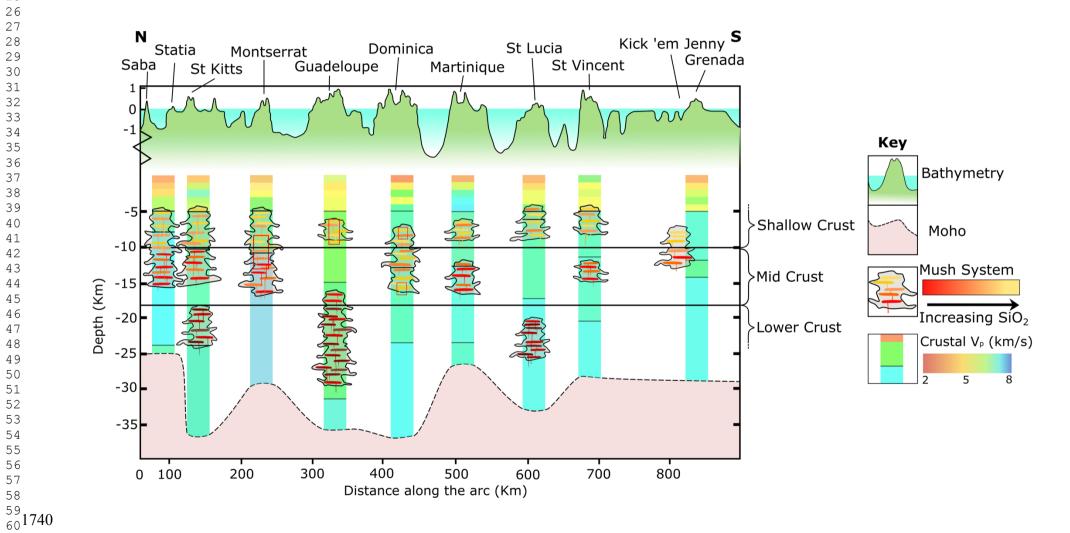
¹⁸₁₉1734

²¹₂₂1736 **FIGURE 1**

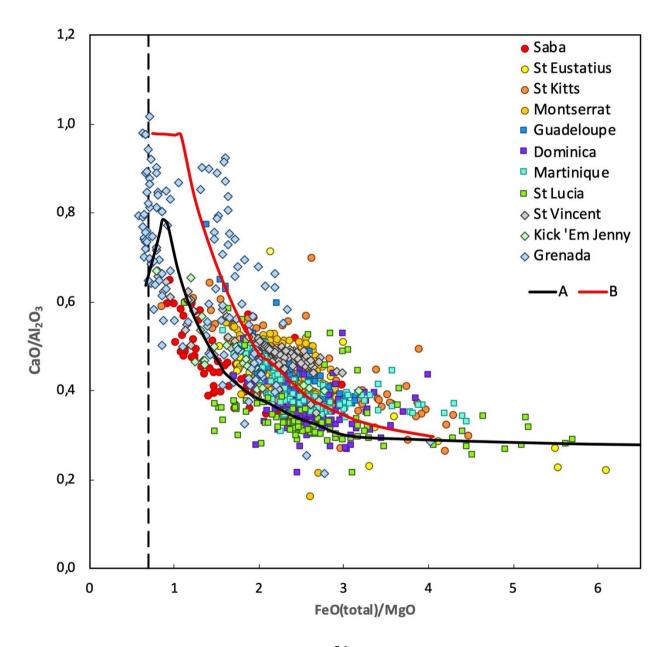


²¹₂₂1738 FIGURE 2

24**1739**









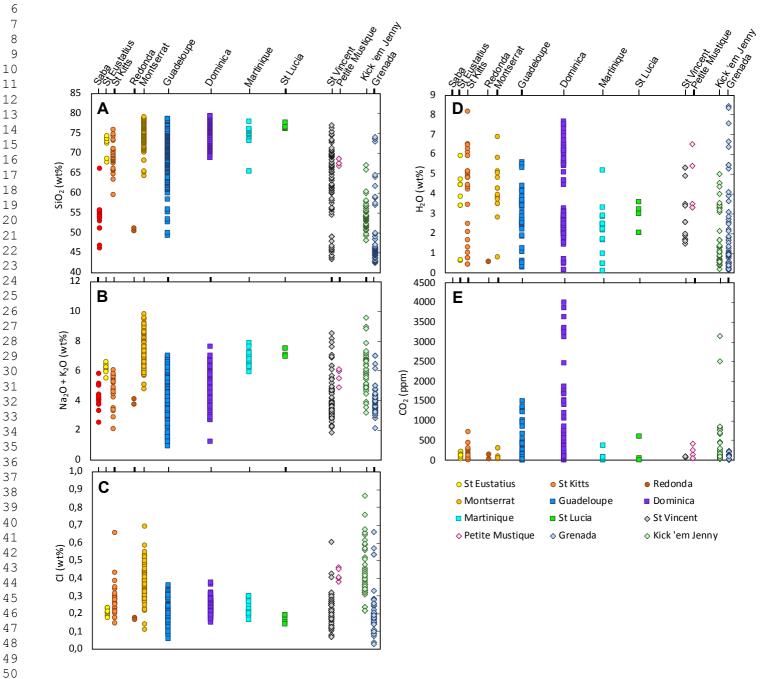


FIGURE 5

1746

²⁶1747

1749

1750

1751

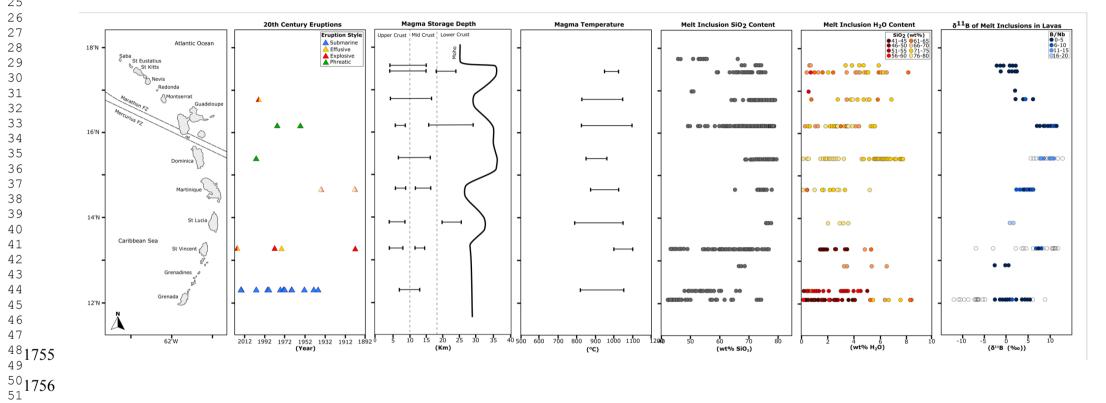
Eruption Type Montserrat Vulcanian $\langle \rangle$ Sub-Plinian Plinian Guadeloupe Effusive Phreatic Dominica Lateral Blast Submarine ├─ Eruption Length Martinique Eruption Phase Maximum VEI wt% SiO₂ 50 - 52 △ 52 - 54 St Vincent <u>56 - 58</u> ☆ 58 - 60 ▽ 60 - 62 • • • Kick 'em Jenny

FIGURE 6

⁵²₅₃1757

⁵⁷₅₈1759

⁵⁹601760



²¹₂₂1761 **FIGURE 7**

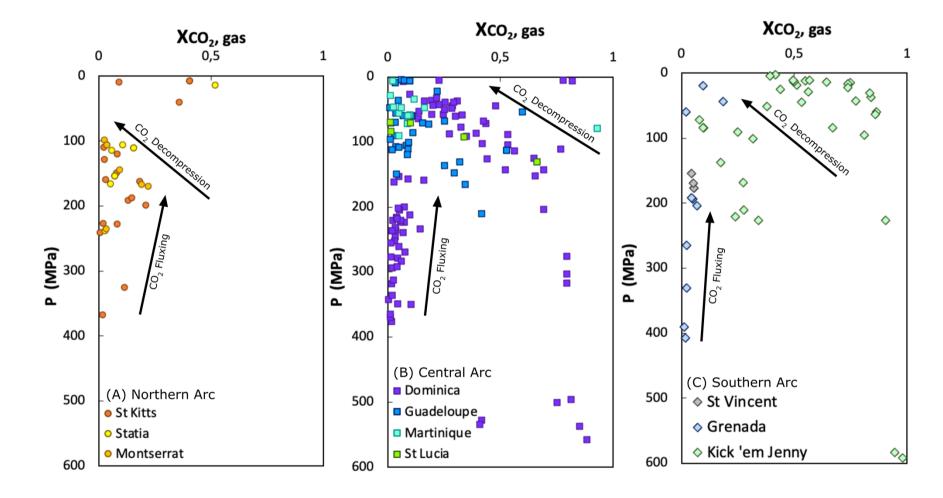


Table 1										
Island	Volcano	Summit Temperature (°C)*	Eruption start	Eruption end	Main Eruptive Style	Maximum VEI	Eruptive Phases	Unrest Period Reported Prior to Eruption	Number of Deaths	People Evacuated
St Vincent	Soufrière St Vincent	>95	2020	2021	Explosive	4	- Dome growth - Cyclic vulcanian explosions - Sub-Plinian activity	~2 months**	0	>16,000
Dominica	Morne Watt	91 - 99	1997	1997	Phreatic	1	- Unobserved phreatic explosion	N/A	0	0
Montserrat	Soufrière Hills	98 - 99	1995	Ongoing	Explosive	3 - 4	- Cyclic dome growth and collapse, - Cyclic vulcanian explosions - Sub-Plinian activity - Lateral blasts	3 years	19	>6,000
St Vincent	Soufrière St Vincent	-	1979	1979	Explosive	3	- Vulcanian explosions - Dome growth	~days	2	20,000
Guadeloupe	La Soufrière de Guadeloupe	~100	1976	1977	Phreatic	2	- 26 phreatic explosions	13 months	0	70,000
St Vincent	Soufrière St Vincent	80-100	1971	1972	Effusive	0	- Aseismic dome growth	N/A	0	0

Guadeloupe	La Soufrière de Guadeloupe	~100	1956	1956	Phreatic	1	- Phreatic explosion	~months	0	0
Martinique	Montagne Pelée	-	1929	1932	Explosive	3	-Phreatic eruptions - Pelean activity - Dome growth	~months	N/A	N/A
Martinique	Montagne Pelée	-	1902	1907	Explosive	4	- Vulcanian explosions - Sub-Plinian and Pelean activity - Dome growth and collapse	~13 years	~30,000	N/A
St Vincent	Soufrière St Vincent	-	1902	1903	Explosive	4	- Vulcanian explosions - Sub-Plinian activity	1 year	~1500	N/A***

1767 References

³¹₃₂1790

331791

³⁴₃₅1792

36¹⁷⁹³

³⁷1794

38 39 1795

401796

41 42 1797 42 1798

⁴⁴1799

45 46 1800

 $\frac{1}{47}1801$

- Allard, P., Aiuppa, A., Beauducel, F., Gaudin, D., Di Napoli, R., Calabrese, S., Parello, F., Crispi, O., Hamouya, G. & Tamburello, G. (2014). Steam and gas emission rate from La Soufriere volcano, Guadeloupe (Lesser Antilles): implications for the magmatic supply during degassing unrest. *Chemical Geology*, 384, 76-93.
- Allen, R.W., Berry, C., Henstock, T.J., Collier, J.S., Dondin, F.J.Y., Rietbrock, A., Latchman, J.L. and Robertson, R.E.A., 2018. 30 Years in the Life of an Active Submarine Volcano: A Time-Lapse Bathymetry Study of the Kick-'em-Jenny Volcano, Lesser Antilles. *Geochemistry, Geophysics, Geosystems*, 19(3), pp.715-731.
- $\begin{array}{ll} ^{12}1776 \\ ^{13}1777 \\ ^{14}1778 \end{array}$ Allen, R.W., Collier, J.S., Stewart, A.G., Henstock, T., Goes, S. and Rietbrock, A., 2019. The role of arc migration in the development of the Lesser Antilles: A new tectonic model for the Cenozoic evolution of the eastern Caribbean. *Geology*, 47(9), pp.891-895.
- $^{16}1779$ Alidibirov, M. and Dingwell, D.B., 1996. Magma fragmentation by rapid decompression. Nature, 380(6570), pp.146-148.
- Anderson, T. and Flett, J.S., 1903. IX. Report on the eruptions of the soufrière, St. Vincent, 1902, and on a visit to Montagne Pelèe, in Martinique.-Part I. *Philosophical Transactions of the Royal Society of London. Series A, Containing Papers of a Mathematical or Physical Character*, 200(321-330), pp.353-553.
- Annen, C., Pichavant, M., Bachmann, O. and Burgisser, A., 2008. Conditions for the growth of a long-lived shallow crustal magma chamber below Mount Pelee volcano (Martinique, Lesser Antilles Arc). *Journal of Geophysical Research: Solid Earth, 113*(B7).
- Annen, C., Blundy, J.D., Leuthold, J. and Sparks, R.S.J., 2015. Construction and evolution of igneous bodies: Towards an integrated perspective of crustal magmatism. *Lithos*, *230*, pp.206-221.
 - Aquater, 1982. Exploration of St. Lucia's Geothermal Resources, Annex A, Ministry of Finance and Planning.
 - Arculus, R.J., 1976. Geology and geochemistry of the alkali basalt—andesite association of Grenada, Lesser Antilles island arc. *Geological Society of America Bulletin*, 87(4), pp.612-624.
 - Arculus, R.J., 1978. Mineralogy and petrology of Grenada, Lesser Antilles island arc. Contributions to Mineralogy and Petrology, 65(4), pp.413-42
 - Arienzo, I., Moretti, R., Civetta, L., Orsi, G., & Papale, P. (2010). The feeding system of Agnano–Monte Spina eruption (Campi Flegrei, Italy): Dragging the past into present activity and future scenarios. Chemical Geology, 270(1-4), 135-147.
 - Arnaiz-Rodríguez, M.S., Schmitz, M., Audemard, F., 2016. La estructura cortical del arco de las Antillas Menores estimada a partir de la técnica de funciones recep- toras. Rev. Mex. Cienc. Geol. 33, 286–296.
- $\begin{array}{ll} ^{48}1802 \\ ^{49}1803 \end{array} \quad \text{Aspinall, W.P., Sparks, R.S.J. and Wadge, G., 2009, April. Risk assessment at the Soufrière Hills volcano,} \\ \quad \text{Montserrat. In } \textit{EGU General Assembly Conference Abstracts (p. 8091).} \end{array}$
- ⁵⁴1806 Audrey Michaud-Dubuy, Guillaume Carazzo (Université de Paris IPGP) euro volc catalogue
- Bachmann, O. and Bergantz, G.W., 2006. Gas percolation in upper-crustal silicic crystal mushes as a mechanism for upward heat advection and rejuvenation of near-solidus magma bodies. *Journal of Volcanology and Geothermal research*, 149(1-2), pp.85-102.

- Baker, P.E., 1984. Geochemical evolution of St Kitts and Montserrat, Lesser Antilles. *Journal of the Geological Society*, *141*(3), pp.401-411
- $^{2}_{3}1812$ Baker, P.E., 1969. The geological history of Mt Misery Volcano, St Kitts, West Indies. HM Stationery 41813 Office.
- $^{5}_{6}1814$ Baker, P.E., 1980. Geology and geochemistry of the Mansion pyroclast fall succession, St. Kitts. Bulletin Volcanologique, 43, pp.303-310.
- 8_91816 Balcone-Boissard, H., Boudon, G., Blundy, J.D., Martel, C., Brooker, R.A., Deloule, E., Solaro, C. and Matjuschkin, V., 2018. Deep pre-eruptive storage of silicic magmas feeding Plinian and dome-forming eruptions of central and northern Dominica (Lesser Antilles) inferred from volatile contents of melt inclusions. *Contributions to Mineralogy and Petrology*, 173(12), pp.1-24.
- Balmforth, N.J. and Rust, A.C., 2009. Weakly nonlinear viscoplastic convection. *Journal of Non-Newtonian Fluid Mechanics*, *158*(1-3), pp.36-45.
- Barclay J, Few R, Armijos MT, Phillips JC, Pyle DM, Hicks A, Brown SK and Robertson REA, 2019. Livelihoods, Wellbeing and the Risk to Life During Volcanic Eruptions. Front. Earth Sci. 7:205.doi: 10.3389/feart.2019.00205
- Barnoud, A., Coutant, O., Bouligand, C., Gunawan, H. and Deroussi, S., 2016. 3-D linear inversion of gravity data: method and application to Basse-Terre volcanic island, Guadeloupe, Lesser Antilles. *Geophysical Supplements to the Monthly Notices of the Royal Astronomical Society*, 205(1), pp.562-574.
- Barsanti, M., Papale, P., Barbato, D., Moretti, R., Boschi, E., Hauri, E., & Longo, A. (2009). Heterogeneous large total CO2 abundance in the shallow magmatic system of Kilauea volcano, Hawaii. Journal of Geophysical Research: Solid Earth, 114(B12).
- Beauducel, F., 2006. Surveillance opérationnelle des volcans français: développements récents à la Guadeloupe. Géosciences, (4), pp.64-69.
- $\begin{array}{ll} {\rm 331834} & {\rm Bernard, O. \ and \ de \ Maisonneuve, C.B., 2020. \ Controls \ on \ eruption \ style \ at \ Rabaul, \ Papua \ New \ Guinea-insights \ from \ microlites, \ porosity \ and \ permeability \ measurements. \ \textit{Journal of Volcanology and Geothermal Research, 406, p.107068.} \end{array}$
- 371837 Bergantz, G.W., Schleicher, J.M. and Burgisser, A., 2015. Open-system dynamics and mixing in magma mushes. *Nature Geoscience*, 8(10), pp.793-796.
- Bergantz, G.W., Schleicher, J.M. and Burgisser, A., 2017. On the kinematics and dynamics of crystal-rich systems. *Journal of Geophysical Research: Solid Earth*, 122(8), pp.6131-6159.
- 431841 Bezard, R., Davidson, J.P., Turner, S., Macpherson, C.G., Lindsay, J.M. and Boyce, A.J., 2014. Assimilation of sediments embedded in the oceanic arc crust: Myth or reality? Earth and Planetary Science Letters, 395, pp.51-60.

 $^{48}1845$

⁴⁹₅₀1846

- Bezard, R., Turner, S., Davidson, J.P., Macpherson, C.G. and Lindsay, J.M., 2015. Seeing through the effects of crustal assimilation to assess the source composition beneath the southern Lesser Antilles Arc. *Journal of petrology*, 56(4), pp.815-844.
- $\begin{array}{lll} 511847 & \text{Bezard, R., Turner, S., Davidson, J., Schmitt, A.K. and Lindsay, J., 2017. Origin and evolution of silicic} \\ 521848 & \text{magmas in oceanic arcs; an in situ study from St Lucia, Lesser Antilles. } \textit{Journal of Petrology, 58} (7), \\ 531849 & \text{pp.1279-1318.} \end{array}$
- Bie, L., Rietbrock, A., Hicks, S., Allen, R., Blundy, J., Clouard, V., Collier, J., Davidson, J., Garth, T., Goes, S. and Harmon, N., 2020. Along-arc heterogeneity in local seismicity across the Lesser Antilles subduction zone from a dense ocean-bottom seismometer network. *Seismological Research Letters*, *91*(1), pp.237-247.

- 1854 Bie, L., Hicks, S., Rietbrock, A., Goes, S., Collier, J., Rychert, C., Harmon, N., Maunder, B. and VoiLA 11855 Consortium, 2022. Imaging slab-transported fluids and their deep dehydration from seismic ²1856 velocity tomography in the Lesser Antilles subduction zone. Earth and Planetary Science ³₄1857 Letters, 586, p.117535.
- 51858 Bissainte-Lubino, M, 1995. Le complexe des Monts Caraïbes de Guadeloupe (Arc des Petites Antilles) ⁶₇1859 Etude pétrographique, minéralogique et géochimique. Ph.D. thesis, Paris.
- 81860 Blérald, A.P., 1986. Histoire économique de la Guadeloupe et de la Martinique: du XVIIe siècle à nos 91861 jours. Karthala Éditions. 10
- 111862 Blundy, J.D. and Annen, C.J., 2016. Crustal magmatic systems from the perspective of heat 121863 transfer. Elements, 12(2), pp.115-120. 13
- 141864 Blundy JD, Cashman KV, Rust AC, Jackson MD. 2019 Formation and dynamics of magma reservoirs. 151865 Phil. Trans. R. Soc. A 377: 20180019. http://dx.doi.org/10.1098/rsta.2018.0019
- 16 171866 Boichu, M., Villemant, B. and Boudon, G., 2011. Degassing at La Soufrière de Guadeloupe volcano 181867 (Lesser Antilles) since the last eruptive crisis in 1975-77: Result of a shallow magma 191868 intrusion?. Journal of volcanology and geothermal research, 203(3-4), pp.102-112.
- 20 211869 Boudon, G., Bourdier, J.-L., Gourgaud, A., Lajoie, J., 1990. Reply. The May 1902 eruptions of Mount 221870 Pelée: high-velocity directed blasts or column-collapse nu ees ardentes? J. Volcanol. Geotherm. 231871 Res. 43, 353-364. 24

261873

²⁷1874

441886

⁴⁵1887 ⁴⁶1888 ⁴⁷1888

 $\frac{1}{48}1889$

⁴⁹1890

51 51 1891

521892

⁵³₅₄1893

551894

561895

61 62 63

64 65

- Boudon, G., Le Friant, A., Villemant, B., Viodé, J.-P., 2005. Martinique. In: Lindsay, J.M., Robertson, R.E.A., Shepherd, J.B., Ali, S. (Eds.), Volcanic Atlas of the Lesser Antilles. Seismic Research Unit. The University of the West Indies, Trinidad and Tobago, WI, pp. 65–102.
- 291875 Boudon, G., Lajoie, J., 1989. The 1902 péléean deposits in the Fort Cemetery of St. Pierre, Martinique: 301876 A model for the accumulation of turbulent nu'ees ardentes. In: Boudon, G., Gourgaud, A. (Eds.), ³¹₃₂1877 Mount Pelée, J. Volcanol. Geotherm. Res, vol. 38. Elsevier, pp. 113–129.
- 331878 Boudon, G., Le Friant, A., Komorowski, J.-C., Deplus, C., Semet, M.P., 2007. Volcano flank instability in ³⁴1879 the Lesser Antilles Arc: diversity of scale, processes, and temporal recurrence. J. Geophys. Res. 35 36 1880 112, B08205. Boudon, G., Villemant, B., Le Friant, A., Paterne,
- 371881 Boudon, G. and Balcone-Boissard, H., 2021, Volcanological evolution of Montagne Pelée (Martinique): 381882 A textbook case of alternating Plinian and dome-forming eruptions Earth-Science Reviews 221, 39 1883 103754
- 411884 Boudon, G., Balcone-Boissard, H., Villemant, B. and Morgan, D.J., 2015. What factors control ⁴²₄₃1885 superficial lava dome explosivity? *Scientific reports*, *5*(1), pp.1-14.
 - Boudon, G., Komorowski, J.C., Villemant, B. and Semet, M.P., 2008. A new scenario for the last magmatic eruption of La Soufrière of Guadeloupe (Lesser Antilles) in 1530 AD Evidence from stratigraphy radiocarbon dating and magmatic evolution of erupted products. Journal of Volcanology and Geothermal Research, 178(3), pp.474-490.
 - Boudon, G., Balcone-Boissard, H., Solaro, C. and Martel, C., 2017. Revised chronostratigraphy of recurrent ignimbritic eruptions in Dominica (Lesser Antilles arc): Implications on the behavior of the magma plumbing system. Journal of Volcanology and Geothermal Research, 343, pp.135-154.
 - Bourdier, J.-L., Boudon, G., Gourgaud, A., 1989. Stratigraphy of the 1902 and 1929 nuée ardente deposits, Montagne Pelée, Martinique. In: Boudon, G., Gourgaud, A. (Eds.), Mount Pelée, J. Volcanol. Geotherm. Res, vol. 38, pp. 77-96.
- ⁵⁷₅₈1896 Bourdier, J.L., Gourgaud, A. and Vincent, P.M., 1985. Magma mixing in a main stage of formation of 591897Montagne Pelée: the Saint Vincent-type scoria flow sequence (Martinique, FWI). Journal of 601898 volcanology and geothermal research, 25(3-4), pp.309-332.

- Bouvier, A., Vervoort, J.D., Patchett, P.J., 2008. The Lu–Hf and Sm–Nd isotopic composition of CHUR: constraints from unequilibrated chondrites and implications
- Bouvier, A.S., Métrich, N. and Deloule, E., 2010. Light elements, volatiles, and stable isotopes in basaltic melt inclusions from Grenada, Lesser Antilles: Inferences for magma genesis. *Geochemistry, Geophysics, Geosystems*, 11(9).

 $\begin{smallmatrix}13\\14\\1909\end{smallmatrix}$

 $\begin{smallmatrix}20\\21\mathbf{1914}\end{smallmatrix}$

24 25**1917**

²⁷ 28**1919**

³⁰₃₁1921

221915

231916

261918

291920

321922

³³₃₄1923

351924

361925

371926

391927

401928

411929

⁴²1930

441931

451932

461933

471934

⁴⁸1935

49 50 1936

511937

521938

531939

⁵⁴1940

⁵⁵1941

5°1942

581943

64 65

121908

- 71904 Bouvier, A.S., Deloule, E. and Métrich, N., 2010. Fluid inputs to magma sources of St. Vincent and 81905 Grenada (Lesser Antilles): new insights from trace elements in olivine-hosted melt inclusions. *Journal of petrology*, 51(8), pp.1597-1615.
 - Bouysse, P., Westercamp, D. and Andreieff, P., 1990. 4. THE LESSER ANTILLES ISLAND ARC1. In *Proceedings of the Ocean Drilling Program: Scientific results* (Vol. 110, p. 29). The Program.
 - Boynton, C. H., Westbrook, G. K., Bott, M. H. P. & Long, R. E. (1979). A seismic refraction investigation of crustal structure beneath the Lesser Antilles island arc. *Geophys. J. R. Astron. Soc.* **58**, 371–393.
- Braszus, B., Goes, S., Allen, R., Rietbrock, A., Collier, J., Harmon, N., Henstock, T., Hicks, S., Rychert, C.A., Maunder, B. and Van Hunen, J., 2021. Subduction history of the Caribbean from uppermantle seismic imaging and plate reconstruction. *Nature communications*, *12*(1), p.4211.
 - Briden, J.C., Rex, D.C., Faller, A.M. and Tomblin, J.F., 1979. K-Ar geochronology and palaeomagnetism of volcanic rocks in the Lesser Antilles island arc. *Philosophical Transactions of the Royal Society of London. Series A, Mathematical and Physical Sciences*, 291(1383), pp.485-528.
 - Brombach, T., Marini, L., & Hunziker, J. C. (2000). Geochemistry of the thermal springs and fumaroles of Basse-Terre Island, Guadeloupe, Lesser Antilles. *Bulletin of Volcanology*, *61*(7), 477-490.
 - Brousse, R., 1977. Sur La Presence De Verres Non Alteres Dans Les Projections De La Soufriere (Guadeloupe), Durant La Crise De 1976.
 - Brown, G.M., Holland, J.G., Sigurdsson, H., Tomblin, J.F. and Arculus, R.J., 1977. Geochemistry of the Lesser Antilles volcanic island arc. *Geochimica et Cosmochimica Acta*, 41(6), pp.785-801.
 - Brown SK et al (2015b) Global distribution of volcanism: regional and country profiles. In: Report IV of the GVM/IAVCEI contribution to the UN-ISDR global assessment of risks 2015 (GAR 15), A report by the Global Volcano Model and the International Association of Volcanology and Chemistry of the Earth's Interior, p 797.
 - Brown, S.K., Sparks, R.S.J., Mee, K., Vye-Brown, C., Ilyinskaya, E., Jenkins, S.F., Loughlin, S.C., Andreastuti, S., Alvarado, G.I., Atici, G., Auker, M.R., Barsotti, S., Bear-Crozier, A., Berrocoso, M., Branca, S., Camejo, M., Chigna, G., Clouard, V., Cottrell, E., Crummy, J., Dessert, C., Escobar, C.D., Escobar-Wolf, R., Ewert, J., Faria, B., Gahalaut, V.K., Garcia, A., Gordeev, E., Gutierrez, E., Harada, S., Iriate, R., Itikarai, I., Jimenez, N., Jolly, G., Karume, K., Kauahikaua, J., Kelman, M., Kheirkhah, M., Khubaeva, O., Kianji, G., Komorowski, J-C., Kristianto, N, Kyle, P., NA, Lara, L.E.NÇ, Lin, C-H.NN, Lowenstern, J., Macedo, O., Mandeville, C., Marrero, J.M., Meliksetian, K., Mewa, G., Miller, V., Mothes, P., Mruma, A., Munoz, A., Nadim, F., Nancarrow, S., Ortiz, R., Ottemoller, L., Papale, P., Park, K., Petterson, M., Power, J., Ray, J.S., Robertson, R., Saballos, J.A., Scourse, E., Siebert, L., Sisson, T., Smebye, H.C., Stewart, R., Takarada, S., Taylor, P., Turkecan, A., Varley, N., Venzke, E., Villeneuve, V., Viramonte, J., Vougioukalakis, G.E., Yun, S-H., Zahran, H. (2015), Global distribution of volcanism: Regional and country profiles. Report IV of the GVM/IAVCEI contribution to the UN-ISDR Global Assessment of Risks 2015 (GAR 15), A report by the Global Volcano Model & the International Association of Volcanology and Chemistry of the Earth's Interior, 1-797 p. http://www.preventionweb.net/english/hyogo/gar/2015/en/bgdocs/risksection/GVMd.%20Global%20Volcanic%20Hazards%20and%20Risk%20Country%20volcanic%2 Ohazard%20and%20risk%20profiles.pdf

- Brown, S.K., Jenkins, S.F., Sparks, R.S.J., Odbert, H., Auker, M.R., 2017. Volcanic fatalities database: analysis of volcanic threat with distance and victim classification. *Jour. Applied Volcanology*, 6:15, DOI 10.1186/s13617-017-0067-4
- Burgisser, A. and Bergantz, G.W., 2011. A rapid mechanism to remobilize and homogenize highly crystalline magma bodies. *Nature*, *471*(7337), pp.212-215.
- Burnham, C.W., 1975. Water and magmas; a mixing model. *Geochimica et Cosmochimica Acta*, 39(8), pp.1077-1084.
- Burov, E., Jaupart, C. and Guillou-Frottier, L., 2003. Ascent and emplacement of buoyant magma bodies in brittle-ductile upper crust. *Journal of Geophysical Research: Solid Earth*, 108(B4).
- 121953 Cadelis, G., Tourres, R., Molinie, J., Petit, R.H. (2013) Exacerbations d'asthme en Guadeloupe et éruption volcanique à Montserrat (70 km de la Guadeloupe) Revue des Maladies Respiratoires 30, 203-214
- Calder, E.S., Luckett, R., Sparks, R.S.J. and Voight, B., 2002. Mechanisms of lava dome instability and generation of rockfalls and pyroclastic flows at Soufriere Hills Volcano, Montserrat. *Geological Society, London, Memoirs, 21*(1), pp.173-190.
- 24 25 1962 Cannatelli, C., Doherty, A.L., Esposito, R., Lima, A. and De Vivo, B., 2016. Understanding a volcano 26 1963 through a droplet: A melt inclusion approach. *Journal of Geochemical Exploration*, 171, pp.4-19.
 - Carrara, A., Burgisser, A. and Bergantz, G.W., 2019. Lubrication effects on magmatic mush dynamics. *Journal of Volcanology and Geothermal Research*, 380, pp.19-30.

²⁷₂₈1964

291965

37 38 1971 39 1972

401973

⁴¹₄₂1974 ₄₃1975

441976

- $^{30}_{31}1966$ Carazzo, G., Tait, S. and Kaminski, E., 2019. Marginally stable recent Plinian eruptions of Mt. Pelée volcano (Lesser Antilles): the P2 AD 280 eruption. *Bulletin of Volcanology*, 81(1), p.3.
- Carazzo, G., Tait, S., Kaminski, E. and Gardner, J.E., 2012. The recent Plinian explosive activity of Mt.
 Pelée volcano (Lesser Antilles): the P1 AD 1300 eruption. *Bulletin of volcanology*, *74*(9), pp.2187-2203.
 - Carazzo, G., Tait, S., Michaud-Dubuy, A., Fries, A. and Kaminski, E., 2020. Transition from stable column to partial collapse during the 79 cal CE P3 Plinian eruption of Mt. Pelée volcano (Lesser Antilles). *Journal of Volcanology and Geothermal Research*, 392, p.106764.
 - Carey, S.N. and Sigurdsson, H., 1978. Deep-sea evidence for distribution of tephra from the mixed magma eruption of the Soufriere on St. Vincent, 1902: Ash turbidites and air fall. *Geology*, 6(5), pp.271-274.
- Carey, S.N. and Sigurdsson, H., 1980. The Roseau ash: Deep-sea tephra deposits from a major eruption on Dominica, Lesser Antilles arc. *Journal of Volcanology and Geothermal Research*, 7(1-2), pp.67-86.
- $^{49}_{50}1980$ Caricchi, L., Sheldrake, T.E. and Blundy, J., 2018. Modulation of magmatic processes by CO2 flushing. *Earth and Planetary Science Letters*, 491, pp.160-171.
- Caricchi, L., Burlini, L., Ulmer, P., Gerya, T., Vassalli, M. and Papale, P., 2007. Non-Newtonian rheology of crystal-bearing magmas and implications for magma ascent dynamics. *Earth and Planetary Science Letters*, *264*(3-4), pp.402-419
- Carn, S.A., Watts, R.B., Thompson, G. and Norton, G.E., 2004. Anatomy of a lava dome collapse: the 20 March 2000 event at Soufrière Hills Volcano, Montserrat. *Journal of Volcanology and Geothermal Research*, 131(3-4), pp.241-264.

- 1988 Carpentier M, Chauvel C, Mattielli N. 2008 Pb— Nd isotopic constraints on sedimentary input into the Lesser Antilles arc system. Earth Planet. Sci. Lett. 272, 199 211. (doi:10.1016/j.epsl. 2008.04.036)
- 41991 Carr, B.B., Clarke, A.B. and Vitturi, M.D.M., 2020. Volcanic conduit controls on effusive-explosive transitions and the 2010 eruption of Merapi Volcano (Indonesia). *Journal of Volcanology and Geothermal Research*, 392, p.106767.
- Cashman, K. and Blundy, J., 2013. Petrological cannibalism: the chemical and textural consequences of incremental magma body growth. *Contributions to Mineralogy and Petrology, 166*(3), pp.703-111996 729.
- $^{12}1997$ Cashman, K.V. and Sparks, R.S.J., 2013. How volcanoes work: A 25 year perspective. $\it GSA$ $^{13}1998$ $\it bulletin, 125$ (5-6), pp.664-690.
- Cashman, K.V., Sparks, R.S.J. and Blundy, J.D., 2017. Vertically extensive and unstable magmatic systems: a unified view of igneous processes. *Science*, 355(6331).
- 182001 Cassidy, M., Manga, M., Cashman, K. and Bachmann, O., 2018. Controls on explosive-effusive volcanic eruption styles. *Nature communications*, 9(1), pp.1-16.
- 23
 242005
 Chardot, L., Voight, B., Foroozan, R., Sacks, S., Linde, A., Stewart, R., Hidayat, D., Clarke, A., Elsworth,
 D., Fournier, N. and Komorowski, J.C., 2010. Explosion dynamics from strainmeter and
 microbarometer observations, Soufrière Hills Volcano, Montserrat: 2008–2009. *Geophysical Research Letters*, 37(19).
- 292009 Chenet, M., Grancher, D. and Redon, M., 2014. Main issues of an evacuation in case of volcanic crisis: social stakes in Guadeloupe (Lesser Antilles Arc). *Natural hazards*, *73*, pp.2127-2147.
- 31 322011 Chrétien, S. and Brousse, R., 1988. *La Montagne Pelée se réveille: comment se prépare une éruption* 332012 *cataclysmique*. Editions Boubée.
- 34 352013 Chrétien, S., 1983. *Identification et analyse des phénomènes précédant l'éruption du 8 mai 1902 de la* 362014 *Montagne Pelée (Martinique) d'après les documents d'époque* (Doctoral dissertation).
- Christeson, G.L., Mann, P., Escalona, A. and Aitken, T.J., 2008. Crustal structure of the Caribbean–northeastern South America arc-continent collision zone. *Journal of Geophysical Research: Solid Earth, 113*(B8).
- Christopher, T.E., Blundy, J., Cashman, K., Cole, P., Edmonds, M., Smith, P.J., Sparks, R.S.J. and Stinton, A., 2015. Crustal-scale degassing due to magma system destabilization and magma-gas decoupling at Soufrière Hills Volcano, Montserrat. *Geochemistry, Geophysics, Geosystems*, 16(9), pp.2797-2811.
- 472022 Cole, P.D., Calder, E.S., Druitt, T.H., Hoblitt, R., Robertson, R., Sparks, R.S.J. and Young, S.R., 1998. Pyroclastic flows generated by gravitational instability of the 1996–97 lava dome of Soufriere Hills Volcano, Montserrat. Geophysical Research Letters, 25(18), pp.3425-3428.
- 512025 Cole, P.D., Robertson, R.E.A., Fedele, L. and Scarpati, C., 2019. Explosive activity of the last 1000 years at La Soufrière, St Vincent, Lesser Antilles. *Journal of Volcanology and Geothermal Research*, 371, pp.86-100.
- Cole, P.D., Smith, P.J., Stinton, A.J., Odbert, H.M., Bernstein, M.L., Komorowski, J.C. and Stewart, R., 2014. Vulcanian explosions at Soufrière Hills Volcano, Montserrat between 2008 and 2010. *Geological Society, London, Memoirs*, 39(1), pp.93-111.

- 2031 Cole, P.D., Robertson, R.E.A., Fedele, L. and Scarpati, C., 2019. Explosive activity of the last 1000 years at La Soufrière, St Vincent, Lesser Antilles. *Journal of Volcanology and Geothermal Research*, 371, pp.86-100.
- 42034 Connolly, J.A. and Podladchikov, Y.Y., 2015. An analytical solution for solitary porosity waves: dynamic permeability and fluidization of nonlinear viscous and viscoplastic rock. *Geofluids*, 15(1-2), pp.269-292.
- 82037 Cooper, K.M. and Kent, A.J., 2014. Rapid remobilization of magmatic crystals kept in cold storage. *Nature*, 506(7489), pp.480-483.
- 112039 Cooper, K.M., Sims, K.W., Eiler, J.M. and Banerjee, N., 2016. Timescales of storage and recycling of crystal mush at Krafla Volcano, Iceland. *Contributions to Mineralogy and Petrology*, 171(6), p.54. 13
- Cooper K, 2019. Time scales and temperatures of crystal storage in magma reservoirs: implications for magma reservoir dynamics. *Philosophical Transactions of the Royal Society A: Mathematical, Physical and Engineering Sciences,* 377(2139), p.20180009.
- 192045 Cooper, G.F., Macpherson, C.G., Blundy, J.D., Maunder, B., Allen, R.W., Goes, S., Collier, J.S., Bie, L., Harmon, N., Hicks, S.P. and Iveson, A.A., 2020. Variable water input controls evolution of the Lesser Antilles volcanic arc. *Nature*, *582*(7813), pp.525-529.
- 222047 Cooper, K.M., 2017. What does a magma reservoir look like? The "Crystal's-Eye" view. *Elements*, 13(1), pp.23-28.

292052

302053

³¹₃₂2054

332055

 $\substack{34\\35} 2056$

362057

372058

382059

³⁹2060

432062

442063

 $\begin{smallmatrix}45\\46\end{smallmatrix}2064$

472065

 $^{48}2066$

49 50 2067

512068

522069

⁵³₅₄2070

552071

56**2072**

616263

64 65

 $\substack{\frac{41}{42}2061}$

- $\begin{array}{ll} {\it 252049} & {\it Cooper, G.F., Davidson, J.P. and Blundy, J.D., 2016. Plutonic xenoliths from Martinique, Lesser Antilles:} \\ {\it 262050} & {\it evidence for open system processes and reactive melt flow in island arc crust. } \\ {\it Contributions to } \\ {\it Mineralogy and Petrology, 171, pp.1-21.} \\ \end{array}$
 - Cordell, D., Unsworth, M.J. and Díaz, D., 2018. Imaging the Laguna del Maule Volcanic Field, central Chile using magnetotellurics: Evidence for crustal melt regions laterally-offset from surface vents and lava flows. *Earth and Planetary Science Letters*, 488, pp.168-180.
 - Costa, F., Lara, L., Kyriazis, S.F., Vazquez, J. and Cembrano, J., 2009, April. Time scales and petrogenesis of silicic magmas. In *EGU General Assembly Conference Abstracts* (p. 4124).
 - Darnet, M., Wawrzyniak, P., Tarits, P., Hauto, S. (2020)Mapping the geometry of volcanic systems with magnetotelluric soundings: Results from a land and marine magnetotelluric survey performed during the 2018–2019 Mayotte seismovolcanic crisis <u>Journal of Volcanology and Geothermal Research</u> 406(6):107046 DOI:10.1016/j.jvolgeores.2020.107046
 - d'Augustin, T., Balcone-Boissard, H., Boudon, G., Martel, C., Deloule, E. and Bürckel, P., 2020. Evidence for an active, transcrustal magma system in the last 60 ka and eruptive degassing budget (H2O, CO2, S, F, Cl, Br): The case of Dominica. *Geochemistry, Geophysics, Geosystems*, 21(9), p.e2020GC009050.
 - Le Guen de Kerneizon, M., Bellon, H., Carron, J.P. and Maury, R.C., 1983. L'Ile de Sainte-Lucie (Petites Antilles); distinction des principales séries magmatiques à partir des données pétrochimiques et géochronologiques. *Bulletin de la Société Géologique de France*, 7(6), pp.845-853.
 - Deegan, F.M., Troll, V.R., Freda, C., Misiti, V., Chadwick, J.P., McLeod, C.L. and Davidson, J.P., 2010. Magma–carbonate interaction processes and associated CO2 release at Merapi Volcano, Indonesia: insights from experimental petrology. *Journal of Petrology*, *51*(5), pp.1027-1051.
 - Defant, M.J. and Kepezhinskas, P., 2001. Evidence suggests slab melting in arc magmas. *Eos, Transactions American Geophysical Union*, 82(6), pp.65-69.
- Defant, M.J. and Drummond, M.S., 1990. Derivation of some modern arc magmas by melting of young subducted lithosphere. nature, 347(6294), pp.662-665.

- 2075 DeMets, C., Jansma, P.E., Mattioli, G.S., Dixon, T.H., Farina, F., Bilham, R., Calais, E. and Mann, P., 2000.

 12076 GPS geodetic constraints on Caribbean-North America plate motion. *Geophysical Research Letters*, *27*(3), pp.437-440.
- 42078 Deng, J. and Sykes, L.R., 1995. Determination of Euler pole for contemporary relative motion of 52079 Caribbean and North American plates using slip vectors of interplate 62080 earthquakes. *Tectonics*, *14*(1), pp.39-53.
- pevine, J.D. and Sigurdsson, H., 1983. The liquid composition and crystallization history of the 1979 Soufriere magma, St. Vincent, WI. *Journal of Volcanology and Geothermal Research*, 16(1-2), pp.1-31.
- $\begin{array}{lll} 122084 & \text{Devine, J.D., Murphy, M.D., Rutherford, M.J., Barclay, J., Sparks, R.S.J., Carroll, M.R., Young, S.R. and} \\ 132085 & \text{Gardner, J.E., 1998. Petrologic evidence for pre-eruptive pressure-temperature conditions, and} \\ 142086 & \text{recent reheating, of andesitic magma erupting at the Soufriere Hills Volcano, Montserrat,} \\ WI. \textit{Geophysical Research Letters, 25(19), pp.3669-3672.} \end{array}$
- Devine, J.D. and Sigurdsson, H., 1995. Petrology and eruption styles of Kick'em-Jenny submarine volcano, Lesser Antilles island arc. *Journal of Volcanology and Geothermal Research*, 69(1-2), pp.35-58.

 $^{21}_{22}2091$ $^{23}2092$

242093

²⁵₂₆2094

 $^{-3}_{27}2095$

282096

37 38**2103**

64 65

- Devine, J.D., Rutherford, M.J., Norton, G.E. and Young, S.R., 2003. Magma storage region processes inferred from geochemistry of Fe–Ti oxides in andesitic magma, Soufriere Hills Volcano, Montserrat, WI. *Journal of Petrology*, 44(8), pp.1375-1400.
- Di Genova, D., Kolzenburg, S., Wiesmaier, S., Dallanave, E., Neuville, D.R., Hess, K.U. and Dingwell, D.B., 2017. A compositional tipping point governing the mobilization and eruption style of rhyolitic magma. *Nature*, *552*(7684), pp.235-238.
- 29 302097 DIGIS Team, 2022, "2022-12-PVFZCE_LESSER_ANTILLES.csv", *GEOROC Compilation; Convergent* 312098 *Margins*, GRO.data, V5. https://doi.org/10.25625/PVFZVE/IYSIHZ
- Dixon, T.H., Farina, F., DeMets, C., Jansma, P., Mann, P. and Calais, E., 1998. Relative motion between the Caribbean and North American plates and related boundary zone deformation from a decade of GPS observations. *Journal of Geophysical Research: Solid Earth*, 103(B7), pp.15157-15182.
 - Dorel, J. and Feuillard, M., 1980. Note sur la crise sismo-volcanique à la Soufriére de la Guadeloupe 1975–1977. *Bulletin Volcanologique*, 43(2), pp.419-430.
- $^{40}_{41}2105$ Druitt, T.H and Kokelaar, B.P., (2002). The eruption of Soufrière Hills Volcano, Montserrat, from 1995-422106 1999. *Geological Society Memoir*, 21 pp 645.
- Druitt, T.H., Young, S.R., Baptie, B., Bonadonna, C., Calder, E.S., Clarke, A.B., Cole, P.D., Harford, C.L., Herd, R.A., Luckett, R. and Ryan, G., 2002. Episodes of cyclic Vulcanian explosive activity with fountain collapse at Soufrière Hills Volcano, Montserrat. Memoirs-Geological Society of London, 21, pp.281-306.
- Dufek, J. and Bachmann, O., 2010. Quantum magmatism: Magmatic compositional gaps generated by melt-crystal dynamics. *Geology*, *38*(8), pp.687-690.
- Edmonds, M., Herd, R.A. and Strutt, M.H., 2006. Tephra deposits associated with a large lava dome collapse, Soufrière Hills Volcano, Montserrat, 12–15 July 2003. *Journal of Volcanology and Geothermal Research*, 153(3-4), pp.313-330.
- Edmonds, M., Aiuppa, A., Humphreys, M., Moretti, R., Giudice, G., Martin, R. S., Herd, R., & Christopher, T. (2010). Excess volatiles supplied by mingling of mafic magma at an andesite arc volcano. Geochemistry, Geophysics, Geosystems, 11(4).

- 2119 Edmonds, M., Kohn, S.C., Hauri, E.H., Humphreys, M.C. and Cassidy, M., 2016. Extensive, water-rich 12120 magma reservoir beneath southern Montserrat. Lithos, 252, pp.216-233.
- $^{2}_{3}$ 2121 Esposti Ongaro, T., Komorowski, J-C., Legendre, Y., Neri, A. (2020) Modelling pyroclastic density 42122 currents from a subplinian eruption at La Soufrière de Guadeloupe (West Indies), Bulletin of 52123 Volcanology, 82:76, https://doi.org/10.1007/s00445-020-01411-6
- 72124 Ezenwaka, K., Marcaillou, B., Laigle, M., Klingelhoefer, F., Lebrun, J.F., Paulatto, M., Biari, Y., 82125 Rolandone, F., Lucazeau, F., Heuret, A. and Pichot, T., 2022. Thermally-constrained fluid 92126 circulation and seismicity in the Lesser Antilles subduction zone. Earth and Planetary Science 10 11 2127 Letters, 597, p.117823.
- 122128 Farrell, J., Smith, R.B., Husen, S. and Diehl, T., 2014. Tomography from 26 years of seismicity revealing 132129 142130 that the spatial extent of the Yellowstone crustal magma reservoir extends well beyond the Yellowstone caldera. *Geophysical Research Letters*, 41(9), pp.3068-3073.
- ¹⁶2131 Faugères JC, Gonthier E, Griboulard R, Masse L. 1993 Quaternary sandy deposits and canyons on the 172132 182133 Venezuelan margin and south Barbados accretionary prism. Mar. Geol. 110, 115 - 142. (doi:10.1016/0025-3227(93)90109-9)
- $^{20}2134$ Fedele, L., Cole, P.D., Scarpati, C. and Robertson, R.E., 2021. Petrological insights on the last 1000 years ²¹₂₂2135 of explosive activity at La Soufrière volcano, St. Vincent (Lesser Antilles). Lithos, 392, p.106150.
- 232136 Feuillard, M., Allègre, C.J., Brandeis, G., Gaulon, R., Le Mouel, J.L., Mercier, J.C., Pozzi, J.P. and Semet, ²⁴2137 M.P., 1983. The 1975–1977 crisis of La Soufrière de Guadeloupe (FWI): a still-born magmatic ²⁵₂₆²¹³⁷ eruption. Journal of Volcanology and Geothermal Research, 16(3-4), pp.317-334.
- $^{27}_{28}$ 2139 Feuillard, M., 2011. La Soufrière de la Guadeloupe : un volcan et un peuple. Éd. Jasor.

³⁸2147

⁴¹2149

422150 432151 442151

- 292140 Feuillet, N., F. Beauducel, and P. Tapponnier 2011. Tectonic context of moderate to large historical 302141 earthquakes in the Lesser Antilles and mechanical coupling with volcanoes, J. Geophys. Res., 116, ³¹₃₂2142 B10308, doi:10.1029/2011JB008443
- 332143 Fichaut, M., Maury, R.C., Traineau, H., Westercamp, D., Joron, J.L., Gourgaud, A. And Coulon, C., 1989. ³⁴2144 Magmatology of Mt. Pelée (Martinique, FWI). III: Fractional crystallization versus magma 35 36 2145 mixing. Journal of Volcanology and Geothermal Research, 38(1-2), pp.189-213.
- Fichaut, M., Marcelot, G. And Clocchiatti, R., 1989. Magmatology of Mt. Pelée (Martinique, FWI). II: petrology of gabbroic and dioritic cumulates. Journal of Volcanology and Geothermal ³⁹2148 *Research*, *38*(1-2), pp.171-187.
 - Firth, C., Handley, H., Turner, S., Cronin, S. And Smith, I., 2016. Variable conditions of magma storage and differentiation with links to eruption style at Ambrym volcano, Vanuatu. Journal of Petrology, 57(6), pp.1049-1072.
- ⁴⁵2152 Fontaine, F.R., Komorowski, J-C., Corbeau, J., Burtin, A., Jadelus, F., Melezan, D., Vidal, C., 462153 472153 482154 Zimmermann, B., Lavenaire, J-M., Gabriel, J-G., Saurel, J-M., Lemarchand, A., Grandin, R., de Chabalier, J-B., Beauducel, F., Moune, S., Chilun-Eusebe, E., Robert, V., Moretti, R., Boudon, G., 492155 Carazzo, G., Michaud-Dubuy, A., Tait, S., 2021. Report on Pelee (France). Global Volcanism 502156 Program, 2021. (Bennis, K.L., and Venzke, E., eds.). Bulletin of the Global Volcanism Network, $^{51}_{52}2157$ 46:7. Smithsonian Institution. https://doi.org/10.5479/si.GVP.BGVN202107-360120
- 532158 Fontaine, F.R., Komorowski, J-C., Corbeau, J., Burtin, A., Grandin, R, Saurel, de Chabalier, J-B., 542159Beauducel, F., Agrinier, P., Moretti, R., Moune, S., J-M Jadelus, F., Melezan, D., Gabriel, J-G, 552160 562161 572161 582162 Vidal, C., Zimmermann, B., Vaton, D., Koziol, J., Lavenaire, J-M., Filliaert, A., Chilun-Eusebe, E., Inostroza, M., Métazian, J-P., Satriano, C., Vallée, M., Potier, A., Jessop, D.E., Robert, V., Deroussi, S., Lemarchand, A., Carazzo, G., Bonaimé, S., Le Friant, A., Chaussion, M., Michaud-592163 Dubuy, A., Tait, S., Retailleau, L., Andrieu, A., di Muro, A., Allard, P., Vlastelic, I. 2022. Volcanic

- unrest of Mount Pelée (Martinique, France), IAVCEI General Assembly, Rotorua, New Zealand, 30 Jan 4 february 2023.
- Fournier, N., Witham, F., Moreau-Fournier, M. and Bardou, L., 2009. Boiling Lake of Dominica, West Indies: High-temperature volcanic crater lake dynamics. *Journal of Geophysical Research: Solid Earth*, 114(B2).
- Glazner, A.F., 2021. Thermal constraints on the longevity, depth, and vertical extent of magmatic systems. *Geochemistry, Geophysics, Geosystems*, 22(4), p.e2020GC009459.Gómez-García, Á.M., Meeßen, C., Scheck-Wenderoth, M., Monsalve, G., Bott, J., Bernhardt, A. And Bernal, G., 2019.

 3-D modeling of vertical gravity gradients and the delimitation of tectonic boundaries: the caribbean oceanic domain as a case study. *Geochemistry, Geophysics, Geosystems*, 20(11), pp.5371-5393.
- $\begin{array}{ll} ^{14}2175 \\ ^{15}2176 \\ ^{16}2176 \\ \end{array}$ Global Volcanism Program, 2023. [Database] Volcanoes of the World (v. 5.0.2; 23 Jan 2023). Distributed by Smithsonian Institution, compiled by Venzke, E. $\begin{array}{ll} \text{https://doi.org/} 10.5479/\text{si.GVP.VOTW5-} 2022.5.0 \end{array}$

²¹₂₂2180 ₂₃2181

242182

²⁵₂₆2183

 $^{-3}_{27}2184$

282185

292186

30

37 38**2192**

41

45²¹⁹⁸

616263

64 65

392193

402194

472199

- Gonnermann, H.M., Manga, M., 2003. Explosive volcanism may not be an inevitable con-sequence of magma fragmentation. Nature 426, 432–435. https://doi.org/10.1038/ nature02138.
 - Gourgaud, A., Fichaut, M. and Joron, J.L., 1989. Magmatology of Mt. Pelée (Martinique, FWI). I: Magma mixing and triggering of the 1902 and 1929 Pelean nuées ardentes. *Journal of Volcanology and Geothermal Research*, 38(1-2), pp.143-169.
 - Goes, S., Collier, J., Blundy, J., Davidson, J., Harmon, N., Henstock, T., Kendall, J. M., Macpherson, C., Rietbrock, A., Rychert, K., Prytulak, J., van Hunen, J., Wilkinson, J. J., and Wilson, M. (2019), Project VoiLA: Volatile Recycling in the Lesser Antilles, *Eos*, 100, https://doi.org/10.1029/2019EO117309.
- Graham, A.M. and Thirlwall, M.F., 1981. Petrology of the 1979 eruption of Soufriere Volcano, St. Vincent, Lesser Antilles. *Contributions to Mineralogy and Petrology, 76*(3), pp.336-342.
- Green, N.L. and Harry, D.L., 1999. On the relationship between subducted slab age and arc basalt petrogenesis, Cascadia subduction system, North America. *Earth and Planetary Science Letters*, *171*(3), pp.367-381.
 - Gueugneau, V., Kelfoun, K., Charbonnier, S., Germa, A. and Carazzo, G., 2020. Dynamics and impacts of the May 8th, 1902 pyroclastic current at Mount Pelée (Martinique): new insights from numerical m72odelling. *Frontiers in Earth Science*, 8, p.279.
- 422195 Ha, G., Montési, L.G. and Zhu, W., 2020. Melt focusing along permeability barriers at subduction zones and the location of volcanic arcs. *Geochemistry, Geophysics, Geosystems*, 21(12), p.e2020GC009253.
 - Halama, R., Boudon, G., Villemant, B., Joron, J.L., Le Friant, A. and Komorowski, J.C., 2006. Pre-eruptive crystallization conditions of mafic and silicic magmas at the Plat Pays volcanic complex, Dominica (Lesser Antilles). *Journal of volcanology and geothermal research*, 153(3-4), pp.200-220.
- Harmon, N., Rychert, C., Collier, J., Henstock, T., van Hunen, J. and Wilkinson, J.J., 2019. Mapping geologic features onto subducted slabs. *Geophysical Journal International*, *219*(2), pp.725-733.
- Harris, C.W., Miller, M.S. and Porritt, R.W., 2018. Tomographic imaging of slab segmentation and deformation in the Greater Antilles. *Geochemistry, Geophysics, Geosystems*, 19(8), pp.2292-2307.
- Hayes, G. P., McNamara, D. E., Seidman, L. & Roger, J. (2014). Quantifying potential earthquake and tsunami hazard in the Lesser Antilles subduction zone of the Caribbean region. *Geophys. J. Int.* 196,510-521.

- 2209 Heap, M.J., Baumann, T.S., Rosas-Carbajal, M., Komorowski, J.C., Gilg, H.A., Villeneuve, M., Moretti, 12210 R., Baud, P., Carbillet, L., Harnett, C. And Reuschlé, T., 2021. Alteration-Induced Volcano Instability ²2211 at La Soufrière de Guadeloupe (Eastern Caribbean). Journal of Geophysical Research: Solid $_{4}^{3}2212$ Earth, 126(8), p.e2021JB022514.
- 52213 Heap, M. J., Baumann, T. S., Rosas-Carbajal, M., Komorowski, J.-C., Gilg, H. A., Villeneuve, M., Moretti, 62214 R., Baud, P, Carbillet, L., Harnett, C., Reuschlé, T. (2021b). Alteration-induced volcano instability 72215 at La Soufri.re de Guadeloupe (Eastern Caribbean). Journal of Geophysical Research: Solid Earth, 92216 126, e2021JB022514. https://doi.org/10.1029/2021JB022514
- 102217 Heap, M.J., Troll, V.R., Harris, C, Gilg, H. A., Moretti, R., Rosas-Carbajal, M., Komorowski, J.-C., Baud, 122218 P. (2022a) Whole-rock oxygen isotope ratios as a proxy for the strength and stiffness of 132219 hydrothermally altered volcanic rocks. Bull Volcanol 84, 74, https://doi.org/10.1007/s00445-142220 022-01588-y
- $^{15}_{16}2221$ Heap, M.J. Harnett, C.E., Wadsworth, F.B., Gilg, H. A., Carbillet, I.., Rosas-Carbajal, M., Komorowski, J.-172222 C., Baud, P., Troll, V.R., Deegan, F.M., Holohan, E.P., Moretti, R. (2022b) The tensile strength of 182223 hydrothermally altered volcanic rocks. Jour. Volcanol. Geotherm. Res., 428, 107576, $^{1\,9}_{2\,0}2224$ https://doi.org/10.1016/j.jvolgeores.2022.107576
- 212225 Heath, E., Macdonald, R., Belkin, H., Hawkesworth, C. and Sigurdsson, H., 1998. Magmagenesis at 222226 Soufriere Volcano, St Vincent, Lesser Antilles Arc. Journal of Petrology, 39(10), pp.1721-1764.

27 282230

31 322233

292231

332234

34**2235** 35

362236

³⁷2237

38 39 2238

 $^{44}2242$

45 46 2243 47 2244

61 62 63

- $2\overline{4}2227$ Heath, E., Turner, S.P., Macdonald, R., Hawkesworth, C.J. and Van Calsteren, P., 1998. Long magma 252228 residence times at an island arc volcano (Soufriere, St. Vincent) in the Lesser Antilles: evidence 262229 from 238U–230Th isochron dating. Earth and Planetary Science Letters, 160(1-2), pp.49-63.
- Heiken, G., Crowe, B., McGetchin, T., West, F., Eichelberger, J., Bartram, D., Peterson, R. and Wohletz, K., 1980. Phreatic eruption clouds: the activity of la Soufrière de Guadeloupe, FWI, August-302232 October, 1976. Bulletin Volcanologique, 43(2), pp.383-395.
 - Hickson C.J., Spurgeon T.C., Tilling R.I. (2013) Eruption Types (Volcanic Eruptions). In: Bobrowsky P.T. (eds) Encyclopedia of Natural Hazards. Encyclopedia of Earth Sciences Series. Springer, Dordrecht. https://doi.org/10.1007/978-1-4020-4399-4 122
 - Higgins, O., Sheldrake, T. and Caricchi, L., 2021. Quantitative chemical mapping of plagioclase as a tool for the interpretation of volcanic stratigraphy: an example from Saint Kitts, Lesser Antilles. *Bulletin of volcanology*, 83(8), pp.1-15.
- 402239 Higgins, O., Sheldrake, T. and Caricchi, L., 2022. Machine learning thermobarometry and 412240 422241 chemometry using amphibole and clinopyroxene: a window into the roots of an arc volcano (Mount Liamuiga, Saint Kitts). Contributions to Mineralogy and Petrology, 177(1), pp.1-22.
 - Higgins, O., Sheldrake, T. and Caricchi, L., 2021. Quantitative chemical mapping of plagioclase as a tool for the interpretation of volcanic stratigraphy: an example from Saint Kitts, Lesser Antilles. Bulletin of volcanology, 83(8), p.51.
- 482245 Hincks, T.K., Komorowski, J.C., Sparks, S.R. and Aspinall, W.P., 2014. Retrospective analysis of 49 50 2246 51 2247 uncertain eruption precursors at La Soufrière volcano, Guadeloupe, 1975-77: volcanic hazard assessment using a Bayesian Belief Network approach. Journal of Applied Volcanology, 3(1), pp.1-522248 26.
- ⁵³₅₄2249 Hlinka, L., Longpré, M.A., Pérez, W., Kutterolf, S. and Monteleone, B., 2021. Top-down control on 552250 eruptive style at Masaya volcano inferred from melt composition. Earth and Planetary Science 562251 Letters, 572, p.117138.
- ⁵⁷₅₈2252 Howe, T.M., Lindsay, J.M. and Shane, P., 2015. Evolution of young andesitic-dacitic magmatic systems 592253 beneath Dominica, Lesser Antilles. Journal of Volcanology and Geothermal Research, 297, pp.69-602254 88.

- Huang, H.H., Lin, F.C., Schmandt, B., Farrell, J., Smith, R.B. and Tsai, V.C., 2015. The Yellowstone magmatic system from the mantle plume to the upper crust. *Science*, *348*(6236), pp.773-776.
- Huber, C., Bachmann, O. and Dufek, J., 2012. Crystal-poor versus crystal-rich ignimbrites: A competition between stirring and reactivation. *Geology*, *40*(2), pp.115-118.
- Humphreys, M.C., Blundy, J.D. and Sparks, R.S.J., 2006. Magma evolution and open-system processes at Shiveluch Volcano: Insights from phenocryst zoning. *Journal of Petrology*, 47(12), pp.2303-2334.
- Humphreys, M., Christopher, T. and Hards, V., 2009. Microlite transfer by disaggregation of mafic inclusions following magma mixing at Soufrière Hills volcano, Montserrat. *Contributions to Mineralogy and Petrology*, *157*(5), pp.609-624.
- Humphreys, M.C.S., Edmonds, M., Christopher, T. and Hards, V., 2010. Magma hybridisation and diffusive exchange recorded in heterogeneous glasses from Soufrière Hills Volcano, Montserrat. *Geophysical Research Letters*, *37*(19).
 - Hyndman, R.D., Riddihough, R.P. and Herzer, R., 1979. The Nootka fault zone—A new plate boundary off western Canada. *Geophysical Journal International*, 58(3), pp.667-683.
- 212270 Inostroza, M., Moune, S., Moretti, R., Bonifacie, M., Robert, V., Burtin, A., & Chilin-Eusebe, E. (2022).

 Decoding water-rock interaction and volatile input at La Soufriere volcano (Guadeloupe) using time-series major and trace element analyses in gas condensates. *Journal of Volcanology and Geothermal Research*, *425*, 107517.
- Inostroza, M., Moune, S., Moretti, R., Robert, V., Bonifacie, M., Chilin-Eusebe, E., ... & Burckel, P. (2022). Monitoring Hydrothermal Activity Using Major and Trace Elements in Low-Temperature Fumarolic Condensates: The Case of La Soufriere de Guadeloupe Volcano. *Geosciences*, *12*(7), 267.
- $\begin{array}{ccc} ^{31}2278 \\ ^{32}32279 \end{array} \quad \text{Jackson, M.D., Blundy, J. and Sparks, R.S.J., 2018. Chemical differentiation, cold storage and remobilization of magma in the Earth's crust. \textit{Nature, 564(7736), pp.405-409.} \end{array}$
- $\begin{array}{ll} ^{34}2280 \\ ^{35}_{36}2281 \end{array} \hspace{0.5cm} \text{James A (1997) Observations made in the Valley of Desolation following a volcanic eruption, July 1997.} \\ \text{Unpublished report, Forestry and Wildlife Division, Dominica} \end{array}$
- $^{37}2282$ James A (1988) A Cool Boiling Lake? The New Chronicle (Dominica) June 1988 38

192269

⁴⁷₄₈2289

492290

502291

 $^{51}_{52}$ 2292

532293

542294

552295

56

64 65

- Jaupart, C., Allègre, C.J., 1991. Gas content, eruption rate and instabilities of eruption re- gime in silicic volcanoes. Earth Planet. Sci. Lett. 102, 413–429. https://doi.org/ 10.1016/0012-821X(91)90032-D.
- $^{41}_{42}$ 2285 Jarrard, R.D., 1986. Relations among subduction parameters. *Reviews of Geophysics*, 24(2), pp.217-432286 284
- Jarrard, R. D. (2003). Subduction fluxes of water, carbon dioxide, chlorine, and potassium.

 Geochemistry, Geophysics. Geosystystems, 4(5), 8905. https://doi.org/10.1029/2002GC000392
 - Jean-Baptiste, P., Allard, P., Fourré, E., Parello, F., & Aiuppa, A. (2014). Helium isotope systematics of volcanic gases and thermal waters of Guadeloupe Island, Lesser Antilles. *Journal of volcanology and geothermal research*, 283, 66-72.
 - Jessop, D.E., Moune, S., Moretti, R., Gibert, D., Komorowski, J.C., Robert, V., Heap, M.J., Bosson, A., Bonifacie, M., Deroussi, S. and Dessert, C., 2021. A multi-decadal view of the heat and mass budget of a volcano in unrest: La Soufrière de Guadeloupe (French West Indies). *Bulletin of Volcanology*, 83(3), pp.1-19.
- Jolivet, J., 1958. La crise volcanique de 1956 à la Soufrière de la Guadeloupe. *Ann. Geophys.*, 11, 582297 pp.305-322.

- Joseph, E.P., Camejo-Harry, M., Christopher, T., Contreras-Arratia, R., Edwards, S., Graham, O., Johnson, M., Juman, A., Latchman, J.L., Lynch, L., Miller, V.L., Papadopoulos, I., Pascal, K., Robertson, R., Ryan, G.A., Stinton, A., Grandin, R., Hamling, I., Jo, M-J., Barclay, J., Cole, P., Davies, B.V. Sparks, R. S. J., 2022: Responding to eruptive transitions during the 2020-2021 eruption of La Soufrière volcano, St. Vincent. Nature Communications 13 (4129 (2022)), 10.1038/s41467-022-31901-4
- Karakas, O., Degruyter, W., Bachmann, O. and Dufek, J., 2017. Lifetime and size of shallow magma bodies controlled by crustal-scale magmatism. *Nature Geoscience*, 10(6), pp.446-450.
- 102306 112307 132308 Kelman, M.C., Russell, J.K. and Hickson, C.J., 2002. *Glaciovolcanism at ember ridge, Mount Cayley volcanic field, southwestern British Columbia*. Natural Resources Canada, Geological Survey of Canada.
- $\begin{array}{lll} ^{14}2309 \\ ^{15}2310 \\ ^{17}2311 \end{array}$ Kiddle, E.J., Edwards, B.R., Loughlin, S.C., Petterson, M., Sparks, R.S.J. and Voight, B., 2010. Crustal structure beneath Montserrat, Lesser Antilles, constrained by xenoliths, seismic velocity structure and petrology. *Geophysical Research Letters*, *37*(19).
- 18₁₉2312 Kilgour, G., Gates, S., Kennedy, B., Farquhar, A., McSporran, A. and Asher, C., 2019. Phreatic eruption dynamics derived from deposit analysis: a case study from a small, phreatic eruption from 212314 Whakāri/White Island, New Zealand. *Earth, Planets and Space, 71*(1), pp.1-21.

²²₂₃2315

242316

252317

262318

 $4\,62332$

472333

482334 492335 502336

⁵²2337

53 54 2338 55 2339

562340

572341

58

616263

64 65

27

- Kiser, E., Palomeras, I., Levander, A., Zelt, C., Harder, S., Schmandt, B., Hansen, S., Creager, K. and Ulberg, C., 2016. Magma reservoirs from the upper crust to the Moho inferred from high-resolution Vp and Vs models beneath Mount St. Helens, Washington State, USA. *Geology*, 44(6), pp.411-414.
- Kokelaar, B.P., 2002. Setting, chronology and consequences of the eruption of Soufrière Hills Volcano, Montserrat (1995-1999). *Geological Society, London, Memoirs*, 21(1), pp.1-43.
- Komorowski, J.C., Boudon, G., Semet, M., Beauducel, F., Anténor-Habazac, C., Bazin, S., Hammouya, G., Lindsay, J.M., Robertson, R.E.A., Shepherd, J.B. and Ali, S., 2005. Volcanic hazard atlas of the Lesser Antilles. *by J. Lindsay et al*, pp.65-102.
- 352324 Komorowski J---C, Legendre Y., Caron B., Boudon G. (2008). Reconstruction and analysis of sub--- Plinian tephra dispersal during the 1530 A.D. Soufrière (Guadeloupe) eruption: implications for scenario definition and hazards assessment. J. Volcanol. Geotherm. Res. 178: 491-515
- Komorowski J C., Legendre, Y., Christopher, T., Bernstein, L., R. Stewart, Joseph, E., Fournier, N., Chardot, L., Finizola, A., Wadge, G., Syers, R., Williams, C, Bass, V., 2010. Insights into processes and deposits of hazardous vulcanian explosions at Soufrière Hills Volcano during 2008 and 2009 (Montserrat, West Indies), Geophys. Res. Lett., 37, L00E19, doi:10.1029/2010GL042558

 Komorowski, J.-C., De Chabalier, J.-B., Besson, P., Legendre, Y., Hammouya, G., Dessert, C., Bouin,
 - Komorowski, J.-C., De Chabalier, J.-B., Besson, P., Legendre, Y., Hammouya, G., Dessert, C., Bouin, M.P., Clouard, V., Molinié, J., Bernard, M.L., Pelczar, S., Boudon, G., Ferruci, F., Hirn, B., Levieux, G., Lesales, T., Tinard, P., Horwell, C.J. Michel, A., Boudouma, O. (2011). Characteristics and impact of ashfall in Guadeloupe following the 11 February 2010 Soufrière Hills dome collapse, Abstract 40, presented at 2011 Soufrière Hills Volcano 15 Years On Conference, MVO, Montserrat, W.I., 4–8 April 2011
 - Komorowski, J-C., Legendre, Y., Boudon, G., Barsotti, S., Esposti-Ongaro, T., Jenkins, S., Baxter, P., Leone, F., Demain, J-C., Bonnel, C., Neri, A., Spence, R., Aspinall, W., de Chabalier, J-B. (2012). A new Holocene eruptive chronology for la Soufrière de Guadeloupe volcano: implications for credible scenario definition as well as hazard and impact modelling, Colima, Mexico: Cities on Volcanoes, IAVCEI, 7. 1823.
- Komorowski, JC, Hincks, T., Sparks R.S.J., Aspinall, W. and the CASAVA ANR project consortium, 2015. Chapter 8: Improving crisis decision making at times of uncertain volcanic unrest (Guadeloupe,

- 2344 1976). In: S. Loughlin, S. Sparks, S. Brown, S. Jenkins, C. Vye Brown (Eds) Global Volcanic Hazards and Risk. Cambridge University Press, Cambridge, ISBN: 9781316276273, Cambridge Books Online,
- ¹⁰2352 Komorowski J-C, Legendre Y., Metcalfe A., Moretti R., Moune S., Rosas-Carbajal M., Peruzzetto M., 122353 Jessop D., Burtin A., Beauducel F., de Chabalier J.B., Lemarchand L., Saurel J-M., Le Friant A., 132354Villemant B., Boudon G., Caron B., Esposti Ongaro T., Barsotti S, Neri A., Heap M. (2022) European 142355 Catalogue of Volcanoes. IPGP, BRGM, UCA-OPGC, ISTEP, Instituto nazionale di Geofisca i 152356 Vulcanologia, Icelandic Meteorological Office. Retrieved from $^{16}_{17}2357$ https://volcanos.eurovolc.eu/?volcano=SDG#.
- 182358 Komorowski J-C, Hammouya G (1998) Analytical results and report on the current activity of the Soufrière area as of December 8-9 1998. Unpublished report presented to the Government of Dominica
- 222361 Komorowski, J.C., Legendre, Y., Barsotti, S., Esposti-ongaro, T., Jenkins, S., Baxter, P., Boudon, G., Leone, F., Denain, J.C., Gherardi, M. and Lesales, T., 2013, July. ASSESSING LONG-TERM HAZARDS FOR LA SOUFRIERE OF GUADELOUPE VOLCANO: INSIGHTS FROM A NEW ERUPTIVE CHRONOLOGY, CREDIBLE SCENARIO DEFINITION, AND INTEGRATED IMPACT MODELLING. In *IAVCEI General Assembly*.
- Kopp H, Weinzierl W, Becel A, Charvis P, Evain M, Flueh E, Gailler A, Galve A, Hirn A, Kandilarov A, Klaeschen D, Laigle M, Papenberg C, Planert L and Roux E, 2011. Deep structure of the central Lesser Antilles Island Arc: Relevance for the formation of continental crust. *Earth and Planetary Science Letters*, 304(1-2), pp.121-134.
- Koulakov, I., Gordeev, E.I., Dobretsov, N.L., Vernikovsky, V.A., Senyukov, S., Jakovlev, A. and Jaxybulatov, K., 2013. Rapid changes in magma storage beneath the Klyuchevskoy group of volcanoes inferred from time-dependent seismic tomography. *Journal of Volcanology and Geothermal Research*, 263, pp.75-91.
- Kozono, T., Koyaguchi, T., 2012. Effects of gas escape and crystallization on the complexity of conduit flow dynamics during lava dome eruptions. J. Geophys. Res. 117, B08204. https://doi.org/10.1029/2012JB009343.
- 432377 Lacroix, A., 1904. *La Montagne Pelée et ses éruptions*. Masson.

- Laigle, M., Hirn, A., Sapin, M., Bécel, A., Charvis, P., Flueh, E., Diaz, J., Lebrun, J.F., Gesret, A., Raffaele, R. and Galvé, A., 2013. Seismic structure and activity of the north-central Lesser Antilles subduction zone from an integrated approach: Similarities with the Tohoku forearc. Tectonophysics, 603, pp.1-20.
- Le Friant, A., Deplus, C., Boudon, G., Feuillet, N., Trofimovs, J., Komorowski, J.C., Sparks, R.S.J., Talling, P., Loughlin, S., Palmer, M. and Ryan, G., 2010. Eruption of Soufrière Hills (1995–2009) from an offshore perspective: Insights from repeated swath bathymetry surveys. *Geophysical Research Letters*, *37*(19) pp.919-927.
- $^{55}_{56}2386$ Le Guern, F., Bernard, A. and Chevrier, R.M., 1980. Soufriere of Guadeloupe 1976–1977 eruption—Mass and energy transfer and volcanic health hazards. *Bulletin volcanologique*, 43(3), pp.577-582388 593.

- 2389 Lees, J.M., 2007. Seismic tomography of magmatic systems. Journal of Volcanology and Geothermal 12390 Research, 167(1-4), pp.37-56
- ²₃2391 Legendre, Y., 2012. Reconstruction fine de l'histoire éruptive et scenarii éruptifs à la soufrière de 42392 Guadeloupe: vers un modèle intégré de fonctionnement du volcan (Doctoral dissertation, Paris 7).
- ⁵₆2393 Leone, F., Komorowski, J-C, Gherardi-Leone, M., Lalubie, G. (2019). Integrating spatial accessibility in 72394 the design of "volcano" evacuation plans: application in the French West Indies (Guadeloupe and 82395 Martinique). Journal of Applied Volcanology, 8:8, 1-22 pp, , https://doi.org/10.1186/s13617-019-92396 0089-1

14

192403

 $^{20}_{21}2404$

262408

²⁷2409

²⁸₂₉**2410**

302411

312412

32**2412** 33**2413**

342414

35 36 36 37 24 16

382417

39 40 2418 41 2419

⁴²2420

43²⁴²⁰4421

452422

 $^{46}_{47}2423$ $_{48}2424$

492425

⁵⁰₅₁2426

522427

- 112397 Lepointe, E., 1999. Le réveil du volcan de la Soufrière en 1976: la population guadeloupéenne à 122398 l'épreuve du danger. Les catastrophes naturelles aux Antilles-D'une Soufriérea l'autre, edited by: ¹³2399 Yacou, A., CERC Université Antilles et de la Guyane, Editions Karthala, Paris, pp.15-71.
- 152400 Li, Z., Ni, S., Zhang, B., Bao, F., Zhang, S., Deng, Y. and Yuen, D.A., 2016. Shallow magma chamber under ¹⁶2401 the Wudalianchi Volcanic Field unveiled by seismic imaging with dense array. Geophysical 17 18 2402 Research Letters, 43(10), pp.4954-4961.
 - Lindsay, J.M. and Robertson, R.E., 2018. Integrating volcanic hazard data in a systematic approach to develop volcanic hazard maps in the Lesser Antilles. Frontiers in Earth Science, 6, p.42
- 22**2405** Lindsay, J.M., Robertson R.E.A., Shepherd, J.B. & Ali, S. (Eds) 2005: Volcanic Hazard Atlas of the Lesser ²³2406 Antilles. Seismic Research Unit, The University of the West Indies, Trinidad and Tobago, W.I., ²⁴₂₅**2407** 279p. ISBN: 9769514209 9789769514201
 - Lindsay, J.M., Shepherd, J.B. and Wilson, D., 2005. Volcanic and scientific activity at Kick'em Jenny submarine volcano 2001-2002: implications for volcanic hazard in the southern Grenadines, Lesser Antilles. Natural Hazards, 34(1), pp.1-24
 - Lindsay, J.M., Trumbull, R.B., Schmitt, A.K., Stockli, D.F., Shane, P.A. and Howe, T.M., 2013. Volcanic stratigraphy and geochemistry of the Soufrière Volcanic Centre, Saint Lucia with implications for volcanic hazards. Journal of volcanology and geothermal research, 258, pp.126-142.
 - Lindsay JM, Smith AL, Roobol MJ, Stasiuk MV (2005) Dominica. In: Lindsay JM, Robertson REA, Shepherd JB, Ali S (eds) Volcanic Hazard Atlas of the Lesser Antilles-Seismic Research Unit. The University of the West Indies, Trinidad and Tobago, pp 1–48
 - Lindsay, J.M., Trumbull, R.B. and Siebel, W., 2005. Geochemistry and petrogenesis of late Pleistocene to Recent volcanism in Southern Dominica, Lesser Antilles. Journal of Volcanology and Geothermal Research, 148(3-4), pp.253-294.
 - Lindsay, J.M., Trumbull, R.B., Schmitt, A.K., Stockli, D.F., Shane, P.A. and Howe, T.M., 2013. Volcanic stratigraphy and geochemistry of the Soufrière Volcanic Centre, Saint Lucia with implications for volcanic hazards. Journal of volcanology and geothermal research, 258, pp.126-142.
 - Loughlin, S.C., Luckett, R., Ryan, G., Christopher, T., Hards, V., De Angelis, S., Jones, L. and Strutt, M., 2010. An overview of lava dome evolution, dome collapse and cyclicity at Soufrière Hills Volcano, Montserrat, 2005–2007. Geophysical Research Letters, 37(19).
 - Macdonald, K.C. and Holcombe, T.L., 1978. Inversion of magnetic anomalies and sea-floor spreading in the Cayman Trough. Earth and Planetary Science Letters, 40(3), pp.407-414.
- $^{53}_{54}2428 \\ _{55}2429$ Macdonald, R., Hawkesworth, C.J. and Heath, E., 2000. The Lesser Antilles volcanic chain: a study in arc magmatism. Earth-Science Reviews, 49(1-4), pp.1-76.
- ⁵⁶2430 Mader, H.M., Llewellin, E.W. and Mueller, S.P., 2013. The rheology of two-phase magmas: A review 572430 582431 and analysis. Journal of Volcanology and Geothermal Research, 257, pp.135-158

- Mangiacapra, A., Moretti, R., Rutherford, M., Civetta, L., Orsi, G., & Papale, P. (2008). The deep magmatic system of the Campi Flegrei caldera (Italy). *Geophysical Research Letters*, 35(21).
- Mann, C.P., Wallace, P.J. and Stix, J., 2013. Phenocryst-hosted melt inclusions record stalling of magma during ascent in the conduit and upper magma reservoir prior to vulcanian explosions, Soufrière Hills volcano, Montserrat, West Indies. *Bulletin of Volcanology*, 75(2), pp.1-16.
- 72437 Marinelli, G., 1976. Temperature in volcanism. *Geologische Rundschau*, 65(1), pp.864-873.
- 8_92438 Marsh, B.D., 1981. On the crystallinity, probability of occurrence, and rheology of lava and magma. *Contributions to Mineralogy and Petrology*, 78(1), pp.85-98.
- Martel, C., Pichavant, M., Bourdier, J.L., Traineau, H., Holtz, F. and Scaillet, B., 1998. Magma storage conditions and control of eruption regime in silicic volcanoes: experimental evidence from Mt. Pelée. *Earth and Planetary Science Letters*, *156*(1-2), pp.89-99.
- Martel, C., 2012. Eruption dynamics inferred from microlite crystallization experiments: application to Plinian and dome-forming eruptions of Mt. Pelée (Martinique, Lesser Antilles). *Journal of Petrology*, *53*(4), pp.699-725.
- 19₂₀2446 Martin-Kaye, P.H.A., 1969. *A summary of the geology of the Lesser Antilles*. HM Stationery Office.

²⁵2450

²⁶2451

282452

³²2455

33²⁴³³34²⁴⁵⁶

352457

36 37 2458 38 2459

392460

⁴⁰₄₁2461

 $\frac{1}{42}$ 2462

432463

 $^{44}_{45}2464$

462465

472466

⁴⁸2467

49

616263

- 212447 Mayer, K., Scheu, B., Yilmaz, T.I., Montanaro, C., Albert Gilg, H., Rott, S., Joseph, E.P. and Dingwell, D.B., 2017. Phreatic activity and hydrothermal alteration in the Valley of Desolation, Dominica, Lesser Antilles. *Bulletin of Volcanology*, *79*(12), pp.1-19.
 - McCann, W.R. and Sykes, L.R., 1984. Subduction of aseismic ridges beneath the Caribbean plate: Implications for the tectonics and seismic potential of the northeastern Caribbean. *Journal of Geophysical Research: Solid Earth*, 89(B6), pp.4493-4519.
- McKenzie, D.A.N., 1984. The generation and compaction of partially molten rock. *Journal of petrology*, 25(3), pp.713-765.
 - Melekhova, E., Blundy, J., Martin, R., Arculus, R. and Pichavant, M., 2017. Petrological and experimental evidence for differentiation of water-rich magmas beneath St. Kitts, Lesser Antilles. *Contributions to Mineralogy and Petrology*, 172(11), pp.1-32.
 - Melekhova, E., Schlaphorst, D., Blundy, J., Kendall, J.M., Connolly, C., McCarthy, A. and Arculus, R., 2019. Lateral variation in crustal structure along the Lesser Antilles arc from petrology of crustal xenoliths and seismic receiver functions. *Earth and Planetary Science Letters*, 516, pp.12-24.
 - Melekhova, E., Blundy, J., Robertson, R. and Humphreys, M.C., 2015. Experimental evidence for polybaric differentiation of primitive arc basalt beneath St. Vincent, Lesser Antilles. *Journal of Petrology*, 56(1), pp.161-192.
 - Melnik, O., Sparks, R.S.J., 2002. Modelling of conduit flow dynamics during explosive ac-tivity at Soufrière Hills Volcano, Montserrat. In: Druitt, T.H., Kokelaar, B.P. (Eds.), The Eruption of Soufrière Hills Volcano, Montserrat, From 1995 to 1999. Geol. Soc. Lond. Mem 21, pp. 307–317. https://doi.org/10.1144/GSL.MEM.2002.021.01.07.
- Melnik, O., Sparks, R.S.J., 1999. Nonlinear dynamics of lava dome extrusion. Nature 402, 37–41. https://doi.org/10.1038/46950.
- 52 532470 Metcalfe, A., Moune, S., Komorowski, J.C., Kilgour, G., Jessop, D.E., Moretti, R. and Legendre, Y. (2021). 542471 *Corrigendum:* Magmatic Processes at La Soufrière de Guadeloupe: Insights from Crystal Studies and Diffusion Timescales for eruption onset. *Frontiers in Earth Science*, *9*, p.78.
- Metcalfe, A., Moune, S., Komorowski, J.C. and Moretti, R., 2022. Bottom-up vs top-down drivers of eruption style: Petro-geochemical constraints from the holocene explosive activity at La Soufrière de Guadeloupe. *Journal of Volcanology and Geothermal Research*, p.107488.

2476 Metcalfe, A., 2022. Insights into the Origin and Dynamics of Past Eruptions of La Soufrière de 12477 Guadeloupe from Melt Inclusions: Implications for Future Unrest and Environmental Impact. PhD ²2478 thesis, Université de Paris.

42479

52480 Metcalfe A, Moune S, Moretti R, Komorowsk J-C and Aubry TJ (2023). Volatile Emissions from Past ⁶2481 Eruptions at La Soufrière de Guadeloupe (Lesser Antilles): Insights into Degassing Processes ⁷2482 and Atmospheric Impacts. Accepted: Frontiers in Earth Science, Women in Science: 92483 Volcanology 2022.

¹⁰2484 122485 $_{13}2486$

142487

172489

212492

Michaud-Dubuy, A., Carazzo, G., Tait, S., Le Hir, G., Fluteau, F. and Kaminski, E., 2019. Impact of wind direction variability on hazard assessment in Martinique (Lesser Antilles): The example of the 13.5 ka cal BP Bellefontaine Plinian eruption of Mount Pelée volcano. Journal of Volcanology and Geothermal Research, 381, pp.193-208.

 $^{15}_{16}2488$

Michaud-Dubuy, A., Dynamics of Plinian eruptions: re-assessment of volcanic hazard in Martinique. Earth Sciences. Université de Paris, 2019. English. NNT: 2019UNIP7019 - HAL Id: tel-02981006 https://tel.archives-ouvertes.fr/tel-02981006

182490 19 202491

Michaud-Dubuy, A., Carazzo, G., Kaminski, E., 2021. Volcanic hazard assessment for tephra fallout in Martinique. Journal of Applied Volcanology, 10:8 https://doi.org/10.1186/s13617-021-00106-7

22 ²³₂₄2493

Moore, L. R. et al. Bubbles matter: An assessment of the contribution of vapour bubbles to melt inclusion volatile budgets. American Mineralogist 100, 806-823 (2015).

 $\frac{1}{25}$ 2494 26

²⁷2495

28 29 2496

302497

312498

322499

352501

392504

Moretti, R., Komorowski, J.C., Ucciani, G., Moune, S., Jessop, D., de Chabalier, J.B., Beauducel, F., Bonifacie, M., Burtin, A., Vallee, M. Deroussi, S., Robert, V., Gibert, D., Didier, T., Kitou, T., Feuillet, N., Allard, P., Tamburello, G., Shreve, T., Saurel, J-M, Lemarchand, A., Rosas-Carbajal, M., Agrinier, P., Le Friant, A., Chaussidon, M., 2020a. The 2018 unrest phase at La Soufrière of Guadeloupe (French West Indies) andesitic volcano: Scrutiny of a failed but prodromal phreatic eruption. Journal of Volcanology and Geothermal Research, 393, p.106769.

332500 34

> Moretti, R., Arienzo, I., Civetta, L., Orsi, G. and Papale, P., 2013. Multiple magma degassing sources at an explosive volcano. Earth and Planetary Science Letters, 367, pp.95-104.

362502 37 382503

Moretti, R., Moune, S., Robert, V., Jessop, D. E., Didier, T., Bonifacie, M., & Komorowski, J. C. (2020). Intercomparison of geochemical techniques at La Soufrière de Guadeloupe (FWI) volcano: their advantages and their limits over a long-standing unrest. Italian Journal of Geosciences, 139(3),

 $^{40}2505$ 41 42 2506

> Moretti, R. (2005). Polymerisation, basicity, oxidation state and their role in ionic modelling of silicate melts. Annals of Geophysics. 4-5 (48)

432507 44 45 2508

462509

Moretti, R. (2022). Redox behavior of degassing magmas: critical review and comparison of glassbased oxybarometers with application to Etna volcano. Comptes Rendus. Géoscience, 354(S1), 1-31.

⁴⁷2510 48 49 2511

Moretti, R., & Papale, P. (2004). On the oxidation state and volatile behavior in multicomponent gas-⁵¹₅₂**2513** melt equilibria. Chemical Geology, 213(1-3), 265-280.

502512

532514 Moretti, R., & Ottonello, G. (2022). Silicate melt thermochemistry and the redox state of magmas. 542515Reviews in Mineralogy and Geochemistry, 87(1), 339-403.

55

562516

572517

Moretti, R., Arienzo, I., Orsi, G., Civetta, L., & D'Antonio, M. (2013). The deep plumbing system of Ischia: a physico-chemical window on the fluid-saturated and CO2-sustained Neapolitan volcanism (southern Italy). Journal of Petrology, 54(5), 951-984.

63

- Moretti, R., Arienzo, I., Di Renzo, V., Orsi, G., Arzilli, F., Brun, F., D'Antonio, M., Mancini, L., & Deloule, E. (2019). Volatile segregation and generation of highly vesiculated explosive magmas by volatile-melt fining processes: the case of the Campanian Ignimbrite eruption. Chemical Geology, 503, 1-14.
- Moretti, R., Arienzo, I., Di Renzo, V., Orsi, G., Arzilli, F., Brun, F., D'Antonio, M., Mancini, L. and Deloule, E., 2019. Volatile segregation and generation of highly vesiculated explosive magmas by volatile-melt fining processes: the case of the Campanian Ignimbrite eruption. *Chemical Geology*, 503, pp.1-14.
- Moretti R, Robert V, Moune S, Inostroza M, Jessop DE, Tassi F, Vaselli O, Bonifacie M, Fiebig J, Labidi J, Vlastelic I, Chilin-Eusebe E, Grassa F, Metcalfe A, Glynn C, Allard P (2023). The geochemistry of magmatic solicitations on volcanic-hydrothermal systems: the long-standing unrest of La Soufrière de Guadeloupe dissected via non-condensable gases. *Abstract EGU 2023, Session GMPV9.3 Geochemical monitoring of volcanic systems: methods, findings, and perspectives.*
- Moune, S., Moretti, R., Burtin, A., Jessop, D.E., Didier, T., Robert, V., Bonifacie, V., Tamburello, G., Komorowski, J-C., Allard, P., Buscetti, M. (2022). Gas monitoring of volcanic-hydrothermal plumes in a tropical environment: the case of La Soufrière de Guadeloupe unrest volcano. *Frontiers in Earth Sciences*.
- Moyen, J.F., 2009. High Sr/Y and La/Yb ratios: the meaning of the "adakitic signature". Lithos, 112(3-232537) 4), pp.556-574.
- Mullen, E.K. and Weis, D., 2015. Evidence for trench-parallel mantle flow in the northern Cascade Arc from basalt geochemistry. *Earth and Planetary Science Letters*, *414*, pp.100-107.
- Murphy, M.D., Sparks, R.S.J., Barclay, J., Carroll, M.R. and Brewer, T.S., 2000. Remobilization of andesite magma by intrusion of mafic magma at the Soufriere Hills Volcano, Montserrat, West Indies. *Journal of petrology*, *41*(1), pp.21-42.
- Murphy, M.D., Sparks, R.S.J., Barclay, J., Carroll, M.R., Lejeune, A.M., Brewer, T.S., MacDonald, R., Black, S. and Young, S., 1998. The role of magma mixing in triggering the current eruption at the Soufriere Hills volcano, Montserrat, West Indies. *Geophysical Research Letters*, 25(18), pp.3433-3436.
- $^{37}_{38}2547$ $\,$ Nicholls HAA (1880a) The volcanic eruption in Dominica. Nature 21:372-373

472554

48

- 392548 Nicholls HAA (1880b) Visit to the scene of the late volcanic eruption. The Dominican, January 17 1880
- Norton, G.E., Watts, R.B., Voight, B., Mattioli, G.S., Herd, R.A., Young, S.R., Devine, J.D., Aspinnall, W.P., Bonadonna, C., Baptie, B.J. and Edmonds, M., 2002. Pyroclastic flow and explosive activity at Soufrière Hills Volcano, Montserrat, during a period of virtually no magma extrusion (March 1998 to November 1999). *Geological Society, London, Memoirs*, 21(1), pp.467-481.
 - Ober FA (1880) Camps in the Caribbees: The adventures of a Naturalist in the Lesser Antilles. Boston, US: Lee and Shepherd; Edinburgh: Douglas. (Reviewed in Nature July 8 1880 p 215)
- Odbert, H.M., Ryan, G.A., Mattioli, G.S., Hautmann, S., Gottsmann, J., Fournier, N. and Herd, R.A., 2014a. Volcano geodesy at the Soufrière Hills Volcano, Montserrat: a review. *Geological Society, London, Memoirs*, *39*(1), pp.195-217.
- Odbert, H.M., Stewart, R.C. and Wadge, G., 2014b. Cyclic phenomena at the Soufrière Hills volcano, Montserrat. *Geological Society, London, Memoirs*, *39*(1), pp.41-60.
- Ostorero, L., Boudon, G., Balcone-Boissard, H., Morgan, D.J., D'augustin, T. and Solaro, C., 2021. Time-window into the transcrustal plumbing system dynamics of Dominica (Lesser Antilles). Scientific Reports, 11(1), p.11440.

- 2563 Ottonello, G., Moretti, R., Marini, L., & Zuccolini, M. V. (2001). Oxidation state of iron in silicate glasses 12564 and melts: a thermochemical model. Chemical geology, 174(1-3), 157-179.
- ²₃2565 OVSG-IPGP (1999-2023). Monthly reports on the activity of La Soufrière de Guadeloupe and on 42566 regional seismicity. Gourbeyre: https://www.ipgp.fr/communiques-et-bulletins-de-52567 lobservatoire/?categorie=&domaine=&date=&observatoire-associe=398&motcle=
- 72568Palmer, M.R., Hatter, S.J., Gernon, T.M., Taylor, R.N., Cassidy, M., Johnson, P., Le Friant, A. and 82569 Ishizuka, O., 2016. Discovery of a large 2.4 Ma Plinian eruption of Basse-Terre, Guadeloupe, 92570 from the marine sediment record. Geology, 44(2), pp.123-126. 10

34

472597

⁴⁸2598

49 50 2599

512600

61 62 63

- 112571 Papale, P., Moretti, R., & Barbato, D. (2006). The compositional dependence of the saturation surface 122572 of H2O+ CO2 fluids in silicate melts. Chemical Geology, 229(1-3), 78-95.
- 142573 Papale, P., Moretti, R., & Paonita, A. (2022). Thermodynamics of multi-component gas-melt 152574 equilibrium in magmas: Theory, models, and applications. Reviews in Mineralogy and ¹⁶2575 Geochemistry, 87(1), 431-556. 17
- 182576 Parkinson, I.J., Arculus, R.J. and Eggins, S.M., 2003. Peridotite xenoliths from Grenada, Lesser Antilles 192577 island arc. Contributions to Mineralogy and Petrology, 146, pp.241-262. 20
- 212578 Parmigiani, A., Huber, C., Bachmann, O., 2014. Mush microphysics and the reactivation of crystal-rich 222579 magma reservoirs. J. Geophys. Res., Solid Earth, 119, pp. 6308-6322,
- $^{23}_{24}2580$ Paulatto, M., Laigle, M., Galve, A., Charvis, P., Sapin, M., Bayrakci, G., Evain, M. and Kopp, H., 2017. 252581 Dehydration of subducting slow-spread oceanic lithosphere in the Lesser Antilles. Nature 262582 communications, 8(1), pp.1-11.
- $\begin{smallmatrix}27\\28\mathbf{2583}\end{smallmatrix}$ Paulatto, M., Annen, C., Henstock, T.J., Kiddle, E., Minshull, T.A., Sparks, R.S.J. and Voight, B., 2012. 292584 Magma chamber properties from integrated seismic tomography and thermal modeling at 302585 Montserrat. Geochemistry, Geophysics, Geosystems, 13(1).
- 31 322586 Perret, F.A., 1935. The eruption of Mt. Pelee 1929-1932: Publication/Carnegie Institution of 332587 Washington.
- 35**2588** Peruzzetto, M., Komorowski, J.C., Le Friant, A., Rosas-Carbajal, M., Mangeney, A. and Legendre, Y., 362589 2019. Modeling of partial dome collapse of La Soufrière of Guadeloupe volcano: implications for 372590 hazard assessment and monitoring. Scientific reports, 9(1), pp.1-15. 38
- 392591 Pichavant, M., Poussineau, S., Lesne, P., Solaro, C. and Bourdier, J.L., 2018. Experimental 402592 parametrization of magma mixing: application to the AD 1530 eruption of La Soufrière, $\substack{41\\42}593$ Guadeloupe (Lesser Antilles). *Journal of Petrology*, 59(2), pp.257-282.
- 432594 Pichavant, M., Martel, C., Bourdier, J.L. and Scaillet, B., 2002. Physical conditions, structure, and 442595 dynamics of a zoned magma chamber: Mount Pelée (Martinique, Lesser Antilles Arc). Journal of $\begin{smallmatrix}45\\46\end{smallmatrix}$ Geophysical Research: Solid Earth, 107(B5), pp.ECV-1.
 - Plail, M., Edomonds, M., Woods, A. W., barclay J., Humphreys, M. C. S., Herd, R. A., Christopher T. E.: Mafic enclaves record syn-eruptive basalt intrusion and mixing. Earth and Planetary Science Letters, 484 [2018] 30-40 doi: 10.1016/j.epsl.2017.11.033
 - Popa, R.G., Bachmann, O. and Huber, C., 2021. Explosive or effusive style of volcanic eruption determined by magma storage conditions. *Nature Geoscience*, 14(10), pp.781-786.
- $^{52}_{53}$ **260**1 542602 Poussineau, S., 2005. Dynamique des magmas andésitiques: approche expérimentale et 552603 pétrostructurale; application à la Soufrière de Guadeloupe et à la Montagne Pelée (Doctoral ⁵⁶2604 dissertation, Université d'Orléans).
- 582605 Pritchard, M.E. and Gregg, P.M., 2016. Geophysical evidence for silicic crustal melt in the continents: $\begin{smallmatrix}59\\60\end{smallmatrix}$ where, what kind, and how much? *Elements*, 12(2), pp.121-127.

- Pritchard, M.E., Biggs, J., Wauthier, C., Sansosti, E., Arnold, D.W., Delgado, F., Ebmeier, S.K., Henderson, S.T., Stephens, K., Cooper, C. and Wnuk, K., 2018. Towards coordinated regional multi-satellite InSAR volcano observations: results from the Latin America pilot project. *Journal of Applied Volcanology*, 7(1), pp.1-28.
- ⁵2611 Pyle, D.M., Barclay, J. and Armijos, M.T., 2018. The 1902–3 eruptions of the Soufrière, St Vincent: Impacts, relief and response. *Journal of Volcanology and Geothermal Research*, 356, pp.183-199.
- 82613 Rasmussen, D.J., Plank, T.A., Roman, D.C. and Zimmer, M.M., 2022. Magmatic water content controls the pre-eruptive depth of arc magmas. *Science*, *375*(6585), pp.1169-1172.
- Rea, W.J. and Baker, P.E., 1980. The geochemical characteristics and conditions of petrogenesis of the volcanic rocks of the northern Lesser Antilles—a review. *Bulletin Volcanologique*, 43(2), pp.325-336.
- Ricci, J., Quidelleur, X., Pallares, C. and Lahitte, P., 2017. High-resolution K-Ar dating of a complex magmatic system: the example of Basse-Terre Island (French West Indies). Journal of Volcanology and Geothermal Research, 345, pp.142-160.
- Robertson, R.E.A., 1992. *Volcanic hazard and risk assessment of the Soufriere volcano, St. Vincent,*West Indies (Doctoral dissertation, University of Leeds (Department of Earth Sciences)).
- Robertson, R.E.A., Cole, P., Sparks, R.S.J., Harford, C., Lejeune, A.M., McGuire, W.J., Miller, A.D., Murphy, M.D., Norton, G., Stevens, N.F. and Young, S.R., 1998. The explosive eruption of Soufrière Hills volcano, Montserrat, West Indies, 17 September, 1996. *Geophysical Research Letters*, 25(18), pp.3429-3432.

312630 322631

342632

35 36 36 37 2634

382635

³⁹₄₀2636

412637

 $^{42}_{43} 2638 \\ _{44} 2639$

⁴⁵2640

46 47 2641 48 2642

 $^{4\, 9}_{5\, 0}_{5\, 1}2643$

⁵²2645

53 54 2646

552647

562648 572649

- Robertson, R.E., 1995. An assessment of the risk from future eruptions of the Soufriere volcano of St. Vincent, West Indies. *Natural Hazards*, 11(2), pp.163-191.
 - Robertson, R.E., 2003. Making Use of Geology-the Relevance of Geology and Geological Information to the Development Process in St Vincent and the Grenadines. In St. Vincent and the Grenadines Country Conference, Kingstown, St. Vincent. May (pp. 22-24).
 - Robertson, R.E.A., Aspinall, W.P., Herd, R.A., Norton, G.E., Sparks, R.S.J. and Young, S.R. (2000): The 1995-1998 eruption of the Soufrière Hills volcano, Montserrat, W.I. *Philosophical Transactions of the Royal Society of London, Series A: Mathematical, Physical and Engineering Sciences*, Vol. 358, No 1770, pp. 1619-1637, https://doi.org/10.1098/rsta.2000.0607
 - Robson GR, Willmore PL (1955) Some heat measurements in West Indian Soufrières. Bull Volcanol 17:13-39
 - Roggensack, K., Hervig, R.L., McKnight, S.B. and Williams, S.N., 1997. Explosive basaltic volcanism from Cerro Negro volcano: influence of volatiles on eruptive style. *Science*, *277*(5332), pp.1639-1642.
 - Rojas-Agramonte, Y., Williams, I.S., Arculus, R., Kröner, A., García-Casco, A., Lázaro, C., Buhre, S., Wong, J., Geng, H., Echeverría, C.M. and Jeffries, T., 2017. Ancient xenocrystic zircon in young volcanic rocks of the southern Lesser Antilles island arc. Lithos, 290, pp.228-252.
 - Roobol, M.J. and Smith, A.L., 2004. Volcanology of Saba and St. *Eustatius, Northern Lesser Antilles.* Royal Netherlands Academy of Arts and Sciences, Amsterdam.
 - Roobol, M.J. and Smith, A.L., 1975. A comparison of the recent eruptions of Mt. Pelée, Martinique and Soufrière, St. Vincent. *Bulletin volcanologique*, *39*(2), pp.214-240.
 - Rosas-Carbajal, M., Komorowski, J-C, Nicollin, F., Gibert, D. (2016). Volcano electrical tomography unveils collapse hazard linked to hydrothermal system structure and dynamics. *Scientific Reports, Nature Publishing Group*, on line 26-07-2016, 6:28999, doi:10.1038/srep29899

- 2650 Rosenberg, C.L. and Handy, M.R., 2005. Experimental deformation of partially melted granite 12651 revisited: implications for the continental crust. Journal of metamorphic Geology, 23(1), pp.19-²2652 28.
- 42653 Rosencrantz, E. and Sclater, J.G., 1986. Depth and age in the Cayman Trough. Earth and Planetary 52654 Science Letters, 79(1-2), pp.133-144.
- 72655 Rubin, A.E., Cooper, K.M., Till, C.B., Kent, A.J., Costa, F., Bose, M., Gravley, D., Deering, C. and Cole, J., 82656 2017. Rapid cooling and cold storage in a silicic magma reservoir recorded in individual 92657 crystals. Science, 356(6343), pp.1154-1156. 10
- 112658 Ruzié, L., Moreira, M. and Crispi, O., 2012. Noble gas isotopes in hydrothermal volcanic fluids of La 122659 Soufrière volcano, Guadeloupe, Lesser Antilles arc. Chemical Geology, 304, pp.158-165.
- 13 142660 Samper, A., Quidelleur, X., Boudon, G., Le Friant, A. and Komorowski, J.C., 2008. Radiometric dating of 152661 three large volume flank collapses in the Lesser Antilles Arc. Journal of Volcanology and $^{16}2662$ *Geothermal Research*, *176*(4), pp.485-492. 17
- 182663 Samper, A., Quidelleur, X., Komorowski, J.C., Lahitte, P. and Boudon, G., 2009. Effusive history of the 192664 grande decouverte volcanic complex, southern basse-terre (guadeloupe, french west indies) from ²⁰2665 new k-ar cassignol-gillot ages. Journal of Volcanology and Geothermal Research, 187(1-2), ²¹₂₂2666 pp.117-130.
- ²³2667 Sapper K (1903) Ein Besuch von Dominica. Zentralblatt für Mineralogie, Geologie, Paleontologie 305-²⁴₂₅2668
- 262669 Scandone, R., Cashman, K.V. and Malone, S.D., 2007. Magma supply, magma ascent and the style of $^{27}_{28}2670$ volcanic eruptions. Earth and Planetary Science Letters, 253(3-4), pp.513-529.
- 29**2671** Schlaphorst, D., Kendall, J.M., Baptie, B., Latchman, J.L. and Tait, S., 2017. Gaps, tears and seismic 302672 anisotropy around the subducting slabs of the Antilles. *Tectonophysics*, 698, pp.65-78. 31
- 322673 Schlaphorst D, Melekhova E, Kendall J-M, Blundy J, Latchman JL. 2018 Probing layered arc crust in the 332674 Lesser Antilles using receiver functions. R. Soc. sci. 5: 180764. open ³⁴2675 http://dx.doi.org/10.1098/rsos.180764

372677

382678

39 40 2679

412680

⁴²2681

442682

61 62 63

- Schlaphorst, D., Harmon, N., Kendall, J. M., Rychert, C. A., Collier, J., Rietbrock, A., 2021. Variation in upper plate crustal and lithospheric mantle structure in the Greater and Lesser Antilles from tomography. Geochemistry, Geophysics, Geosystems, ambient noise 22, e2021GC009800.https://doi-org.insu.bib.cnrs.fr/10.1029/2021GC009800
- Schleicher, J.M. and Bergantz, G.W., 2017. The mechanics and temporal evolution of an open-system magmatic intrusion into a crystal-rich magma. *Journal of Petrology*, 58(6), pp.1059-1072.
- Schleicher, J.M., Bergantz, G.W., Breidenthal, R.E. and Burgisser, A., 2016. Time scales of crystal mixing in magma mushes. *Geophysical Research Letters*, 43(4), pp.1543-1550.
- $\begin{smallmatrix}45\\46\end{smallmatrix}$ 472684 Semet, M., Vatin-Pérignon, N., Vincent, P.M. and Joron, J.L., 1981. L'éruption volcanique du XVI éme ⁴⁸2685 siècle de la Soufrière de Guadeloupe. Mélanges de magmas et dynamisme éruptif. Bulletin ⁴⁹₅₀2686 PIRPSEV-CNRS, p.42.
- 512687 Shaw, H.R., 1969. Rheology of basalt in the melting range. Journal of Petrology, 10(3), pp.510-535.
- 52 532688Sheldrake, T.E., Sparks, R.S.J., Cashman, K.V., Wadge, G. and Aspinall, W.P., 2016. Similarities and 542689 differences in the historical records of lava dome-building volcanoes: Implications for 552690 understanding magmatic processes and eruption forecasting. Earth-Science Reviews, 160, ⁵⁶2691 pp.240-263.
- 582692 Shepherd J.B., Robertson RE.A., Latchman J.L. & L. Lynch (2002): Precursory activity to the 1995 $^{59}_{60}$ 2693 eruption of the Soufrière Hills Volcano, Montserrat. Beyond Walls: Multi-disciplinary Perspectives

- Montserrat Conference, the School of Continuing Studies, U.W.I., 13-14th December 2002. *Oral* Presentation. http://www.cavehill.uwi.edu/BNCCde/montserrat/conference/paperdex.html.
- Shepherd, J.B., Aspinall, W.P., Rowley, K.C., Pereira, J., Sigurdsson, H., Fiske, R.S. and Tomblin, J.F., 1979. The eruption of Soufrière volcano, St Vincent April–June 1979. *Nature*, 282(5734), pp.24-288.
- Shepherd, J.B. and Sigurdsson, H., 1982. Mechanism of the 1979 explosive eruption of Soufriere volcano, St. Vincent. *Journal of Volcanology and Geothermal Research*, *13*(1-2), pp.119-130.
- Sheppard, S., Occhipinti, S.A. and Tyler, I.M., 2003. The relationship between tectonism and composition of granitoid magmas, Yarlarweelor Gneiss Complex, Western Australia. Lithos, 66(1-22703) 2), pp.133-154.
- Sides, I.R., Edmonds, M., Maclennan, J., Swanson, D.A. and Houghton, B.F., 2014. Eruption style at Kīlauea Volcano in Hawai 'i linked to primary melt composition. *Nature Geoscience*, 7(6), pp.464-469.

24

322717

332718

402723

 $^{41}_{42}$ 2724

38 39**2722**

- 182707 Sigurdsson, H. and Carey, S.N., 1981. Marine tephrochronology and Quaternary explosive volcanism in the Lesser Antilles arc. In *Tephra studies* (pp. 255-280). Springer, Dordrecht.
- Sinton, C.W., Christie, D.M., Coombs, V.L., Nielsen, R.L. and Fisk, M.R., 1993. Near-primary melt inclusions in anorthite phenocrysts from the Galapagos Platfrom. *Earth and Planetary Science Letters*, *119*(4), pp.527-537.
- Smith, A.L., Roobol, M.J., Mattioli, G.S., Fryxell, J.E., Daly, G.E. and Fernandez, L.A., 2013. *The volcanic geology of the mid-arc Island of Dominica* (Vol. 496). Geological Society of America.
 Smith, A.L. and Roobol, M.J., 1990. Mt. Pelée, Martinique: a study of an active island-arc volcano (Vol. 496).
- Smith, A.L. and Roobol, M.J., 1990. Mt. Pelée, Martinique: a study of an active island-arc volcano (Vol. 175). Geological Society of America.
 Solano, J.M.S., Jackson, M.D., Sparks, R.S.J., Blundy, J.D. and Annen, C., 2012. Melt segregation in deep
 - Solano, J.M.S., Jackson, M.D., Sparks, R.S.J., Blundy, J.D. and Annen, C., 2012. Melt segregation in deep crustal hot zones: a mechanism for chemical differentiation, crustal assimilation and the formation of evolved magmas. *Journal of Petrology*, *53*(10), pp.1999-2026.
- Solaro, C., Balcone-Boissard, H., Morgan, D.J., Boudon, G., Martel, C. and Ostorero, L., 2020. A system dynamics approach to understanding the deep magma plumbing system beneath Dominica (Lesser Antilles). *Frontiers in Earth Science*, 8.
 - Solaro, C., Martel, C., Champallier, R., Boudon, G., Balcone-Boissard, H. and Pichavant, M., 2019. Petrological and experimental constraints on magma storage for large pumiceous eruptions in Dominica island (Lesser Antilles). *Bulletin of Volcanology*, 81(9), pp.1-22.
- 432725 Sparks, R.S.J., 1978. The dynamics of bubble formation and growth in magmas: a review and analysis. J. Volcanol. Geotherm. Res. 3, 1–37. https://doi.org/10.1016/0377-0273 (78)90002-1. 442726
- Sparks, R.S.J., 1997. Causes and consequences of pressurisation in lava dome eruptions. *Earth and Planetary Science Letters*, *150*(3-4), pp.177-189.

 Sparks, R.S.J., Young, S.R., Barclay, J., Calder, E.S., Cole, P., Darroux, B., Davies, M.A., Druitt, T.H.,
- Sparks, R.S.J., Young, S.R., Barclay, J., Calder, E.S., Cole, P., Darroux, B., Davies, M.A., Druitt, T.H.,
 Harford, C., Herd, R. and James, M., 1998. Magma production and growth of the lava dome of
 the Soufriere Hills Volcano, Montserrat, West Indies: November 1995 to December
 1997. *Geophysical Research Letters*, 25(18), pp.3421-3424
- Sparks, R.S.J., Barclay, J., Calder, E.S., Herd, R.A., Komorowski, J-C., Norton, G.E., Ritchie, L., Voight, B., Woods, A.W., 2002. Generation of a debris avalanche and violent pyroclastic density current: the Boxing Day eruption of 26 December 1997 at the Soufrière Hills Volcano, Montserrat. In: T.H. Druitt, B.P. Kokelaar (Eds), The eruption of Soufrière Hills Volcano, Montserrat, from 1995 to 1999, *Geological Society, London, Memoirs, 21, 409---434*

- 2738 Sparks, R.S.J., Young, S.R. (2002) The eruption of Soufrière Hills Volcano, Montserrat (1995-1998). In: 12739 DRUITT, T. H. & KOKELAAR, B. P. (eds) The Eruption of Soufriere Hills Volcano, Montserrat, 1995 to 1999. Geological Society, London, Memoirs, pp. 45-70
- Sparks, R.S.J., Annen, C., Blundy, J.D., Cashman, K.V., Rust, A.C. and Jackson, M.D., 2019. Formation and dynamics of magma reservoirs. *Philosophical Transactions of the Royal society A, 377*(2139), p.20180019.
- Sparks, R.S.J. and Cashman, K.V., 2017. Dynamic magma systems: implications for forecasting volcanic activity. *Elements*, *13*(1), pp.35-40.
- Sparks, S.R., Sigurdsson, H. and Wilson, L., 1977. Magma mixing: a mechanism for triggering acid explosive eruptions. *Nature*, *267*, pp.315-318.
- Spiegelman, M., Kelemen, P.B. and Aharonov, E., 2001. Causes and consequences of flow organization during melt transport: The reaction infiltration instability in compactible media. *Journal of Geophysical Research: Solid Earth*, 106(B2), pp.2061-2077.
- Stamper, C.C., Blundy, J.D., Arculus, R.J. and Melekhova, E., 2014. Petrology of plutonic xenoliths and volcanic rocks from Grenada, Lesser Antilles. *Journal of Petrology*, *55*(7), pp.1353-1387.
- Steele-Macinnis, M., Esposito, R. and Bodnar, R.J., 2011. Thermodynamic model for the effect of post-entrapment crystallization on the H2O–CO2 systematics of vapor-saturated, silicate melt inclusions. *Journal of Petrology*, *52*(12), pp.2461-2482.
- 252756 Stinton, A.J., Cole, P.D., Stewart, R.C., Odbert, H.M. and Smith, P., 2014. The 11 February 2010 partial dome collapse at Soufriere Hills volcano, Montserrat. *Geological Society, London, Memoirs*, *39*(1), pp.133-152.

442770

452771 462772

62 63

- Symithe, S., E. Calais, J. B. de Chabalier, R. Robertson, and M. Higgins (2015), Current block motions and strain accumulation on active faults in the Caribbean, J. Geophys. Res. Solid Earth, 120, doi:10.1002/2014JB011779
- Tamburello, G., Moune, S., Allard, P., Venugopal, S., Robert, V., Rosas-Carbajal, M., ... & Moretti, R. (2019). Spatio-temporal relationships between fumarolic activity, hydrothermal fluid circulation and geophysical signals at an arc volcano in degassing unrest: La Soufrière of Guadeloupe (French West Indies). *Geosciences*, *9*(11), 480.
- Tanguy, J.C., 1994. The 1902–1905 eruptions of Montagne Pelée, Martinique: anatomy and retrospection. *Journal of volcanology and geothermal research*, 60(2), pp.87-107.
- Tanguy, J.C., 2004. Rapid dome growth at Montagne Pelée during the early stages of the 1902–1905 eruption: A reconstruction from Lacroix's data. Bulletin of Volcanology, 66(7), pp.615-621.
 - Thirlwall, M.F. and Graham, A.M., 1984. Evolution of high-Ca, high-Sr C-series basalts from Grenada, Lesser Antilles: the effects of intra-crustal contamination. *Journal of the Geological Society*, 141(3), pp.427-445.
- Thirlwall, M.F., Graham, A.M., Arculus, R.J., Harmon, R.S. and Macpherson, C.G., 1996. Resolution of the effects of crustal assimilation, sediment subduction, and fluid transport in island arc magmas: PbSrNdO isotope geochemistry of Grenada, Lesser Antilles. *Geochimica et Cosmochimica Acta*, 60(23), pp.4785-4810.
- Thirlwall, M.F., Smith, T.E., Graham, A.M., Theodorou, N., Hollings, P., Davidson, J.P. and Arculus, R.J., 1994. High field strength element anomalies in arc lavas: source or process?. Journal of Petrology, 35(3), pp.819-838.
- Tollan, P.M.E., Bindeman, I. and Blundy, J.D., 2012. Cumulate xenoliths from St. Vincent, Lesser Antilles Island Arc: a window into upper crustal differentiation of mantle-derived basalts. *Contributions to Mineralogy and Petrology*, *163*(2), pp.189-208.

- Toothill, J., Williams, C.A., Macdonald, R., Turner, S.P., Rogers, N.W., Hawkesworth, C.J., Jerram, D.A., Ottley, C.J. and Tindle, A.G., 2007. A complex petrogenesis for an arc magmatic suite, St Kitts, Lesser Antilles. *Journal of Petrology*, *48*(1), pp.3-42.
- Touboul, M., Bourdon, B., Villemant, B., Boudon, G., Joron, J.-L. (2007). 238U–230Th–226Ra disequilibria in andesitic lavas of the last magmatic eruption of Guadeloupe Soufrièrre, French Antilles: processes and timescales of differentiation. Chemical Geology 246, 181–206.
- Troll, V.R., Deegan, F.M., Jolis, E.M., Harris, C., Chadwick, J.P., Gertisser, R., Schwarzkopf, L.M., Borisova, A.Y., Bindeman, I.N., Sumarti, S. and Preece, K., 2013. Magmatic differentiation processes at Merapi Volcano: inclusion petrology and oxygen isotopes. *Journal of Volcanology and Geothermal Research*, 261, pp.38-49.
 - University of the West Indies, Seismic Research Centre, Scientific Updates, 2020-21.

 $^{13}_{14}2793$

192797

²⁰2798

222799

 $^{23}_{24}2800$

252801

262802

272803

²⁸₂₉2804

302805

312806

³²₃₃2807

342808

352809

 $\begin{smallmatrix} 36\\37 2810\end{smallmatrix}$

382811

 $^{39}_{40}2812$

412813

422814

432815

462817

 $\frac{47}{2}2818$

48 49 2819

502820

512821 522822 532822

542823

64 65

 $\begin{smallmatrix} 4\,4\\4\,5\,2816\end{smallmatrix}$

- van Keken, P. E., Hacker, B. R., Syracuse, E. M. & Abers, G. A. Subduction factory: 4. Depth-dependent flux of H2O from subducting slabs worldwide. J. Geophys. Res. 116, B01401 (2011).
 - van Rijsingen, E. M., Calais, E., Jolivet, R., J.-B. de Chabalier, Jara, J., Symlithe, S., Robertson, R., Ryan, G.A. (2020) Inferring interseismic coupling along the Lesser Antilles arc: A Bayesian approach." Journal of Geophysical Research: Solid Earth 126.2: e2020JB020677
 - Van Soest, M.C., 2000. Sediment Subduction and Crustal Contamination in the Lesser Antilles Island Arc: The geochemical and isotopic Imprints on Recent Lavas and Geothermal Fluids.
 - Venugopal, S., Schiavi, F., Moune, S., Bolfan-Casanova, N., Druitt, T. and Williams-Jones, G., 2020. Melt inclusion vapour bubbles: the hidden reservoir for major and volatile elements. *Scientific Reports*, *10*(1), pp.1-14.
 - Vidal, C.M., Komorowski, J.C., Métrich, N., Pratomo, I., Kartadinata, N., Prambada, O., Michel, A., Carazzo, G., Lavigne, F., Rodysill, J. and Fontijn, K., 2015. Dynamics of the major plinian eruption of Samalas in 1257 AD (Lombok, Indonesia). *Bulletin of Volcanology*, 77(9), pp.1-24.
 - Vidal, P., Le Guen de Kerneizon, M., Maury, R.C., Dupre, B. and White, W.M., 1991. Large role of sediments in the genesis of some Lesser Antilles andesites and dacites (Soufriere, St. Lucia); isotopic constraints. *Bulletin de la Société géologique de France*, 162(6), pp.993-1002.
 - Villemant, B. and Boudon, G., 1998. Transition from dome-forming to plinian eruptive styles controlled by H2O and Cl degassing. *Nature*, *392*(6671), pp.65-69.
 - Villemant, B., Hammouya, G., Michel, A., Semet, M.P., Komorowski, J.C., Boudon, G. and Cheminée, J.L., 2005. The memory of volcanic waters: shallow magma degassing revealed by halogen monitoring in thermal springs of La Soufrière volcano (Guadeloupe, Lesser Antilles). *Earth and Planetary Science Letters*, 237(3-4), pp.710-728.
 - Villemant, B., Komorowski, J.C., Dessert, C., Michel, A., Crispi, O., Hammouya, G., Beauducel, F. and De Chabalier, J.B., 2014. Evidence for a new shallow magma intrusion at La Soufrière of Guadeloupe (Lesser Antilles): insights from long-term geochemical monitoring of halogen-rich hydrothermal fluids. *Journal of Volcanology and Geothermal Research*, 285, pp.247-277.
 - Voight, B., Komorowski, J.C., Norton, G.E., Belousov, A.B., Belousova, M., Boudon, G., Francis, P.W., Franz, W., Heinrich, P., Sparks, R.S.J. and Young, S.R., 2002. The 26 December (Boxing Day) 1997 sector collapse and debris avalanche at Soufriere Hills volcano, Montserrat. *Geological Society, London, Memoirs*, 21(1), pp.363-407.
- Voight, B., Hoblitt, R.P., Clarke, A.B., Lockhart, A.B., Miller, A., Lynch, L. and McMahon, J., 1998.
 Remarkable cyclic ground deformation monitored in real-time on Montserrat, and its use in eruption forecasting. *Geophysical Research Letters*, *25*(18), pp.3405-3408Voight et al., 2010b

- 2827 Wadge, G., 1984. Comparison of volcanic production rates and subduction rates in the Lesser Antilles 12828 and Central America. Geology, 12(9), pp.555-558.
- ² 3**2829** Wadge, G. and Shepherd, J.B., 1984. Segmentation of the Lesser Antilles subduction zone. Earth and 42830 Planetary Science Letters, 71(2), pp.297-304.
- $^{5}_{6}2831$ Wadge, G., 1986. The dykes and structural setting of the volcanic front in the Lesser Antilles island 72832 arc. Bulletin of Volcanology, 48(6), pp.349-372.
- ⁸₉2833 Wadge, G., Voight, B., Sparks, R. S. J., Cole, P.D., Loughlin, S.C., Robertson, R. E. A. 2014 Chapter 1: An 102834 overview of the eruption of Soufrière Hills Volcano, Montserrat from 2000 to 2010. In: Wadge, 112835 G., Robertson, R. E. A. & Voight, B. (eds) 2014. The Eruption of Soufrière Hills Volcano, Montserrat 122836 2000 to 2010. Geological Society, London, Memoirs, 1-39. $^{13}_{14}2837$ http://dx.doi.org/10.1144/M39.1
- 152838 Wallace, P.J., Kamenetsky, V.S. and Cervantes, P., 2015. Melt inclusion CO2 contents, pressures of 162839 olivine crystallization, and the problem of shrinkage bubbles. American Mineralogist, 100(4), ¹⁷₁₈2840 pp.787-794.
- 192841 Walowski, K.J., Wallace, P.J., Clynne, M.A., Rasmussen, D.J. and Weis, D., 2016. Slab melting and $^{20}2842$ magma formation beneath the southern Cascade arc. Earth and Planetary Science Letters, 446, ²¹₂₂2843 pp.100-112.
- 232844 Ward, K.M., Porter, R.C., Zandt, G., Beck, S.L., Wagner, L.S., Minaya, E. and Tavera, H., 2013. Ambient ²⁴₂2845 noise tomography across the Central Andes. Geophysical Journal International, 194(3), pp.1559-25 26 28 46 1573.
- ²⁷2847 Westercamp, D. and Traineau, H., 1983. The past 5,000 years of volcanic activity at Mt. Pelée ²⁸2848 Martinique (FWI): Implications for assessment of volcanic hazards. Journal of Volcanology and ²⁹₃₀2849 Geothermal Research, 17(1-4), pp.159-185.
- 312850 Westercamp, D., Tazieff, H., 1980. Martinique, Guadeloupe, Saint-Martin, La Désirade. Masson, 32 33 2851 Paris. 135 pp.

35 36 36 37 2854

382855

422858

43²⁸⁵⁸44²⁸⁵⁹

452860

46 47 2861

482862

49 50 2863 51 2864

⁵²2865

53 54 2866 55 2867

⁵⁶2868

57 58 2869

592870

- White, W., Copeland, P., Gravatt, D.R. and Devine, J.D., 2017. Geochemistry and geochronology of Grenada and Union islands, Lesser Antilles: The case for mixing between two magma series generated from distinct sources. *Geosphere*, 13(5), pp.1359-1391.
- White, R., & McCausland, W. (2016). Volcano-tectonic earthquakes: A new tool for estimating 39 40 2856 41 2857 intrusive volumes and forecasting eruptions. Journal of Volcanology and Geothermal Research, 309, 139-155.
 - Wilson, A.M. and Russell, J.K., 2020. Glacial pumping of a magma-charged lithosphere: A model for glaciovolcanic causality in magmatic arcs. Earth and Planetary Science Letters, 548, p.116500.
 - Woods, A.W., Koyaguchi, T., 1994. Transitions between explosive and effusive eruptions of silicic magmas. Nature 370, 641-644. https://doi.org/10.1038/370641a0.
 - Woodland, S.J., Pearson, D.G. and Thirlwall, M.F., 2002. A platinum group element and Re-Os isotope investigation of siderophile element recycling in subduction zones: comparison of Grenada, Lesser Antilles Arc, and the Izu–Bonin Arc. Journal of Petrology, 43(1), pp.171-198.
 - Wright, J.V., Roobol, M.J., Smith, A.L., Sparks, R.S.J., Brazier, S.A., Rose, W.I. and Sigurdsson, H., 1984. Late quaternary explosive silicic volcanism on St Lucia, West Indies. Geological Magazine, 121(1), pp.1-15.
 - Young, S., Voight, B., Barclay, J., Herd, R.A., Komorowski, J-C., Miller, A.D., Sparks, R.S.J., Stewart, R.C. (2002) Hazard implications of small-scale edifice instability and sector collapse: a case history from Soufriere Hills volcano, Montserrat. In: T.H. Druitt, B.P. Kokelaar (Eds), The eruption of

Soufrière Hills Volcano, Montserrat, from 1995 to 1999, Geological Society, London, Memoirs, 21, 349-361 2_3 2873 Zimanowski, B., Büttner, R., Dellino, P., White, J.D. and Wohletz, K.H., 2015. Magma-water interaction and phreatomagmatic fragmentation. In The encyclopedia of volcanoes (pp. 473-484). Academic Press. Ziberna, L., Green, E.C. and Blundy, J.D., 2017. Multiple-reaction geobarometry for olivine-bearing igneous rocks. American Mineralogist: Journal of Earth and Planetary Materials, 102(12), pp.2349-2366. Zlotnicki, J., Boudon, G. and Le Mouël, J.L., 1992. The volcanic activity of La Soufrière of Guadeloupe (Lesser Antilles): structural and tectonic implications. Journal of volcanology and geothermal $^{13}_{14}2881$ research, 49(1-2), pp.91-104.

<u>Diverse Magma Storage and Major and Volatile Magma Composition: What are the implications</u> on the Eruptive Style Across a Volcanic Arc? An Example of the Lesser Antilles Arc.

A. Metcalfe^{1*}, S. Moune^{1,2,3}, J-C. Komorowski¹, R. Robertson⁴, TE. Christopher^{4,5}, EP. Joseph⁴, R. Moretti^{1,3}₂-**

- ¹Université Paris Cité, Institut de physique du globe de Paris, CNRS UMR 7154, F-75005 Paris, France
- ²Laboratoire Magmas et Volcans, OPGC, Clermont-Ferrand, CNRS UMR 6524, France
- ³ Observatoire volcanologique et sismologique de Guadeloupe, Institut de physique du globe de Paris, 97113 Gourbeyre, France, Eastern Caribbean
- ⁴Seismic Research Centre, University of the West Indies, St Augustine, Trinidad and Tobago, Eastern Caribbean
- ⁴Montserrat Volcano Observatory, Flemmings, Montserrat, eastern Caribbean
- *Now at: ²Laboratoire Magmas et Volcans, OPGC, Clermont-Ferrand, CNRS UMR 6524, France
- 🏥 Now at: Università della Campania "Luigi Vanvitelli", Dipartimento di Ingegneria, Via Roma 29, 81031 Aversa (CE), Italy

Corresponding Author: A. Metcalfe (abigail.metcalfe@uca.fr)

Key Words: Lesser Antilles; Geochemistry; Magma Storage; Eruption Style; Arc Volcanism; Melt Inclusions; Magma Mush, Volcanic Unrest, Volcanic Eruption

Abstract

Understanding variations in eruptive style and defining the processes and controls on different eruption styles is particularly important at arc volcanoes. This is due to the range of eruption styles which vary from phreatic behaviour to effusive magma extrusion and large explosive Plinian eruptions. Such eruptions can have wide-ranging and long-term impacts on vulnerable communities living near volcanoes. Magma storage and chemistry are key to understanding the origins of such variations along-arc. The Lesser Antilles Arc provides a perfect setting to investigate magma storage, magma composition and eruptive style variations associated with arc volcanism. This arc is comprised of eleven volcanically active islands. Since 1900, there have been 24 eruptions. Many eruptions have resulted in thousands of deaths, large scale and long-term displacements and severe economic impacts, which have had profound impacts on the people living in this region. Through this review we highlight the variations observed in magma storage, which is described as a vertically extensive trans crustal mush system. We hypothesise that across the arc there are generally three levels of the mush storage system. First, a deep system at 25 km (ca. >400 MPa). This system is poorly constrained and

Formatted: Font: +Body (Calibri), 11 pt

Formatted: Font: +Body (Calibri), 11 pt, Superscript

Formatted: Font: +Body (Calibri), 11 pt

Formatted: Font: +Body (Calibri), 11 pt, Bold, French

(France), Superscript

Formatted: Font: +Body (Calibri), 11 pt

> contains the most primitive magmas which fractionate to produce magmas which ascend into the second mid-crustal system at 10 – 18 km (ca. 3200 - 400 MPa). The mid-crust stores basalt to basaltic andesite which supplies and remobilises the third and last shallow system at <10 km (ca. <200 MPa) which hosts evolved dacitic - rhyolitic magmas. This is the most well-defined part of the magma system and is the region supplying eruptions. The remobilisation of the shallow system and the production of eruptible magma can result in eruption, with magma composition considered a first order control on eruption style. This is observed with the northern and central arcs, which produce evolved compositions, large explosive and dome-forming eruptions, with associated hazards. Magmatic productivity compositional variation and variation in magma storage depth is controlled by the distribution of subducted serpentine. This is particularly important to consider in the central arc which has the highest magma productivity and evolved magmas stored at shallow depths. These magmas are likely to erupt explosively in the near future, given the unrest observed at many systems in the central arc. Despite the fact that advancements in science, technology and our understanding of volcanoes in the arc undoubtedly prevented large numbers of casualties in the late 20th and 21st centuries, large evacuations of people remain unavoidable. In some cases, evacuation becomes long term displacement and results in major socio-economic impacts. This highlights the need for future crises to be effectively managed so as to limit the socio-economic impacts and maintain the relationship between scientists, authorities and the population.

1 Introduction

Arc volcanism is often considered as one of the most hazardous types of volcanism due to the range of eruption styles observed (e.g., Roobol and Smith, 1989; Brown et al., 2017). This variability makes it difficult to define the processes, timescales and controls on eruptions and resulting hazards. Understanding the drivers of changes in eruptive style is particularly important, as eruption style dictates many of the hazards presented by a volcano (e.g., Komoroswki et al., 2005; Lindsay et al., 2005; Cassidy et al., 2018). Eruptions at arc volcanoes range from phreatic behaviour (generated in the hydrothermal system and not resulting in magma extrusion, e.g., Kilgour et al., 2019) to effusive eruptions in the form of lava domes and spines (e.g., Sheldrake et al., 2016), to explosive behaviour ranging from small vulcanian eruptions (e.g., Druitt et al., 2002) to large Plinian eruptions (e.g., Vidal et al., 2015). There are multiple ways to generate an eruption and processes are unlikely to occur in isolation (Villemant and Boudon, 1998; Di Genova et al., 2017; Cassidy et al., 2018; Popa et al., 2021). For magmatic eruptions, many mechanisms involve recharge of the system by magma from depth and for explosive eruptions the supersaturation of volatiles in the magma and an increase in overpressure, which exert a control on the flow rate into the conduit (e.g., Burnham, 1975).

Formatted: Font: +Body (Calibri), 11 pt

Volcanoes are not limited to one eruption style and there are transitions in eruption style that are observed at arc volcanoes within the same eruption (e.g., effusive to explosive and vice-versa; e.g., Komorowski et al., 2008; Legendre, 2012; Boudon and Balcone-Boissard, 2021; Joseph et al., 2022) and across several eruptions with an observed repose period (Cassidy et al., 2018). Magma composition is often considered a first order control on eruption style (e.g., Sides et al., 2014; Firth et al., 2016). An explosive eruption is the result of brittle failure of a melt phase when the volume fraction of exsolved volatiles is sufficiently large (Sparks, 1978; Woods and Koyaguchi, 1994; Carr et al., 2020), when the strain rate is sufficiently high (Papale, 1999; Gonnermann and Manga, 2003), or when bubble overpressure exceeds a critical value (Zhang, 1999). Variations in eruption style therefore relate to the ability of that system to dissipate increasing pressure through degassing (Woods and Koyaguchi, 1994; Melnik and Sparks, 2002; Ruprecht and Bachmann, 2010; Kozono and Koyaguchi, 2012). Such variations are often linked to processes occurring in the magma storage system including magma mixing and magma recharge (Sparks et al., 1977; Murphy et al., 2000; Plail et al., 2018). However, recent studies also stress the importance of processes occurring external to the magmatic system (e.g., Hlinka et al., 2021; Metcalfe et al., 2022).

In recent years the effects of bottom-up vs top-down vs external forces has been shown to play an important role in transitions in the eruptive style, both during a single eruption and across multiple eruptions (e.g., Jaupart and Allègre, 1991; Sparks, 1997; Melnik and Sparks, 1999; Cassidy et al., 2018; Bernard and Bouvet de Maisonneuve, 2020; Hlinka et al., 2021; Metcalfe et al., 2022). Bottom-up controls drive an eruption through changes in the magma storage system. In comparison, top-down controls result from changes in the uppermost plumbing system affecting the late-stage decompression path of the magma that proceed downward. Another important control on eruption style and eruption style transition is caused by external effects such as: flank or dome collapse (Alidibirov and Dingwell, 1996); assimilation of external materials (Deegan et al., 2010; Troll et al., 2012); and external water interacting with magma (Shepherd & Sigurdsson, 1982; Zimanowski et al., 2015). A change in morphology of the volcanic edifice can also impact crater morphology and result in changes to the volcanic hazards produced (e.g., the generation of pyroclastic density currents at Soufriere St Vincent; e.g., Cole et al., 2019).

Another important consideration is how the magma is stored at depth, which can vary depending on, for example, the melt proportion, geometry, temperature and compositions (e.g., Cashman et al., 2017). A now widely accepted interpretation of the magma storage zones in arc volcanoes is that magma is stored in a mush system. Mush systems are formed from repeated intrusions of melt from depth and are composed of an interlocking framework of crystals with the presence of melt, containing dissolved volatiles, distributed in varying volumetric proportions within the network of

crystals (e.g., Humphreys et al., 2006; Cashman and Blundy, 2013; Cashman and Sparks, 2013; Cooper and Kent, 2014; Christopher et al., 2015; Edmonds et al., 2016). The crystalline parts of the mush system are deformable, meaning melt and fluid can be segregated within the mush system (Mckenzie 1984; Solano et al 2012; Connolly et al., 2015; Spiegleman et al., 2001), with the strength of the framework increasing as melt fraction decreases (Marsh, 1981; Rosenberg and Handy, 2005).

Accophysical methods identify laterally and vertically elongated low-velocity zones with <10% melt more consistent with a crystal mush system (Koulakov et al., 2013; Ward et al., 2013; Sinton, 1992; Lees, 2007; Farrell et al., 2014; Huang et al., 2015; Kiser et al., 2016; Pritchard and Gregg, 2016; Pritchard et al., 2018; Cordell et al., 2018). A magma mush can exist at a lower temperature due to the close crystal contacts and the high viscosity which prevents convection and thereby limits most heat lost through conduction (Balmforth and Rust, 2009; Dufek et al 2010; Blundy and Annen, 2016). The heat loss prevents large volumes of eruptible magma from forming but allows the mush system to be maintained over long periods of time (Blundy and Annen, 2016; Cashman et al., 2017; Karakas et al., 2017; Glazner, 2021). Periodic injections of recharge magma have also been shown by numerical models to be sufficiently high or long enough to maintain some eruptible melt within a crystal mush (Huber et al., 2012; Annen et al., 2015; Cooper, 2017). Long-lived, trans-crustal mush systems are consistent with many of the features of arc volcanoes and the long-lived volcanic activity observed in the arc (e.g., Balcone-Boissard et al., 2018; Metcalfe et al., 2022; Higgins et al., 2022).

The transition from crystal mush to an eruptible magma occurs over a narrow crystal content (Shaw, 1969; Caricchi et al., 2007; Costa et al 2009; Burgisser and Bergantz, 2011; Sparks et al., 2019). The energy required to remobilize a crystal mush depends on the initial melt content; mushes with a higher initial melt content requirie less energy to remobilise (Bachmann and Bergantz, 2006; Bergantz et al., 2017; Sparks et al., 2019). Magma recharge and addition of volatiles are considered the main drivers of remobilization (Scandone et al., 2007; Costa et al., 2009; Mader et al., 2013; Rubin et al., 2017; Cooper and Kent, 2014; Sparks and Cashman, 2017; Jackson et al 2018). There are several hypotheses on how a mush is remobilised. Many models involve a reduction in crystallinity through, for example, reactive melt flow (Jackson et al., 2018) and the growth of a buoyant mobile layer (Burgisser and Bergantz, 2011). This increases the melt fraction and leads to remobilization of the cold mush system through overturn or unzipping of the mush system (Burgisser and Bergantz, 2011; Bergantz et al., 2015, 2017; Schleicher et al., 2016; Schleicher and Bergantz 2017; Carrara et al., 2019) The different proposed mechanisms of remobilisation indicate that this is a complex process and may involve a combination of mechanisms.

The Lesser Antilles Arc (LAA) is a good example of an active island arc, with a range of eruption styles recorded and a wealth of geochemical data available, making it an excellent arc to investigate links

Formatted: Font: +Body (Calibri), 11 pt

between magma storage, magma composition and the eruptive style. Few petrologic studies investigate the arc as a whole (e.g., Cooper et al, 2020; Melekohova et al., 2019), instead choosing to focus on individual islands and magmatic systems. This has resulted in a significant amount of data available for the LAA, which has expanded greatly in the last few years (e.g., VOILA project; Goes et al., 2019). Here, we provide a review of the available LAA data, focusing on the geochemistry, magma storage and eruptive style, adding to the reviews already available from Macdonald et al. (2000) (geochemistry), Lindsay et al. (2005) (volcanic hazard atlas) and Smith et al. (2013) (geological and tectonic setting).

2 The Lesser Antilles Arc

The Lesser Antilles Arc is an active volcanic arc in the Caribbean, which spans 850 km from Saba in the north to Grenada in the south (Fig 1). The active arc is made up of eleven main volcanic islands, an archipelago of nineteen smaller islands (the Grenadines) with a total of twenty-one volcanoes active in the Holocene, including a submarine volcano. The LAA is formed due to subduction of the American plate beneath the Caribbean plate at a rate of approximately 1.0 - 2.4 cm/yr (Macdonald and Holcombe, 1978; McCann and Sykes, 1984; Rosencrantz and Sclater, 1986; Jarrard, 1986; Deng and Sykes, 1995; Dixon et al., 1998; DeMets et al., 2000; Jarrad, 2003; Feuillet et al., 2011; Symithe et al., 2015). This slow subduction rate results in low magma production rates in comparison to other subduction zones. Wadge (1984) reports a magma production rate of 5 km³ Ma⁻¹ km⁻¹ for the past 300 years in the LAA. In comparison, the Central American arc has a magma production rate of 62 km³ Ma⁻¹ km⁻¹ for the past 300 years (Wadge, 1984).

To the north of Martinique, the arc bifurcates into an inactive eastern limb and an active western limb (Schlaphorst et al., 2018). The older eastern arc is composed of several islands which are now covered in a carbonate platform – the Limestone Caribbees, which experienced active volcanism from the Eocene to the mid-Oligocene. Activity on the arc has migrated westward forming the western arc, which has been active since 20 Ma (Early Miocene to present (Fig 1); Westercamp and Tazieff, 1980). Pleistocene to recent volcanism has occurred in narrow 10 km wide zones which are split into three segments: the Northern Arc (Saba to Montserrat), the Central Arc (Guadeloupe to Martinique) and the Southern Arc (St Lucia to Grenada (Sigurdsson and Carey, 1981; Wadge and Shepherd, 1984; Fig 1).

Each island has at least one active volcanic complex except for Dominica, which has nine potentially active volcanoes (e.g., Brown et al., 2015; Leone et al., 2019; Fig 1) and Guadeloupe which has two active volcanoes (Komorowski et al., 2005; Komorowski et al., 2022). Eruptions range from small phreatic to effusive dome forming (ca. $9 - 47 \times 10^6 \,\mathrm{m}^3$; e.g., Shepard and Sigurdsson, 1982; Loughlin

et al., 2010; Martel, 2012) to large explosive eruptions (VEI 2 – 6; Legendre, 2012; Howe et al., 2014; Palmer et al., 2016; Carazzo et al., 2020; Joseph et al., 2022). The twenty-three eruptions that have occurred in the LAA since 1900 provide examples of how devastating an eruption in the LAA can be (Table 1). Recent eruptions have resulted in thousands of deaths (e.g., 29,800 at Montagne Pelée in 1902 (Lacroix, 1904); 1350 at La Soufrière St Vincent in 1902 (Brown et al., 2017; Pyle et al., 2018; Table 1), the short and long-term displacement of thousands more (e.g., La Soufrière de Guadeloupe, 1976; Soufrière Hills Volcano, Montserrat, 1995; Soufrière St. Vincent, 2021 (Lepointe, 1999; Komorowski et al., 2005; Feuillard, 2011; Joseph et al., 2022); Table 1) and long-lasting economic impacts (e.g., La Soufrière de Guadeloupe, 1976; Soufrière Hills, Montserrat, 1995-present; Lepointe, 1999; Blérald, 1986; Kokelaar, 2002), all of which have profound impacts on the lives and livelihoods of people in the LAA. Approximately one million people are threatened by the direct effect of volcanic activity in the Lesser Antilles, and related phenomena threaten approximately two and a half million people (Lindsay et al., 2005a; Leone et al., 2019).

There are notable variations in geochemistry, volcanic activity, crustal structure and seismicity observed along the LAA, including variations (Boynton et al., 1979; Macdonald et al., 2000, Melekhova et al., 2019; Hayes et al., 2014; Schlaphorst et al., 2018; 2021; Cooper et al., 2020). An example of this is the variation in Wadati-Benioff zone dip, which diverges from $50^{\circ}-60^{\circ}$ in the Northern Arc to subvertical in the Southern Arc (e.g., Wadge and Shepard, 1984; Schlaphorst et al., 2018). In the Central Arc the slab dips at ca. 20° until 50 km depth where it increases to 45° – 55° (Paulatto et al., 2017). Systematic variations in crustal thickness are observed along the Lesser Antilles Arc, with a greater crustal thickness observed in the Northern and Central arcs. North of Martinique crustal thickness is estimated between 30 – 37 km (Arnaiz-Rodrígues et al., 2016; Melekhova et al., 2019; Schlaphorst et al., 2021). South of Martinique the crust thins with crustal thickness estimated between 20 - 30 km (Arnaiz-Rodrígues et al., 2016; Melekhova et al., 2019; Schlaphorst et al., 2021). The range of crustal thickness (20 – 37 km) is considered to relate to long-term variations in magma productivity (Melekova et al., 2019; Cooper et al., 2020). Another contributing factor to the variation in magma production is the shift of the Marathon-Mercurius fracture zone from St Kitts (Northern Arc) to Dominica (Central Arc), which is reflected in the greater crustal thickness in the Northern Arc (Paulatto et al., 2017; Bie et al 2019; Cooper et al., 2020; Bie et al 2022).

Two crustal layers are observed using seismic discontinuities (Boynton et al., 1979). The first discontinuity is the upper crust, which extends to a variable depth of 2 -30 km along the arc and is a plutonic igneous layer (Wadge, 1986; Schlaphorst et al., 2018). Below this is a layer of dense mafic igneous rocks including cumulates directly overlying the mantle (the Moho), estimated between 30 - 60 km depth (e.g., Boynton et al., 1979; Christeson et al., 2008; Kopp et al., 2011; Laigle et al., 2013;

Arnaiz-Rodrígues et al., 2016; Schlaphorst et al., 2021). Both discontinuities are found at greater depths in the northern part of the arc, with the along arc variation in the discontinuities being unusually strong (Schlaphorst et al., 2018). The strong variation in the nature of the discontinuities results from variation in melt generation and differentiation (Schlaphorst et al., 2018).

Variations in upper plate mantle seismic velocities are also observed, seismicity is shown to be closely related to hydration and dehydration processes and are controlled by thermal structure, composition and state of stress (Paulatto et al., 2017; Ezenwaka et al., 2022). Three main phases of dehydration occur in the Atlantic slab: (1) $5-20~\rm km$ - compaction and draining of pore fluids from the sediments; (2) $40-100~\rm km$ - chemical dehydration of the crust; (3) $120-160~\rm km$ lithospheric mantle deserpentinization (van Keken et al., 2011; Paulatto et al., 2017). Notably slower seismic velocities are observed below Guadeloupe, Dominica and Martinique where thicker crust occurs and is bound by two major fracture zones to the north (Paulatto et al., 2017; Cooper et al., 2020; Harmon et al., 2019; Schlaphorst et al., 2021). The anomalies are thought to be related to either the upwelling of hot mantle material or partial melt and fluids. A high δ^{11} B anomaly is also observed in the Guadeloupe and Dominica melt inclusions thought to be related to dewatering of serpentinised oceanic crust, occurring close to the fracture zone to the north of the Central Arc (Cooper et al., 2020). Alternatively, the curvature of the arc (e.g., Harris et al., 2018; Schlaphorst et al., 2017), ponding of melt and resulting redistribution of fluids (Ha et al., 2020) or along-strike variability in the subducted plate morphology could also account for the velocity anomalies observed.

3 Magma Composition and Magma Storage Across the Lesser Antilles Arc

A crystal mush is often described to be vertically extensive and consist of melt-rich lenses and solid crystals (Cashman and Blundy, 2013; Cashman and Sparks, 2013; Cashman et al., 2017; Blundy et al., 2019). The mush exists under sub-solidus conditions for long timescales before remobilisation (e.g., Bachmann and Bergantz, 2006; Bergantz et al., 2015; Burgisser and Bergantz, 2011; Parmigiani et al., 2014). The chemical and dynamic features of magmatic systems of the LAA volcanoes can be explained by the model of a transcrustal, vertically (and often laterally) extensive mush system as described by Cashman et al. (2017).

Conditions of the mush system are calculated through: [1] Melt inclusion volatile contents which are converted into minimum entrapment pressures (e.g., Balcone-Boissard et al., 2018; Pichavant et al., 2018; Camejo-Harry et al., 2019; Metcalfe et al., 2022) using H₂O-CO₂ solubility models (e.g., Papale et al., 2006); [2] Thermobarometry (e.g., Bezard et al., 2017; Higgins et al., 2022) which relates mineral phase chemistry to a known pressure, temperature and melt composition (e.g., Nimis & Taylor, 2000; Blundy and Cashman, 2008; Putirka, 2008; Ridolfi et al., 2010); [3] Equilibrium experiments with the

Formatted: Font: +Body (Calibri), 11 pt

Formatted: Font: +Body (Calibri), 11 pt

pre-eruptive physical parameters defined by the experimental phase equilibria and chemistry (e.g., Pichavant et al., 2002, 2018; Solaro et al., 2019, 2020).

Pressures determined by melt inclusions are considered minimum estimates of storage pressures due to degassing processes that can occur prior to entrapment or if the melt was not volatile saturated at the point of entrapment (e.g., Steele-Macinnis et al., 2011; Cannatelli et al., 2016). Additionally, postentrapment processes can result in volatiles leaking (e.g., Steele-Macinnis et al., 2011; Wallace et al., 2015; Cannatelli et al., 2016). In particular, H_2O loss can occur through H^* diffusion through the host mineral and CO_2 is lost to vapour bubbles forming during post-entrapment cooling (e.g., Wallace et al., 2015). However, when melt inclusions are used to determine pressure careful checks are made to ensure the melt inclusion has not experienced post entrapment processes (e.g., using deuterium values for instance; e.g., Metcalfe et al., 2022) and to ensure the melts were volatile-saturated at the time of entrapment (e.g., using CO_2 vs Th; Balcone-Boissard et al., 2018).

Additionally, crustal density affects depth-pressure conversions, depth-pressure conversions range from 2450 – 2800 kg/m³ across the arc (e.g., Kopp et al., 2011; Christeson et al., 2008; Barnoud et al., 2016, Gómez-García et al., 2019). The mean crustal density of 2660 kg m⁻³ is also widely used for conversions (Christeson et al., 2008).

Studies of the LAA magmatic systems indicate the deepest storage areas occur at >25 km, but will likely depend on the slab dip and crustal thickness which varies across the arc (Schlaphorst et al., 2018; Melekhova et al., 2019; Schlaphorst et al., 2021). A product of the differentiation and fractionation processes are cumulates with the mineral proportions dependent on the magmatic conditions and depths. Cumulates, along with xenoliths, are brought to the surface and can provide further insights into the plumbing system (e.g., Baker 1968; Parkinson et al., 2003; Stamper et al., 2014; Cooper et al., 2016; Melekhova et al., 2019).

Many studies indicate that differentiation to produce evolved melts is occurring deeper in the system, generally in the range 13 to 16 km (ca. 300 - 400 MPa; Edmonds et al., 2016; Pichavant et al., 2002; Boudon and Balcone, 2021). Though this is often less well resolved by geophysical and geochemical data in comparison to the shallow regions that are better sampled by eruptions and imaged through geophysics. This is consistent with the transcrustal magma mush model (e.g., Cashman et al., 2017).

The existence of this deeper region has various implications for the system, with recharge of the shallow storage system with less evolved magma often cited as the principal cause of unrest and eruption (e.g., Humphreys et al., 2010; Howe et al., 2015; Pichavant et al., 2018). From the deeper region fluids, heat and magma inputs into shallow depths may promote the formation of eruptible magma. However, recent studies also suggest melts migrating within the shallow zone and volatile

oversaturation can result in an eruption without the requirement for a deep mafic recharge event (e.g., Moretti et al., 2019; Boudon and Balcone-Boissard, 2021). Despite this, the deeper system is important for the production of more-evolved magmas through fractionation processes, the triggering of eruption through recharge, and may also be evacuated in the more voluminous eruptions.

The active part of the systems supplying eruptions are located in the range of 5 - 9 km (ca. $100 - 200 \pm 50$ MPa), with some evidence of melt at <5 km (e.g., Martel et al., 1998; Pichavant et al., 2002; Christopher et al. 2015; Edmonds et al., 2016; Pichavant et al., 2018; Balcone-Boissard et al., 2018 and Solaro et al., 2019; d'Augustin, et al., 2020; Metcalfe et al., 2021; Fig 2). These shallow storage regions are typically formed of evolved magmas and are often the main zone from which magma is erupted.

Magma production rate is relatively low compared to the global range of subduction zones, with the rate varying along the arc, the Central Arc produces the largest volumes of volcanic deposits, particularly in the past 0.1 Ma (40 km^3 for Dominica and 8 km^3 for Guadeloupe and Martinique; Wadge 1984; 1986; Macdonald et al., 2000). In comparison, the Northern and Southern parts of the arc have produced smaller volumes (ca. $0-5 \text{ km}^3$; Macdonald et al., 2000).

A wide range of magma types are observed across the arc, with variation in sediment input into the arc playing a role in the changing chemistry of primitive parental magmas (Carpentier et al., 2008). In the Southern Arc, the incoming plate is rich in clastic detritus, in comparison to the Northern Arc, which has limited sediment supply and is richer in pelagic marine sediments (Faugères et al., 1993; Carpentier et al., 2008). The LAA magmas have fractionated from a parental magma hypothesised by MacDonald et al. (2000) as a picritic, silica-undersaturated magma, though due to the variation in sediment input the trace element compositions is likely to vary across the arc.

The LAA magmas vary from tholeitic suites in the Northern Arc, to calc-alkaline suites in the Central Arc and silica-undersaturated, highly magnesian suites in the Southern Arc (Macdonald et al., 2000). The trends observed in the geochemical data show the various magmas are the result of fractional crystallisation (Fig 3; MacDonald et al., 2000). However, crustal contamination, and minor magma mixing are also occurring, particularly in the Central Arc (MacDonald et al., 2000), minor assimilation of crust or sediments is also observed in St Lucia and Martinique magmas (Bezard et al., 2015).

Here, we provide a summary of the magma storage systems and a summary of the wealth of geochemistry data available for the LAA.. This is important to understand any common depths of magma storage, along arc variations and to eventually provide a coherent model of magma storage along the arc. We note that, the geochemical dataset is biased towards both what is erupted and what is analysed out of large amounts of samples, providing an incomplete view of the system. Our dataset is available in Supplementary dataset 1 (built on compilation by DIGIS Team, 2022).

3.1 The Northern Arc

Formatted: Font: +Body (Calibri), 11 pt

Formatted: Font: +Body (Calibri), 11 pt

Formatted: Font: +Body (Calibri), 11 pt

In the Northern Arc (Saba to Montserrat) the dominant rock type ranges from basalt to andesite (e.g., Rea and Baker, 1980; Fig 3). However, on several islands the compositional range can vary greatly, from basalt to rhyolite.

3.1.1 Saba

Eruption deposit compositions from Saba range from basalts to andesites (49 – 66 wt% SiO₂), with the basalts representing some of the least evolved compositions observed in the Northern Arc (Fig 3; Defant et al., 2001; Roobol and Smith, 2004). Evidence of magma mixing in banded pumices and rounded enclaves is observed (Defant et al., 2001). However, no compositional differences between the enclaves and other magmas are discussed (Defant et al., 2001).

Melt inclusions (MIs) are also unevolved, particularly in comparison to other MIs in the Northern Arc, and generally fall in the range 46 - 56 wt% SIO_2 (Fig 4A; Roobol and Smith, 2004). However, Na_2O + K_2O contents (1.7 – 4.6 wt% Na_2O , 0.36 – 0.45 wt% K_2O ; Fig 4B) fall into the range observed in the. Northern Arc (Roobol and Smith, 2004). No volatile data or pressure data is reported for Saba.

3.1.2 St Eustatius (Statia)

Magmas erupted from The Quill on St Eustatius (Statia) are dominantly andesitic in composition, however, a broader range of compositions are observed ranging from basalt to rhyolite (50 - 72 wt% SiO₂; Roobol and Smith 2004). The compositions are generally relatively evolved, particularly in comparison to magmas erupted from Saba and St Kitts (Fig 3; Roobol and Smith 2004). MIs hosted in clinopyroxene from Statia shows a similar range of SiO₂ contents (68 – 74 wt% SiO₂; Fig 4A) to those from other systems in the Northern Arc. The Na₂O + K₂O contents also fall into a range typical of the Northern arc (0.9 – 1.2 wt% K₂O, 4.4 – 5.3 wt5 Na₂O; Fig 4B). Volatiles recorded in MIs from Statia show CI content is relatively low in comparison to other systems in the Northern Arc (0.18 – 0.23 wt%, Fig 4C). A wide range of H₂O is recorded (0.61 - 5.93 wt%; Figure 4D), and CO₂ is comparable to other systems in the Northern arc (26 – 216 ppm) (Copper et al., 2019). Bubbles are reported by Cooper et al. (2019), and the pressure estimated calculated are considered minima.

Cumulates from Statia have mineral assemblages and textures that are similar to those observed in xenoliths from Martinique (Cooper et al., 2019) with plagioclase, olivine, clinopyroxene, orthopyroxene, amphibole and spinel interstitial melt also present (Cooper et al., 2016, 2019). Cooper et al. (2019) calculate minimum volatile saturation pressures ranging from 0-426 MPa, which indicates storage at <15 km.

3.1.3 St Kitts

St Kitts eruption products show a wide range of compositions ranging from basalt to rhyolite (e.g., Toothill et al., 2007; Melekohva et al., 2017; Higgins et al., 2021). The most recent active volcano on St Kitts is Mt Liamuiga where basaltic-andesites and andesites are most common (42.1-65.4 wt% SiO_2 ; Baker, 1984; Toothill et al., 2007; Melekhova et al., 2017; Higgins et al., 2021). Many Mt Liamuiga eruption products are considered to be hybrid magmas from mixing of basalt, basaltic andesite and andesite magmas, and are the product of open-system processes (Toothill et al., 2007). These magmas cover nearly the whole range of compositions observed in the LAA (Fig 3).

Formatted: Font: +Body (Calibri), 11 pt

Mls hosted in plagioclase, clinopyroxene, orthopyroxene, ilmenite and amphibole from St Kitts range from 59-76 wt% SiO_2 , 1.3-4.8 wt% Na_2O and 0.6-2.5 wt% K_2O , which is within the range observed in the Northern Arc (Fig 4A, B; Toothill et al., 2007; Melekhova et al., 2017; Cooper et al., 2020). Volatiles in Mls from St Kitts record Cl contents in the range 0.15-0.43 wt% (Fig 4C; Toothill et al., 2007; Melekhova et al., 2017; Cooper et al., 2020) with one Ml recording 0.66 wt% Cl. H_2O recorded in the Ml is variable ranging from 0.4-8.2 wt%; Fig 4D; Toothill et al., 2007; Melekhova et al., 2017; Cooper et al., 2020), this is the highest H_2O content recorded in the Northern Arc. CO_2 ranges from 15-721 ppm (Fig 4E; Toothill et al., 2007; Melekhova et al., 2017; Cooper et al., 2020), though this is the highest CO_2 recorded in the northern Arc, this is still relatively low in comparison to the rest of the arc. Bubbles are reported in the St Kitts Mls (Toothill et al., 2007; Melekhova et al., 2017), however, Mls with lower H_2O or CO_2 are not associated with larger bubbles (Melekhova et al., 2017). Xenoliths from St Kitts are reported to be rich in plagioclase and amphibole.

An extensive, transcrustal magmatic mush system has been proposed by Melekhova et al. (2017) and Higgins et al. (2022) for the production of magmas at St Kitts. Depths are estimated from thermobarometry of xenoliths and seismic modelling and range from 3 – >25 km. Though the deepest part of the system is more difficult to distinguish as the cumulates are rarely observed, the deep system is hypothesised to generate basalts -basaltic andesites through fractionation which ascend to 18 – 25 km where they experience differentiation (Melekhova et al., 2017) (Fig 2). These basaltic-andesites are considered the parental magmas for more evolved compositions which migrate upwards and equilibrate with existing crystal mush (Melekhova et al., 2017; Fig 2). This means many eruption products will have an equilibration pressure corresponding to shallow depths despite differentiation beginning much deeper in the system. The majority of lavas erupted are supplied from the upper portion of the transcrustal system, this is consistent with experimental data which indicates many eruption products from St Kitts can be generated at 200 – 550 MPa (ca. 3 km – 15 km; Melekhova et al., 2017; Higgins et al., 2022). Though many magmas correspond to shallow depths, some melts are shown to bypass equilibration with the shallower mush system and so preserve evidence of their origin in the deeper system (Melekhova et al., 2017).

3.1.4 Montserrat

The ongoing, multiphase eruption of Soufrière Hills Volcano on Montserrat has allowed many in depth studies to be conducted on the eruption products. Soufrière Hills Volcano on Montserrat, has produced a restricted bulk composition of andesite (56 - 62 wt% SiO₂; e.g., Murphy et al., 2000; Wadge et al., 2014). No systematic changes in bulk composition have been observed since the beginning of the most recent eruption in 1995. Mixing and mingling textures are reported on Montserrat with rare, banded lava and pumice observed, however no significant difference in composition is noted between layers (Murphy et al., 2000).

Mafic enclaves are hosted throughout the andesite, with the proportion of mafic enclaves increasing from the Phase 1 (1995) deposits to the Phase 5 (2010) deposits (Barclay et al. 2010). The mafic enclaves are generally less evolved than the andesite they are hosted in (49-56 wt% SiO_2 (Murphy et al., 2000; Christopher et al., 2014; Plail et al., 2018)), and some overlap in composition is observed with the South Soufrière Hills magmas found in the south of the island (e.g., Baker, 1984; Murphy et al., 2000; Wadge et al., 2014). The eruption products are some of the most evolved in the Northern Arc, and do not extend to the same unevolved compositions observed on Saba and St Kitts (Fig 3).

Montserrat has a large amount of MI data available due to the large amount of work done on the 1995 – present eruption deposits. MI hosted in plagioclase, quartz and clinopyroxene from Soufrière Hills volcano are the most evolved in the Northern Arc (64 - 79 wt% SiO₂; Fig 4A; Devine et al., 1998; Humphreys et al., 2020; Mann et al., 2013; Cooper et al., 2020). The highest Na₂O + K₂O values observed across the whole LAA arc are also from Soufrière Hills volcano MIs (2.4 - 6.3 wt% Na₂O, 0.9 - 6 wt% K₂O; Fig 4B; Devine et al., 1998; Humphreys et al., 2020; Mann et al., 2013; Cooper et al., 2020). Xenoliths from Montserrat are reported to be comparable to those from Guadeloupe and St Lucia and are felsic and olivine-free (Kiddle et al., 2010; Melekhova et al., 2019).

Mls from Montserrat record the highest Cl contents in the Northern Arc, generally ranging from 0.22 -0.59 wt% (Fig 4C; Devine et al., 1998; Humphreys et al., 2010; Mann et al., 2013; Cooper et al., 2020). H₂O contents range from 0.78 -6.9 wt%, which falls in the range recorded across the Northern arc (Fig 4D; Mann et al., 2013; Cooper et al., 2020). CO₂ contents are low, as observed in the other systems in the Northern Arc, ranging from 23 -304 ppm (Fig 4E; Cooper et al., 2020). Vapour bubbles are not reported by Cooper et al. (2020).

This provides a snapshot of the magma system as it was directly prior to the eruption. Our understanding of this system is based on the key hypothesis that an andesitic magma body is recharged by an intruding basaltic magma, which releases heat and volatiles and drives eruption (e.g., Murphy et al., 2000; Wadge et al., 2014). Studies of South Soufrière Hills Volcano reveal a distinct

geochemical signatures in comparison to the active Soufrière Hills Volcano. This indicates that isolated melt bodies within the crystal mush result in a heterogenous system, which is vertically and laterally extensive (Devine et al., 2003; Edmonds et al., 2016).

As well as being chemically heterogenous, the Soufrière Hills system is thought to be composed of layers of mush (solid and crystalline), liquid (sub-solidus, eruptible magma) and exsolved fluid layers (volatiles exsolved from the magma on saturation; Christopher et al., 2015; Edmonds et al., 2016). The presence of fluid layers with exsolved fluids, resulting from magma recharge, may lead to instabilities in the mush system and may result in overpressures that could fuel explosive eruptions (Christopher et al., 2015; Edmonds et al., 2016). The cyclicity observed in the vulcanian eruptions was thought to be related to the ascent of different magma batches. The ascent of magma to the surface was calculated to take 5-13 hours, consistent with the 12-hour cyclicity of the Vulcanian eruptions. Geochemistry, petrology (e.g., Christopher et al., 2015; Edmonds et al., 2016) and geophysical studies (e.g., Paulatto et al., 2012) show the mush system extends from <4 to 16 km, with the main active reservoir between 8-12 km (Paulatto et al., 2012; Christopher et al., 2015; Edmonds et al., 2016; Fig 2).

3.2 The Central Arc (including St Lucia)

In the Central Arc (Guadeloupe to Dominica) andesites are dominant, with some basalts and dacites (Fig. 3; 4). St Lucia is more commonly included in the Southern Arc based on seismic data (Wadge and Shepherd, 1984), but fits into the Central Arc based on geochemistry and volcanology, so is also discussed in this section.

3.2.1 Guadeloupe

The whole rock composition of La Soufrière de Guadeloupe eruption products have also remained consistent, though they do span a wide range of compositions (51 – 61 wt% SiO₂; Touboul et al., 2007; Boudon et al., 2008; Samper et al., 2009; Ricci et al., 2017; Pichavant et al., 2018; Metcalfe et al., 2022). The 1530 CE sub-Plinian eruption (Komorowski et al., 2008; Boudon et al., 2008; Esposti Ongaro et al., 2020) shows black-and-white banded pumices with characteristic mixing and mingling textures between andesitic (ca. 62 wt% SiO₂) and basaltic-andesite (55 wt% SiO₂) compositions (Semet et al., 1981; Poussineau, 2005; Boudon et al., 2008; Pichavant et al., 2018). Deposits from the Echelle scoria cone also show a bimodal composition, with mixing textures between basaltic andesite and dacitc compositions observed. To the south of La Soufrière de Guadeloupe, the Mont Caraïbes complex erupted a basaltic composition (47 – 50 wt% SiO₂) and is often interpreted to represent the parental magma for La Soufrière de Guadeloupe (Bissainte, 1995; Metcalfe, 2022). Eruption products Mont

Formatted: Font: +Body (Calibri), 11 pt

Caraïbes are the least differentiated in the Central Arc, while eruption products from La Soufrière de Guadeloupe are more typical of those observed (Fig 3).

Analysis of MIs found in clinopyroxene, orthopyroxene and plagioclase from La Soufrière de Guadeloupe, and the neighbouring monogenetic cone of Echelle range from 58 – 79 wt% SiO₂ (Fig 4 A; Poussineau, 2005; Boudon et al., 2008; Pichavant et al., 2018; Cooper et al., 2020; Metcalfe et al., 2022). Major elements show no systematic changes across the Holocene eruptions (Poussineau, 2005; Boudon et al., 2008; Pichavant et al., 2018; Metcalfe et al., 2022; Fig 4). MIs hosted in clinopyroxene, orthopyroxene, plagioclase and olivine from the basaltic parental magma from Mont Caraïbes have also been measured for Guadeloupe. These MIs are notably less evolved in comparison to the MIs from La Soufrière de Guadeloupe (49 – 56 wt% SiO₂) and are the least evolved inclusions observed in the Central Arc (Metcalfe, 2022; Fig 4). Guadeloupe xenoliths are reported as plagioclase-rich, isotropic and homogeneous, but texturally diverse. Bissainte (1999) describe gabbroic cumulates and granodioritic enclaves which are interpreted as fragments of a granodioritic basement.

Guadeloupe MIs record variable CI contents ranging from 0.06 - 0.36 (Fig 4C; Cooper et al., 2020; Metcalfe et al., 2022; Metcalfe, 2022). H_2O generally falls in the range 1.85 - 4.42 wt%, with a maximum of 5.6 wt% H_2O (Fig 4D; Pichavant et al., 2018; Cooper et al., 2020; Metcalfe et al., 2022). The CO_2 contents from Guadeloupe are much higher than those recorded in the Northern arc ranging from <50 - 1500 ppm (Fig 4E; Cooper et al., 2020; Metcalfe et al., 2022). MIs from from La Soufrière de Guadeloupe are reported to be bubble-free (Metcalfe et al., 2022).

Most models of the current La Soufrière de Guadeloupe magma storage system have been based on data collected for the 1530 CE eruption (Semet et al., 1981; Touboul et al., 2007; Boudon et al., 2008; Pichavant et al., 2018). The observation of the compositionally banded 1530 CE eruption products imply that the La Soufrière de Guadeloupe reservoir is chemically and physically heterogenous. However, the relative compositional homogeneity of mineral phases observed in the 1530 CE eruption products is difficult to reconcile with this scenario.

In the absence of any geophysical evidence for a deep long-lived magma reservoir, early interpretations hypothesise the presence of an andesite magma body formed from fractional crystallisation of a basaltic-andesite parental melt (Touboul et al., 2007; Pichavant et al., 2018). The shallow andesite body must be remobilised by a magma, as the andesite body is considered to be homogenous until remobilisation caused by the arrival of basaltic magma (Semet et al., 1981; Touboul et al., 2007; Pichavant et al., 2018). With the arrival of a mafic recharge magma chemical and physical changes occur in the magma storage zone. A hybrid magma may also be formed through incomplete mixing (Pichavant et al., 2018). The magma mixing and development of instabilities in the reservoir

can lead to eruption (e.g., Gourgaud et al., 1989; Murphy et al., 1998, 2000; Pichavant et al., 2002). Pichavant et al. (2018) suggest, based on melt inclusion volatile concentrations and experimental data, a minimum depth of the La Soufrière Guadeloupe magma reservoir between 5.6 and 7.1 km (135 – 170 MPa, based on a density of 2450 kg m $^{-3}$; Barnoud et al., 2016), and a maximum depth of 8.5 km given the absence of amphibole phenocrysts in the juvenile eruptive products .

Moretti et al. (2020a) proposed a deep gas supply from a crystal mush conceptual model as used at many similar systems to explain observations and activity (e.g., Cashman et al., 2017). This was refined by Metcalfe et al. (2021, 2022) to a vertically and laterally extensive mush system extending 6 – 9 km in depth (190 – 220 MPa, based on a density of 2450 kg m⁻³; Barnoud et al., 2016), which hosts evolved magmas (Fig 2). Remobilization of this mush system to produce eruptible magma may occur through the injection of mafic magma from depth into the shallow system, resulting in magma mixing. Alternatively, in eruptions where no mixing textures are observed (e.g., 1657 CE), exsolved fluids and heat from magma at depth may allow remobilization with no interaction with a mafic magma. Investigation of major and volatile elements of melt inclusions across several Holocene eruptions shows the composition of the storage zone has remained stable during this time period (Metcalfe et al., 2022). There is some evidence for a deeper storage zone, hosting less -evolved compositions based on the presence of a basaltic parental magma (Monts Caraïbes) and the basalt produced by the Echelle and Citerne scoria cones (Bissante, 1999; Legendre, 2012; Metcalfe et al., 2022). Bissainte (1999) calculated crystallization pressures of 400 – 900 MPa for Mont Caraïbes cumulates, which is equivalent to ca. 16 to 30 km depth (Fig 2).

Moretti et al. (2020) show the mush system is the source of heat and deep magmatic fluids that rise and contribute to the hydrothermal system. The heat and fluids supplied by intrusions into the mush system below 5 km are considered to be one possible cause of seismic activity (White and McCausland, 2016) and unrest episodes, as well as the potential cause of some of the more violent and long-lasting historical non-magmatic phreatic activity produced from the long-lived hydrothermal system (Feuillard et al., 1983; Komorowski et al., 2005; Villemant et al., 2005; Rosas-Carbajal et al., 2015, Moretti et al., 2020a).

3.2.2 Dominica

The whole rock composition of eruption products from Dominica ranges from 50 - 67 wt% SiO_2 (Lindsay et al., 2005; Howe et al., 2015; Boudon et al., 2017; d'Augustin et al., 2020), with no large-scale magma mixing or mingling textures reported (e.g., Howe et al., 2015; Boudon et al., 2017; Solaro et al., 2020). The eruption products are relatively evolved within the LAA whole rock trend (Fig 3), which is typical of the eruption products in the central arc. In comparison, the composition of MIs

hosted in orthopyroxene, clinopyroxene and plagioclase from Dominica shows a narrower range (69 – 79 wt% SiO_2 , 0.2-4.5 wt% K_2O , 1.1-3.9 wt%; Fig 4A, B) and is homogenous, regardless of eruption (Balcone-Boissard et al., 2018; d'Augustin et al., 2020; Cooper et al., 2020; Ostorero et al., 2021). Xenoliths from Dominica are dominated by olivine with well-equilibrated textures (Ziberna et al., 2017; Melekhova et al., 2019).

MIs from Dominica record a similar range of CI contents (0.15 - 0.38 wt% CI) as observed in Guadeloupe and across the Central arc in general (Fig 4C; Balcone-Boissard et al., 2018; d'Augustin et al., 2020; Cooper et al., 2020). H_2O contents from Dominica are the highest observed in the Central Arc, with two distinct data clusters, one ranging from 4.5 - 7.3 wt% H_2O and the second from 1.4 - 3.3 wt% H_2O (Fig 4D; Balcone-Boissard et al., 2018; d'Augustin et al., 2020; Cooper et al., 2020). The highest CO_2 contents in the LAA are recorded in Dominica, CO_2 is variable but again generally falls into two clusters (3137 - 4012 ppm and <1856 ppm; Fig 4E; Balcone-Boissard et al., 2018; d'Augustin et al., 2020; Cooper et al., 2020). Bubble-free MIs were analysed by Balcone-Boissard et al. (2018) and d'Augustin et al. (2020).

A vertically and laterally extensive crystal mush system is also proposed for Dominica, with three components: an underplating basalt, a basaltic—andesitic crystalline mush with a liquid hybrid layer, and an interstitial rhyolitic melt which may accumulate at the top of the reservoir in a silicic cap (e.g., Howe et al., 2015). This system is hypothesised to have formed through continuous fractionation, accumulation, and disaggregation of the crystalline material of a crystal-mush along with interstitial melt. This is highlighted by crystals with disequilibrium features indicating they have experienced different histories (Howe et al., 2015). Volatile release from the underplating basalt is thought to cause vigorous convection prior to eruption. Mafic phases observed in the Dominica eruption products are remnants of incomplete mixing of basaltic material (Halama et al., 2006; Howe et al., 2015). Following the eruption and the cessation of recharge of the underplating basalt, the liquid remaining in the reservoir will begin to crystallise to ultimately remain in a crystalline state between eruptive periods (Howe et al., 2015).

However, more recently the model of mafic recharge has been discarded for some eruptions (e.g., Layou and Roseau) due to the lack of evidence for mixing in groundmass glasses and melt inclusion compositions (Balcone-Boissard et al., 2018; Solaro et al., 2020). Instead, mixing of different parts of the mush, without the need of a mafic magma, can explain many features observed for the Layou and Roseau eruptions. The system prior to the eruption is considered as a cooling system which is disturbed by a slightly hotter magma of a similar composition a decade prior to eruption (Solaro et al., 2020). This suggests the system is heterogeneous in temperature (Solaro et al., 2019, 2020).

The large ignimbrite eruptions observed on Dominica (e.g., 60 and 24 ka BP) were fed from magmas stored at ca. 16 km, ca. 400 MPa (based on a crustal density of 2450 g/m³; Balcone-Boissard et al., 2018 and Solaro et al., 2019; Fig 2). In comparison, more recent Plinian eruptions (e.g., 8–18 ka) were fed from magma that was sourced in shallower storage regions \leq 7.3 km, ca. <200 MPa (based on a mean crustal density of 2800 kg/m³; d'Augustin et al., 2020), this is consistent with the system described for Montserrat (Christopher et al., 2015; Edmonds et al., 2016; Fig 2). The similarities in mineralogical and chemical composition, including comparable volatile element ratios for magma that fed the ignimbritic eruption and the more recent Plinian eruptions indicate a common source. This supports the existence of a transcrustal magmatic system extending from <7 – 16 km (d'Augustin et al., 2020; Fig 2).

3.2.3 Martinique

Most studies on Martinique focus on the homogeneity of the composition of eruption products in the last 13,500 years of activity, though a wide range of compositions are recorded (51 - 66 wt% SiO₂; Gourgand et al., 1989; Smith and Roobol, 1990; Pichavant et al., 2002; Annen et al., 2008). The majority of eruption products appear to be evolved in comparison to the Northern and Southern Arc eruption products (Fig 3). Mafic lavas, mafic enclaves, and mingled/mixed products are also reported in the eruptive history of the volcano (Bourdier et al., 1985; Fichaut et al., 1989a, 1989b; Gourgaud et al., 1989). MIs hosted in orthopyroxene and plagioclase from Montagne Pelée, Martinique are evolved in composition and fall into a similar range to MIs from Guadeloupe and Dominica (65 – 78 wt% SiO₂; Fig 4A; Cooper et al., 2020; Martel et al., 1998). Na₂O + K₂O falls in the upper range observed in the central arc (3.1 - 5.0 wt% Na₂O, 1.7 - 4.1 wt% K₂O; Fig 4 B; Cooper et al., 2020; Martel et al., 1998). Martinique xenoliths are comparable to those from St Kitts and are plagioclase-bearing (Cooper et al., 2016).

Volatiles from Martinique MI are reported by Cooper et al. (2020). CI contents (0.27 - 0.30 wt% CI; Fig 4C) fall into the range observed in the Central arc. H_2O contents, however, are generally lower than the others systems in the Central arc (<3.3 wt% H_2O ; Fig 4D) with one MI recording 5.2 wt% H_2O . CO_2 in Martinique MIs (<381 ppm; Fig 4E) is lower than observed in Guadeloupe and Dominica and is most comparable to St Lucia (Cooper et al., 2020). Vapour bubbles are not reported by Cooper et al. (2020).

The main andesitic magma reservoir beneath Montagne Pelée is inferred using the petrology of erupted rocks as well as results from experimental petrology to be at pressures of 6-9 km, ca. 200 ± 50 MPa (based on a density of 2650 kg m³; Martel et al., 1998; Fig 2). Mafic magmas have been experimentally determined to be stored at > 16 km (400 to 500 MPa), suggesting that the magmatic transcrustal system below Montagne Pelée also has a similar deeper component, like magmatic

feeding systems identified in Dominica and Montserrat (Pichavant et al., 2002; Edmonds et al., 2016). The model proposes that magma rising from a depth > 16 km stalls and forms a deeper storage zone located between 12 - 16 km depth (Pichavant et al., 2018; Boudon and Balcone, 2021).

The presence of mafic magmas with an andesite bulk composition leads to the interpretation of the existence of a zoned magma storage system with a mafic zone below an andesitic zone (Pichavant et al., 2002), similar to that presented for Guadeloupe by Pichavant et al. (2018). Annen et al. (2008) proposed a mush system for Montagne Pelée based on experimental determination of the thermal evolution of the system. The formation of a long-lived persistent magma chamber was determined to be unlikely based on realistic magma injection and cooling rates. Instead, the magma system is built up by accreting sills. This injected magma then completely solidifies, existing as a highly crystalline mush with only a small part (10–20 vol%) remaining as eruptible melt to feed eruptions (Annen et al., 2008). Magmas are calculated to ascend in < 1 day from a shallow reservoir of 6 km (ca. $200 \pm 50 \text{ MPa}$) (Martel, 2012).

3.2.4 St Lucia

In the Soufrière volcanic complex of St Lucia no large-scale mixing or mingling textures are reported in the silica-rich deposits (62-68 wt % SiO_2 ; Bezard et al., 2014, 2015, 2017). A wider range of compositions (basalt to rhyolite) are observed in older deposits extending this range to 50-68 wt% SiO_2 (18 and 1.1 Ma; Briden et al., 1979; Aquater, 1982; Le Guen De Kerneizon et al., 1983; Samper et al., 2008; Bezard et al., 2017). The most differentiated eruption products in the central arc are found on St Lucia, though generally the data fits with the trends observed in the Central Arc (Fig 3).

Fewer MIs have been studied for St Lucia; the clinopyroxene hosted MIs fall at the more evolved end of the Central Arc compositional range (76 – 78 wt% SiO_2 , 3.3 – 3.9 wt% Na_2O , 3.2 – 3.8 wt% K_2O ; Fig 4A, B; Cooper et al., 2020). The xenoliths from St Lucia contain abundant amphibole and plagioclase and only scarce olivine and are more comparable in composition to those from the central arc in comparison to xenoliths from the Southern Arc (Melekhova et al., 2019).

Cooper et al. (2020) report volatiles from St Lucia MIs, CI is relatively low compared to other systems in the Central Arc (0.14 - 0.20 wt% CI; Fig 4C). MI H_2O content falls into the range observed in the central arc, ranging from 2.0-3.6 wt%. CO_2 content (<600 ppm; Fig 4E) is comparable to that observed in Martinique MIs. Vapour bubbles are not reported by Cooper et al. (2020).

Bezard et al. (2017) present a schematic model for the St Lucia magma system. This model hypothesises three storage zones with fractionation occurring at the base of the crust (>25 km). Storage of basaltic-andesite to andesite magma is hypothesised to occur in the mid-crust, in a chamber at 580 – 720 MPa (ca. 20–26 km depth, based on a crustal density of 2660 kg/m (Christeson et al.,

2008). A shallow chamber is also hypothesised at, 110 - 210 MPa (4–8 km depth based on a crustal density of 2660 kg/m (Christeson et al., 2008). Magma from the mid-crustal chamber recharges the shallow chamber with mixing hypothesised between the two magmas, shown by resorption textures observed in plagioclase.

3.3 The Southern Arc

3.3.1 St Vincent

Magmas from St Vincent have a narrow range of compositions, with Soufrière St Vincent producing basalt to andesite compositions (47 - 62 wt% SiO₂; Graham and Thirlwall, 1981; Heath et al., 1998; Cole et al., 2019; Fedele et al., 2021; Joseph et al., 2022). The majority of eruption deposits are basalt to basaltic andesite, with andesite mainly found in mixed magma deposits as the more evolved component. For example, banded and mingled textures are observed in the 1902–03 and 1979 eruption deposits (Carey and Sigurdsson, 1978; Graham and Thirlwall, 1981; Heath et al., 1998a). The greatest compositional variation is observed in samples from the 1902-03 eruption (50 - 55 wt% SiO₂; Cole et al., 2019) with magmas from older eruptions generally being more homogenous and more evolved (e.g., 1440 CE and 1580 CE; Cole et al., 2019). Despite the range of compositions, most of the whole rock compositions appear relatively evolved within the LAA whole rock trend (Fig 3).

Mls hosted in plagioclase, orthopyroxene, clinopyroxene and titano-magnetite from Soufrière St Vincent (55 - 77 wt% SiO_2 ; Heath et al., 1998; Cooper et al., 2020), are more comparable to those from the Central Arc, spanning a similar range to the Mls from La Soufrière de Guadeloupe (Fig 4A). As with the systems in the Central Arc (e.g., La Soufrière de Guadeloupe and Dominica) the Mls from Soufrière St Vincent generally, indicate the system is fed by homogenous magmas with episodic rejuvenation events (Fedele et al., 2021). Devine and Sigurdsson (1982) and Bouvier et al. (2010b) measured Mls in olivine from basaltic-andesite eruption products (43 - 60 wt% SiO_2). St Vincent xenoliths lack orthopyroxene and are rich in olivine (Melekhova et al., 2019).

The majority of MIs from St Vincent record Cl contents ranging from 0.08-0.29 wt%, with a few MIs extending the range to 0.61 wt% Cl (Fig 4C; Heath et al., 1998; Bouvier et al., 2010b; Cooper et al., 2020;). H₂O content is variable ranging from 1.50-5.3 wt% (Fig 4D; Bouvier et al., 2010b; Cooper et al., 2020), and CO₂ contents are low (76 – 103 ppm), however, this may be due to the small amount of CO₂ data available (Fig 4E; Cooper et al., 2020;). Vapour bubbles are reported by Heath et al. (1998) and Bouvier et al. (2010b), therefore pressures must be considered minimum estimates.

Soufrière St Vincent experiences relatively steady-state behaviour, fed by homogenous magmas initially stored at 7 km, ca. 200 MPa (based on a 2660 kg/m (Christeson et al., 2008)). Petrological and geochemistry studies indicate magmas are stored in a shallow crustal reservoir at ca. 7 km (and

perhaps as shallow as 3.5 km. ca. 100 MPa (based on a 2660 kg/m (Christeson et al., 2008)). The magmas evolve and undergo homogenisation, leading to the eruption of chemically homogeneous magmas (Fedele et al., 2021) (Fig 2). The stored magmas exsolve volatiles which contribute to the build-up of pressure in the shallow system which may trigger eruptions (Cole et al., 2019; Fedele et al., 2021). The 2020 -2021 eruption is inferred to have begun with the remaining 1979 high-viscosity, degassed magma in the conduit being pushed up by the injection of new gas-rich magma (Joseph et al., 2022). The injection of gas rich magma is thought to have occurred at ca. 6 km based on the depth of seismic events (Joseph et al., 2022). The displacement of the high-viscosity magma cap by the new lower viscosity gas-rich magma resulted in an acceleration in extrusion rate and on reaching the surface experienced explosive fragmentation (Joseph et al., 2022).

However, eruption products from the 1902 -03 eruption and the presence of cumulates indicates the shallower reservoir experiences episodic perturbations by magma rejuvenation events from a less-evolved basaltic, parental magma at a deeper level calculated at ca. 13 km, ca. 400 MPa (Fedele et al., 2021) (Fig 2).

3.3.2 Kick 'em-Jenny

Kick 'em-Jenny has produced the most eruptions in the Lesser Antilles in the 20th and 21st centuries. Whole rock compositions range from 48 – 59 wt% SiO₂, with an evolution in magma composition observed (Devine and Sigurdsson, 1995; Camejo-Harry et al., 2019). The 1972 eruption produced predominantly basalts while the more recent eruptions (e.g., 2013/2014) produced basaltic andesites (Camejo-Harry et al., 2019). Kick 'em Jenny eruption products are some of the least differentiated across the arc (Fig 3).

MIs hosted in olivine, clinopyroxene and hornblende from Kick 'em-Jenny also extend to unevolved compositions (48-67 wt% SiO_2 ; Fig 4A; Devine and Sigurdsson, 1995; Camejo-Harry et al., 2019) particularly when compared to the Central arc. Kick 'em-Jenny MIs also have a higher $Na_2O + K_2O$ content in comparison to other systems in the Southern arc (2.2-7.2 wt% Na_2O , 0.7-4.3 wt% K_2O ; Fig 4B; Devine and Sigurdsson, 1995; Camejo-Harry et al., 2019). MIs record the highest CI contents across the LAA, with the majority of CI contents generally in the range 0.31-0.66 wt%, with some MIs recording up to 0.87 wt% CI (Fig 4C; Camejo-Harry et al., 2019). H_2O content ranges from 0.2-5.0 wt%, which is comparable to H_2O contents recorded in the Southern Arc (Fig 4D; Camejo-Harry et al., 2019). Kick 'em Jenny MIs record the highest CO_2 contents in the southern Arc, with the majority of MIs falling in the range <50-784 ppm, with two MIs at 2513 ppm and 3157 ppm (Fig 4E; Camejo-Harry et al., 2019). Bubble-free MIs were analysed by Camejo-Harry et al. (2019).

Camejo-Harry et al. (2019) present data on the magma storage system for the submarine volcano Kick 'em Jenny, suggesting the presence of a main storage region at ca. 7-12 km, ca. 170-325 MPa (based on densities of 2500-2750 kg/m³; Camejo-Harry et al., 2019), with some shallower networks of melt and mush (Fig 2). Combining petrology, geochemistry and seismic data they show that the magmatic system extends through the crust with fractionation occurring deep in the system. This feeds the shallower system, which becomes increasingly evolved in composition. This vertically extensive system produces eruptions through the build-up of volatiles, generation of overpressure and destabilisation of the system. Periods of dormancy are ended by basaltic recharge at depth, which leads to fractionation and the migration of more evolved melts and the liberation of volatiles and renewed eruptive activity of the system.

3.3.3 Grenada

Eruptions on Grenada produce basalt to basaltic-andesite from scoria cones and explosion craters (Arculus, 1976; Van Soest, 2000; Stamper et al., 2014), with andesite and dacite much less common in comparison to other islands (Arculus, 1976). The most primitive compositions are observed on Grenada (42-67 wt% SiO_2 ; Cawthorn et al., 1973; Arculus et al., 1976; Thirwall and Graham, 1984; Thirwall et al., 1996; Woodland et al., 2002; Rojas-Agramonte et al., 2017), the least evolved compositions can be considered the primitive magmas of the LAA (Fig 3). The basalts in Grenada can be split into two groups: the 'low-Sr' series which are Mg-rich olivine basalts, and the 'high-Sr' series which are clinopyroxene-phyric series (Stamper et al., 2014).

The most primitive MI host in olivine are recorded in eruption deposits from Grenada however, more evolved MIs are also present (42 - 74 wt% SiO_2 ; Fig 4A; Bouvier et al., 2010a; Cooper et al., 2020). $Na_2O + K_2O$ fall into a range typical of the Southern Arc (1.5 - 4.5 wt% Na_2O , 0.3 – 3.1 wt% K_2O ; Fig 4B; Bouvier et al., 2010a; Cooper et al., 2020). Grenada xenoliths are dominated by mafic minerals but have few orthopyroxenes and plagioclase-free samples (Melekhova et al., 2019).

MIs from Grenada record CI contents in the range 0.04 - 0.33 wt%, with three points in the range 0.54 - 0.67 wt% CI and fall into the range observed in the Northern arc (Fig 4C Bouvier et al., 2010a; Cooper et al., 2020). The highest H_2O contents in the LAA are recorded in MIs which fall in the range 0.2 - 8.4 wt% (Fig 4D; Bouvier et al., 2010a; Cooper et al., 2020). CO_2 contents are low <50 - 111 ppm and are similar to the other systems in the Northern Arc (Fig 4E; Bouvier et al., 2010a; Cooper et al., 2020). Vapour bubbles are reported by Bouvier et al. (2010a), however, no relation between bubble size and water content is observed.

4 Volcanism, Eruptive Style and Volcanic Unrest Across the Arc

The LAA has a long history of eruptions with 24 eruptions of varying types occurring since 1900, including 9 from volcanoes on Guadeloupe, Martinique, St Vincent, Montserrat and Dominica and 14 from the submarine volcano Kick 'em Jenny (Lindsay et al., 2005a; Table 1; Fig. 5). Most islands have a single volcano from which Holocene eruptions have occurred, and which are likely to erupt again in the future (e.g., Saba, Statia, Nevis, Montserrat, Martinique, St Vincent). However, more complicated systems are present with two active volcanoes in Guadeloupe (La Soufrière de Guadeloupe volcano, and the Trois-Rivières-Madeleine volcanic complex; Komorowski et al., 2005; Samper et al., 2009; Komorowski et al., 2013; 2022) and nine potentially active volcanoes in Dominica (Lindsay et al., 2003, 2005c). Since 1900, eruptions have varied in size and style ranging from subaerial phreatic (e.g., Guadeloupe 1956 and 1976-1977 (Le Guern et al., 1980; Feuillard et al., 1983; Zlotnicki et al., 1992; Komorowski et al., 2005; 2018; Hincks et al., 2014); Dominica 1997 (Mayer et al., 2017; ; Global Volcanism Program, 2023) to magmatic (e.g., Montserrat 1995 – present (Wadge et al., 2014) and St Vincent in 2020-2021 (Joseph et al., 2022). Submarine eruptions have also occurred at Kick 'em Jenny (Devine and Sigurdsson, 1995; Allen et al., 2018); Table 1; Fig 5).

Most volcanoes in the LAA are stratovolcanoes which have often experienced lava domes eruptions, particularly in the Northern and Central arcs (including St Lucia). The Northern and Central volcanoes can produce large explosive eruptions generating pyroclastic flows as well as lava domes and associated block and ash-flows (e.g., Macdonald et al., 2000; Lindsay et al., 2013; Smith et al., 2013; Bezard et al., 2014; Howe et al., 2015). Volcanoes of the Central Arc (Soufrière of Guadeloupe and Montagne Pelée) also have produced numerous explosive Plinian, VEI 4 eruptions (e.g., the P3 79 CE Plinian eruption of Montagne Pelée (Boudon and Balcone, 2021; Carazzo et al., 2020; Michaud-Dubuy et al., 2021), the 1010 CE GDS 3 eruption of La Soufrière (Legendre, 2012; Komorowski et al., 2012; Metcalfe et al., 2021a; 201b) as well as Subplinian VE3 eruptions such as the 1530 CE eruption of Soufrière of Guadeloupe (Boudon et al., 2008; Komorowski et al.? 2008; Esposti Ongaro et al., 2020). Larger magnitude VEI 5 Plinian eruptions have also been recorded, for example in Guadeloupe (e.g., the Pintade eruption ca. 42 ka from the Grande Découverte-La Soufrière volcanic complex, Komorowski et al., 2005), Dominica (e.g., the Roseau Tuff; Carey and Sigurdsson, 1980; Solaro et al., 2020) and St Lucia (e.g., the Belfond unit; Lindsay et al., 2013). However, such activity occurred 20,000 to 45,000 years ago, and Plinian eruptions of this scale are not recorded in recent history. As well as stratovolcanoes, the Southern Arc activity has produced a diversity of eruptive phenomena including small explosion craters and lava flows, whereas large dome-forming eruptions are rare due to the magma chemistry (Lindsay and Robertson, 2018).

Some of the most recent sub-aerial, magmatic activity has occurred on the islands of Martinique (e.g., 1902 – 1905; 1929 - 1932), St Vincent (e.g., 1902; 1971-1972; 1979 and 2020 - 2021) and Montserrat

(e.g., 1995 – present). These eruptions exemplify the multi-phase, transitional activity style that occurs at volcanoes in the Lesser Antilles (Table 1; Fig 5). Here, we discuss some of the most recent and important eruptions in the Lesser Antilles. Therefore, we demonstrate the hazards the volcanoes pose, and the potential impact for the people living on the islands. We also discuss recent unrest at these systems and the implications for future eruptions.

4.1 Soufrière Hills Volcano, Montserrat

Soufrière Hills volcano in Montserrat has experienced a long period of eruptive activity, beginning in 1995 and continuing to the present day. This eruption has provided insights into a range of phenomena regarding andesite dome building eruptions including: [1] cyclicity of magma transport linked with ground deformation, [2] shallow seismicity and eruptive activity, [3] growth and collapse of andesite lava domes, [4] sector collapse and formation of debris avalanches, [5] dynamics of lateral blasts and vulcanian explosions, [6] eruption transitions from effusive to explosive activity triggered by dome collapse, and [7] sub-surface processes and structure of the system, amongst many others.

This eruption is split into five phases with intervals of minimal activity which escalated to the next phase (Cole et al., 2014a). Phases 1 - 3 were long-lived in comparison to Phases 4 - 5 which were shorter but more vigorous (Wadge et al., 2014a). The onset of the eruption was preceded by three years of elevated local seismicity (Robertson et al., 2000; Young et al., 2002; Shepherd et al., 2002; Odbert et al., 2014b) which was followed by an explosive phreatic phase that began on 18 July 1995 and lasted until 15 November 1995. At this point the onset of dome growth was observed marking the transition into the magmatic phases of the eruption.

Phase 1 (15 November 1995 – 10 March 1998) began with a cycle of dome extrusion and Vulcanian explosions leading to dome collapse and pyroclastic density current surges (Voight et al., 1998; Sparks et al., 1998; Cole et al., 1998, 2002; Robertson et al., 1998; Calder et al., 2002; Kokelaar, 2002; Wadge et al., 2014). The explosion on 17 September 1996 produced a column that reached up to 15 km and may have been of Sub-Plinian magnitude and intensity (Robertson et al., 1998). A noticeable pumice deposit was produced with ashfall in the Caribbean region, which was particularly heavy in Guadeloupe. In 1997 activity changed and two series of Vulcanian explosions occurred with a sub-daily cyclic pattern that produced a total of 88 explosions (Druitt et al., 2002b). On 26 December 1997, this phase of the eruption ended with partial edifice collapse of the old pre-eruption crater wall and part of the growing dome. This led to the emplacement of a debris avalanche deposit that reached the South-West coast and triggered a small tsunami with a maximum wave run-up height of 1 m on the western shores of Montserrat (Sparks et al., 2002). The partial edifice collapse also resulted in a sudden decompression at the base of the growing dome, triggering a violent laterally-directed

explosion. This generated a high-energy, high-velocity, turbulent, dilute pyroclastic density current, and resulted in the most widespread destruction recorded during the eruption (Young et al., 2002; Voight et al., 2002). This first paroxysmal event in Montserrat was followed by an 18 month pause in lava extrusion (Kokelaar, 2002).

Phase 2 (27 November 1999 – 28 July 2003) was preceded by seismic swarms, ash venting and small explosions (Norton et al., 2002). This culminated in pumice-bearing explosions and later initiated the longest period of continuous lava extrusion (Wadge et al., 2014). This phase was characterised by major dome collapse events, with cyclic processes of magma flux and gas flux observed. Dome collapse events in this phase resulted in ash columns up to 9 km high (Carn et al., 2004), which also caused repeated minor ashfalls in the Caribbean region, with much of the collapse material deposited by block-and-ash flows into the sea (e.g., Le Friant et al., 2010). Phase 2 ended with a series of Vulcanian explosions and a total dome collapse of ca. $2x10^6$ m³ of lava (Edmonds et al., 2006; Voight et al., 2010b).

Prior to Phase 3 (1 August 2005 – 20 April 2007) a 3.5 month-long series of phreatic episodes was observed, these eruptions resulted in additional fracturing of the shallow regions of the volcanic edifice which facilitated magma transport (Wadge et al., 2014). Dome growth began in August 2005, with the growth rate increasing four-fold by December 2005, allowing rapid growth (Ryan et al., 2010; Wadge et al., 2014). Through the beginning of 2006 dome growth rate and direction varied and by May 2006 a lava spine with an approximate diameter of 50 m had grown. Complete dome collapse, which included the remnants of the Phase 2 dome, occurred in May 2006, producing PDCs. Following this further dome and growth collapses were observed, with magma extrusion varying, some ash venting was observed at the end of 2006 on the rapidly expanding dome. This phase was different to the previous two phases with little explosive activity observed in comparison to Phase 1 - 2 (Wadge et al., 2014).

Phase 4 is split into two periods of activity, 4A (Aug 8th to Oct 8th) and 4B (Dec 2nd to Jan 3rd), with some possible explosive activity preceding this in March 2008. Phase 4A began with escalating seismicity over 48 hours, 12 hours after this seismicity ended, a large explosion occurred producing a 12 km high eruption column and dome collapses (Chardot et al., 2010; Komorowski et al., 2010). Additional Vulcanian explosions that produced pumice fallout deposits and small pumice-rich pyroclastic density currents occurred on 3 December 2008, and 3 January 2009 (Komorowski et al., 2010). Phase 4 was short but was characterised by a high degree of explosivity leading to pyroclastic density currents. Lava extrusion rates were also high and there was a different cyclicity than observed in the previous phases (Wadge et al., 2014).

Phase 5 (9th October 2009 – 11th February 2010) began with ash venting followed by lava extrusion and pyroclastic density currents. This was followed by large Vulcanian explosions and the termination of phase 5 with a major dome collapse on 11 February 2010 (Stinton et al., 2014b). This generated the second laterally directed explosion of the eruption, which directed high-energy, high-velocity, turbulent, dilute pyroclastic density currents northward. This resulted in significant damage on areas previously affected by pyroclastic density currents in 1997. This paroxysmal event, the last of the ongoing eruption so-far, also generated widespread ashfalls in the Caribbean region from Guadeloupe to Saint-Lucia (Komorowski et al., 2011; Cadelis et al., 2013). Since 11th February 2010, a pause in the dome growth began, which has continued up to the time of writing, making it the longest pause so far in the eruption.

Overall, the eruption at Soufrière Hills has been characterised by periods of dome-growth, dome collapse and a diversity of Vulcanian to Sub-Plinian explosions, with the eruption becoming increasingly vigorous (Druitt and Kokelaar, 2002; Fig 5). In particular, the cyclicities of this eruption have provided important observations on the nature of eruptions and have allowed a better understanding of the drivers and behaviour of this volcano (Odbert et al., 2014). The cyclicity in eruptive styles and the unique longevity of the eruption, highlight the importance of the continuous monitoring of this system, which remains active and hazardous even during quiescence periods.

Following the end of lava extrusion and the last collapse event which occurred on 11th February 2010, the Hazard Level was lowered from Level 4 to Level 3 and a pause in the eruption began (MVO Scientific Updates, 2010-21). This followed the previous pattern in the eruption where activity was minimal between eruption phases. However, it is unclear how long this pause in activity will last. Through 2010 seismicity and SO_2 emissions continued, as well as minor incandescence on the dome related to hot gasses from a deep source passing through fractures. The observed deformation pattern showed slow inflation of the volcano, with ash venting and degradation of the lava dome observed along with occasional, small pyroclastic flows. This low level of activity continued into 2011, with the Hazard Level reduced again to Level 2 in November 2011 (MVO Scientific Updates, 2010-21).

Activity remained at a low level in 2012 and was characterized by spots of incandescence on the lava dome and continued fumarolic activity and seismic swarms. Peaks in activity were often associated with ash venting, with significant ash venting observed in March 2012, resulting in the formation of a new crater. Large VT events associated with the venting are interpreted to be related to increasing pressure below the volcano from uprising magma, while the ash venting was interpreted to be phreatic in origin (MVO Scientific Updates, 2010-21).

This low level of activity continued through 2013 and 2014 with periods of elevated seismicity and gas emissions. However, no changes to fumarolic activity or the dome were observed and in August 2014 the Hazard Level was lowered again to Level 1 (MVO Scientific Updates, 2010-21). Since 2017, activity has remained low and consistent with short-lived seismic swarms and SO₂ output generally at 200 - 400 tons per day, though some short-lived peaks in seismic activity and SO₂ output do occur (MVO Scientific Updates, 2010-21). In recent years, lahars, pyroclastic flows and rockfalls pose the most significant threat, particularly following heavy rainfall. Some larger earthquakes continue to be felt by the population, however, most felt earthquakes are now unrelated to Soufriere Hills Volcano (MVO Scientific Updates, 2010-21). The monitoring data is consistent with the previous pauses in activity observed during this eruption, with escalation in activity possible as the eruption has not been declared to be officially over. For the eruption to be considered over, the seismic activity, gas emissions and deformation must all return to substantially lower levels than have so far been observed.

4.2 La Soufrière de Guadeloupe

Though La Soufrière de Guadeloupe has not experienced a magmatic eruption since 1657 CE, the 1976 - 1977 phreatic eruption demonstrates the impact a limited VEI 2, non-magmatic, explosive eruption can have (Komorowski et al., 2005; Legendre, 2012; Komorowski et al., 2012; Rosas-Carbajal et al., 2016; Metcalfe et al., 2021a, b; Komorowski et al., 2022). This eruption also highlights the importance of clear, effective and efficient crisis response management, and risk reduction plans. The eruption posed a significant risk to the population of Guadeloupe and resulted in severe socio-economic difficulties associated with the evacuation of >70,000 people from Basse-Terre, and had a lasting influence on the population of Guadeloupe (Le Guern et al., 1980; Feuillard et al., 1983; Komorowski et al., 2005; Hincks et al., 2014; Chenet et al., 2014; Komorowski et al., 2015). One year prior to the 1976 - 77 event, volcanic seismicity began to increase with three distinct earthquake swarms (Feuillard et al., 1983; Komorowski et al., 2005; Hincks et al., 2014). Despite this increase in seismicity, no large changes in fumarolic activity were observed (Dorel and Feuillard, 1980; Feuillard et al., 1983). One month prior to the eruption a minor landslide occurred and new fractures formed (Feuillard, 2011). Between July 1976 and March 1977, 26 phreatic explosions occurred, which changed the mechanical state of the dome through the opening of new major fractures and widening and deepening of existing fractures and craters.

Some controversy has surrounded the scientific management of this eruption and the resulting crisis response decisions made by authorities (Feuillard, 2011; Komorowski et al., 2005; Beauducel, 2006; Hincks et al., 2014: Chenet et al., 2014; Komorowski et al., 2015; Komorowski et al., 2018). Particularly concerning the report of fresh, unaltered, glassy andesite which was taken as evidence for the

presence of new magma close to the surface and that the eruption was escalating rapidly (Marinelli, 1976; Brousse et al., 1977; Heiken et al., 1980). This observation had a major influence on the scientific management of the crisis, though ultimately the material was identified as non-juvenile clasts removed from a pumice fallout deposited during the 1530 CE eruption (Boudon et al., 2008; Komorowski et al., 2008).

There is also some debate on the cause of this eruption with two models proposed. The more widely accepted model relates the phreatic eruption to a 'still-born' magmatic event (Feuillard et al., 1983). Evidence for this model is provided by the depth of seismicity at ca. 6 km, consistent with the depth of the magma reservoir and SO₂ and Cl signatures which were magmatic in origin. The migration of earthquake hypocentres from depth towards the shallower system over a few hours was also observed and considered to support this model (Feuillard et al., 1983; Villemant et al., 2005; Boichu et al., 2011; Li et al., 2016). Ruzié et al. (2012) suggest new magma is being continuously injected into a shallow magma reservoir at ca. 6 km based on modelling of the flux of noble gas isotopes (⁴He/³He; R/Ra) in hydrothermal fluids and on petrological analysis of the 1530 CE eruption deposits (Semet et al., 1981; Pichavant et al., 2018). Magmatic gases are buffered by the hydrothermal system but an increase in heat flux and migration of chemically reactive fluids in the hydrothermal system are responsible for the sealing of the host-rock and resulting pressurization of the system leading to the phreatic activity observed. The injection of magma into the reservoir is interpreted as the triggering source of several unrest episodes in La Soufrière de Guadeloupe's history including new pulses in 1992, 1997-1998 (Villemant et al., 2014) and 2018 (Moretti et al., 2020).

However, Zlotnicki et al. (1992) proposed that new magma arrival is not required for a phreatic eruption to occur. Therefore, hydrothermal activity alone, with deposition of impermeable clay minerals that seal of fractures combined with high fluid circulation can result in pressurization of aquifers and phreatic eruption. Moune et al. (2022) also discuss this model for generating phreatic eruptions in the context of the more recent unrest. Independent of the exact mechanism required to generate the phreatic event of 1976-77, all gas data and the hydrothermal fluid C, He and Cl isotopic ratios indicate a persistent magma reservoir degassing and supplying fluids and heat to the shallow hydrothermal system (Brombach et al., 2000; Ruzié et al., 2012; 2013; Allard et al., 2014; Jean-Baptiste et al., 2014; Villemant et al., 2014; Tamburello et al., 2019; Inostroza et al., 2022a, b; Moretti et al., 2020a, b; Moune et al., 2022).

Following the 1976-77 eruption, monitoring of this volcano was increased to include continuous seismic and geodetic monitoring (using global navigation satellite system; GNSS), gas plume monitoring, meteorological networks, periodic extensometric surveys of lava dome fractures, fumarole gas and thermal spring sampling and thermal monitoring (OVSG-IPGP, 1999–2023;

Komorowski et al., 2005; Jacob et al., 2005; Beauducel, 2006; Villemant et al., 2005; 2014; Moretti et al., 2020a,b; Jessop et al., 2021; Moune et al., 2022; Komorowski et al., 2022). This allowed decreasing activity to be observed from 1984, with minimal activity observed through the 1980s until May 1992 when seismic swarms and a new degassing phase began with summit fumarole reactivation (Zlotnicki et al., 1994; Komorowski et al., 2001; Komorowski et al., 2005; OVSG-IPGP, 1999-2023). Over the next five years fumarolic activity extended at the summit, and then more recently along its eastern flanks, and to the top of the lava dome with the reactivation of three fumaroles (OVSG-IPGP, 1999-2021; Komorowski et al., 2005; Tamburello et al., 2019; Jessop et al., 2021). Late 1997 and early 1998 marked the onset of highly acidic chlorine-rich fluids degassing, which has continued till present day (Komorowski et al., 2005; OVSG-IPGP, 1999-2023; Villemant et al., 2014; Moretti et al., 2020a,b).

Seismic activity is characterised by numerous, low magnitude (M <1), high-frequency volcano-tectonic earthquakes which have been observed to increase in frequency and rate with twenty felt volcanic earthquakes since 1992, including ten since 2013 (Komorowski et al., 2005; Moretti et al., 2020a). Between April 2017-December 2018 unrest reached the highest level since 1976-77 (Moretti et al., 2020a), with a peak in seismicity observed on 27 April 2018 when a M 4.1 earthquake was felt by the Basse-Terre population, the largest earthquake in 42 years (OVSG-IPGP, 1999-2023; Moretti et al., 2020a).

Changes in gas chemistry were also detected before and after the April 2018 earthquake. Low CO_2/H_2S and SO_2/H_2S ratios were observed until November 2017 when a strong chemical perturbation occurred. Perturbations at the time of the earthquake resulted in high SO_2/H_2S , CO_2/CH_4 , H_2/H_2O and CO/CO_2 and He/CH_4 recorded by MultiGas and Giggenbach bottles (Moretti et al., 2020a,b; Moune et al., 2022). From June to December 2018 a decrease in SO_2/H_2S and CO_2/H_2S ratios was then observed. These ratios indicate a pulse of fluid with deep hydrothermal/magmatic origin heated and pressurised the hydrothermal system (Moretti et al., 2020a).

This episode period of accelerating unrest is interpreted as a failed phreatic eruption triggered by the ascent of heat and fluids from the deep hydrothermal and magmatic system to shallow depths (Moretti et al. 2020). Two hypotheses are formulated by Moretti et al. (2020a): [1] The deep magmatic fluids, stored at mid- to low-crustal depths in the mush system, generated an upstreaming of magmatic gases through the mush system and the crystallizing magma reservoir. This process leads to cyclic rejuvenation of the magma and exsolution of dissolved volatiles that are released into the hydrothermal system and cause heating and pressurisation. [2] Episodic fresh injections of basaltic magma from mid-crustal depths into the shallow magma reservoir of La Soufrière de Guadeloupe, located between a depth of 5.1 and 8 km triggers the pulsatory ascent of high-temperature and high-

pressure magmatic fluids into the hydrothermal system. This causes heating and pressurisation that may exceed the tensile strength of the rocks and lead to a phreatic eruption.

However, for both hypotheses, Moretti et al. (2020a) show that the multiparameter unrest data recorded prior to and after the M 4.1 earthquake, indicate that the high degree of fracturing and permeability of the dome allowed fluid pressure to be released laterally, on pre-existing deep tectonic discontinuities of the upper regions of the Grande-Découverte-La Soufrière volcanic complex (Moretti et al., 2020a). Moreover, Moretti et al. (2020a) concluded, regardless of which of these hypotheses is more realistic, the reoccurrence of unrest sequences could escalate to a magmatic eruption. This scenario would result from the presence of either; a rejuvenated magma at shallow depth (ca. 3 km below the summit) resulting from stalled small intrusions (Villemant et al., 2014), or injections of fresh undegassed magma from depth resupplying the shallow magma storage zone of the upper mush system.

Measurements of temperature and mass flux at fumaroles and thermal springs and ground temperature measurements shows that between 2010 and 2020 widespread ground heating of the summit occurred with an increase of the heat output from 0.2 ± 0.1 MW to 5.7 ± 0.9 MW (Jessop et al., 2021). The total heat flux density has also increased over the 2010 - 2020 period from 326 ± 69 W/m² - 403 ± 24 W/m², indicating an increase in thermal intensity at the summit. These changes are related to the spread of fumarolic sites over the dome and also the propagation of thermal anomalies on the summit. The observed increases in temperature, mass and heat flux correlate well with the observed accelerating seismic and degassing unrest of La Soufrière de Guadeloupe over the last decade. On the basis of this measured heat loss per unit (heat flux density, W/m²), La Soufrière de Guadeloupe is one of the most intense heat emitters globally among volcanic domes with an active hydrothermal system (Jessop et al., 2021).

Looking more closely at the long term unrest at La Soufrière de Guadeloupe, particularly at the rate of fracture opening and evolution of the permeability of the system through degassing and gas ratios, could be interpreted as cycles of sealing and reopening of the hydrothermal system (Moune et al., 2022) For example, in March 2017 during a phase of increased permeability, liberation of native S and sulphate and resulting increase of H₂S degassing and a decrease in the CO₂/H₂S ratio could indicate the release of the seal which prevented escalation to a phreatic eruption (Zlotnicki et al., 1992; Moune et al., 2022). Despite this, the cycle of sealing and reopening of fractures and transfer of heat from a lower aquifer, to an upper one (with high fluid circulation) raises concerns for a future phreatic eruption (Zlotnicki et al., 1992; Moune et al., 2022). As the shallow hydrothermal system is hosted in the hydrothermally altered core of the dome (Heap et al., 2021a; 2021b; 2022a; 2022b), any pressurisation may reduce friction and increase pore pressure along mechanically weak pre-existing

Formatted: Font: +Body (Calibri), 11 pt

structural discontinuities. This may lead to a partial edifice collapse with potentially devastating consequences (e.g., Peruzzetto et al., 2019; Heap et al., 2021b). Such edifice collapses could occur without the involvement of magma, as observed in the La Soufrière de Guadeloupe stratigraphic record (Komorowski et al., 2005; Rosas-Carbajal et al., 2016). These collapses are associated with moderate laterally directed explosions (up to VEI2) that can generate turbulent pyroclastic density currents of limited extension (< 5 km) as described for the 1797-1798, 1836-1837, and 1976-1977 phreatic eruptions (Komorowski et al., 2005; Rosas-Carbajal et al., 2016).

4.3 Dominica

Dominica has nine active Holocene volcanic centres spread across the island which makes it one of the highest concentrations of active volcanoes in the world (Lindsay et al. 2005; Mayer et al., 2017). These volcanoes have produced the highest erupted magma volume in the LAA (40 km³; Wadge 1984; 1986; Macdonald et al., 2000; Di Napoli et al. 2014; Mayer et al., 2017). Only one recent eruption is recorded on Dominica, but unrest in the form of seismicity and hydrothermal activity has been recorded for the nine volcanic centres. The Valley of Desolation-Boiling Lake area is one of the more active centres and experiences vigorous hydrothermal activity (Sapper 1903; Robson and Wilmore 1955; Lindsay et al., 2005; Mayer et al., 2017) and is monitored regularly by UWI-SRC.

The two most recent eruptions on Dominica have occurred from the Valley of Desolation-Boiling Lake area in 1880 and 1997, with neither eruption witnessed (Lindsay et al., 2005; Fig 1). The 1880 eruption was a large phreatic eruption with ash covering 55 km², resulting in a slight ash fall 19 km out to sea and the generation of lahars (Nicholls et al., 1880b). In comparison, the phreatic eruption occurring on 8th – 9th July 1997 was very small magnitude, however, as this eruption was unobserved little is known about the dynamics. Subsequent investigation reported non-altered lava, hydrothermally altered igneous minerals and hydrothermal minerals present (Komorowski and Hammouya, 1998). This eruption may have been triggered by the occurrence of several landslides. Fumarolic vents were observed to be covered by landslide deposits, which has been hypothesised to have resulted in pressurization of the hydrothermal system and produced a phreatic eruption (James, 1997; Komorowski and Hammouya, 1998; Lindsay et al. 2005; Mayer 2017). The Boiling Lake itself experiences considerable water level and temperature variations and experienced a small explosion of CO₂ and other gases in 1901, killing two people (Ober 1880; James 1988).

Activity at the other complexes varies greatly, with the majority of seismic and hydrothermal activity occurring on the south of the island (Lindsay et al., 2005; Fig 1). The Plat Pays volcanic complex, which is mainly comprised of lava domes, experiences a high number of seismic swarms and fumarolic activity, this complex was active as recently as 450 years ago. Also, in the south of the island are the

Morne Anglais and Morne Watt complexes which have a history of explosive eruptions and experience regular seismic swarms (Lindsay et al., 2005; Fig 1). One of the potentially most dangerous complexes is the Wotten Waven complex, which has a history of large explosive eruptions and produced the Roseau Tuff. This complex experiences hydrothermal and fumarolic activity and a future explosive eruption has the potential to affect most of Dominica (Lindsay et al., 2005).

In the north of the island the Morne Diablotins and Morne Aux Diables complexes also experience considerable periods of unrest (Fig 1). Though no historical eruptions are recorded from these complexes, and the majority of seismicity occurs in the south of the island, several periods of increased seismic activity have been recorded in 1841, 1893, 2000 and 2003 (Lindsay et al., 2005).

Finally, the Trois Pitons and Grand Soufriere Hills complexes are the least active complexes and have no evidence for recent eruptions (Lindsay et al., 2005; Fig 1). However, they are poorly studied and do still experience periods of increased seismic activity. The eruptive record is poorly understood, particularly at Grand Soufriere Hills, and until new data is available on the eruptive history, the complex is considered active (Lindsay et al., 2005).

All of Dominica's volcanoes are at the green volcanic alert level and continue to be monitored (UWI SRC Scientific Updates, 2001-22). A background level of seismicity is recorded with occasional swarms of elevated seismicity which, though significant, are considered part of the normal pattern of activity (UWI SRC Scientific Updates, 2001-22). Volcanic unrest has in the past been observed in northern (Morne aux Diables) and southern Dominica (Plat Pays Volcanic Centre). Swarms occurring in the southern complexes, particularly Morne Plat Pays and Morne Anglais, which are the youngest volcanoes on the island, are particularly significant as this is considered the most likely site of the next eruption (UWI SRC Scientific Updates, 2001-22).

4.4 Montagne Pelée, Martinique

The eruptive record of Montagne Pelée shows a history of sub-Plinian to Plinian and dome-forming eruptions (Westercamp and Traineau, 1983; Carazzo et al., 2012; Michaud-Dubuy, 2019; Michaud-Dubuy et al., 2019; Boudon et al., 2015; Boudon and Balcone-Boissard, 2021). Many of the 8 Plinian eruptions of the last 9000 years at Montagne Pelée (e.g., P1 eruption at ca. 1350 CE; P2 eruption at ca. 330 CE, P3 eruption at ca. 79 CE) are thought to be associated with 20 – 30 km high columns which underwent collapse and produced pyroclastic density currents (Carazzo et al., 2012, 2019, 2020; Michaud-Dubuy et al., 2019). At least 5 of the numerous phases of eruptions in the last 2000 years are associated with lava dome growth and collapse (Carazzo et al., 2019, 2020; Michaud-Dubuy, 2019; Boudon and Balcone-Boissard, 2021) along with violent laterally directed explosions at the base of the dome. These explosions produced devastating, highly energetic and mobile pyroclastic density

currents with a laterally spreading, dilute flow, as well as valley-channelled denser flows (Lacroix, 1904; Perret, 1935; Boudon et al., 2005; Boudon and Balcone-Boissard, 2021) as exemplified by one of the world's most devastating eruptions that occurred on 8th May 1902.

Prior to this eruption, a repose period of three centuries was observed. This was then interrupted by two short-lived phreatic eruptions in 1792 and 1851-52 (Tanguy, 1994; Boudon et al., 2005). Following these minor eruptions activity, a new period of unrest began in 1889 in the form of renewed fumarolic activity reaching a peak in 1902 (Chrétien, 1983; Chrétien and Brousse, 1988; Boudon et al., 2005). Seismic activity also increased, inferred from the breaking of submarine cables due to submarine landslides and mudflows and the increasing number of earthquakes felt by the population of St Pierre. The onset of eruptive activity began with phreatic eruptions on $23^{rd} - 25^{th}$ April 1902 which increased in intensity and transitioned to phreatomagmatic activity, perhaps as early as the 2^{nd} or 3^{rd} May. Activity transitioned to magmatic activity on the night of 5^{th} May, and a large glowing dome was seen on the night of $6^{th} - 7^{th}$ May 1902, and continued to grow rapidly (Lacroix, 1904; Tanguy, 1994; Tanguy, 2004; Boudon et al., 2005; Boudon and Balcone-Boissard, 2021).

The rapid rise of pressurized hot hydrothermal fluids and groundwater led to the sudden drainage of the summit crater lake, causing devastating lahars that killed 23 people on 5th May 1902 in St Pierre. Continuing explosive phreatomagmatic activity triggered new lahars during the night of 7 – 8th May that destroyed the town of Le Prêcheur killing another 400 people (Tanguy, 1994). Sudden decompression of the over-pressurised and rapidly growing lava dome resulted in a small vertical column but a large laterally-directed explosion on 8th May 1902 (Lacroix, 1904; Tanguy, 1994; Boudon and Lajoie, 1989; Boudon et al., 1990; Boudon et al., 2005; Boudon and Balcone-Boissard, 2021. This produced a very mobile pyroclastic density current which expanded rapidly and moved across topographic ridges as a high-energy, low-density pyroclastic surge (Boudon and Lajoie, 1989; Boudon et al., 1990; Bourdier et al., 1989). More concentrated block-and-ash pyroclastic flows rich in solid material from the dome were channelled in numerous valleys down to the coast. These high-velocity and highly turbulent surges caused the complete destruction of St Pierre and the death of 28,000 people on 8th May 1902 (Lacroix, 1904; Tanguy, 1994; Tanguy, 2004; Bourdier et al., 1989; Boudon and Lajoie, 1989; Boudon et al., 1990; Boudon et al., 2005; Brown et al., 2017; Gueugneau et al., 2020; Boudon and Balcone-Boissard, 2021).

Following this deadly phase, activity remained high but intermittent with strong vertical eruptions and further concentrated, high-energy, turbulent pyroclastic density currents which again affected St Pierre on 20th and 26th May, 6th June, 9th July and 30th August 1902. The 30th August flow destroyed the towns of Morne Rouge and Ajoupa Bouillon which caused an additional 1500 - 2000 deaths (Brown et al., 2017). During this explosive phase, a vertical Vulcanian explosion on 9th July occurred on the

lava dome, producing a small volume pumiceous fallout and an eruption column that collapsed to generate a concentrated, channelised pyroclastic density current (Boudon and Lajoie, 1989; Bourdier et al., 1989; Boudon et al., 1990; 2005; Boudon and Balcone-Boissard, 2021). Following this initial explosive phase, the eruption proceeded until 1905 with effusive dome and lava spine growth (Tanguy, 1994; Boudon et al., 2005; Boudon and Balcone-Boissard, 2021). This continued to produce numerous block-and-ash pyroclastic density currents from gravitational dome collapse. The currents were channelled in valleys to the south and south-west of the volcano without overflowing.

This 1902-1905 eruption highlights the long periods of unrest which can be observed preceding an eruption, in this case unrest began in 1889 and continued to build to a magmatic eruption in 1902, 13 years after the onset of phreatic unrest. In comparison, the less destructive eruption of 1929 had only a couple of months of felt unrest, yet followed a similar sequence of events as the 1902 eruption. The 1929 eruption began with phreatic eruptions followed by the main explosive magmatic phase, which was followed by dome building activity and then a decrease in activity until the eruption ended in 1932 (Bourdier et al., 1989). This eruption was less powerful compared to the 1902 eruption, and as a result the impact on Martinique was much less severe (Bourdier et al., 1989).

As with the current Soufrière Hills Volcano, Montserrat eruption (1995 - ongoing), the 20th century eruptions of Montagne Pelée eruption also provides an account of transition in styles with phreatic and explosive and effusive magmatic activity observed during one eruption. Finally, the 1902 eruption in particular, reminds us of the continuing hazards posed by active LAA volcanoes.

Montagne Pelée is currently experiencing a new phase of volcanic unrest which began in late December 2018. This was observed by the network which recorded a swarm of 17 deep, distal, volcano-tectonic (VT) earthquakes (the hypocentral distance is ≤ 25 km, depth between 10-20 km below sea level) as well as a swarm of shallow-depth (down to 4 km depth) volcano-tectonic earthquakes located on the volcano (Fontaine et al., 2021; 2022). At the time the distal VT seismicity had not been entirely recognized as being of volcanic origin. Therefore the shallow-depth VT seismicity was interpreted as evidence for a reactivation of the hydrothermal systems, which is not necessarily associated with the arrival at depth of magmatic fluids.

In November 2020, the seismic unrest accelerated with respect to the rate and energy of shallow-depth, proximal VT seismicity but also, for the first time, of low frequency, volcanic seismicity. Together this indicated the onset of an increased circulation of pressurized hydrothermal fluids. This unprecedented volcanic unrest prompted the Observatoire Volcanaologique et Sismologique de Martinique (OVSM-IPGP) to recommend an increase to the yellow volcanic alert level to the authorities in charge of civil protection. This was implemented by the authorities on 4th December

2020 (OVSM-IPGP, 2020-2022). In addition, 41 hybrid and 25 long-period seismic signals have been recorded up to the time of writing on 1st September 2022 (OVSM, 2020-2022; Fontaine et al., 2021; 2022)

Signs of the current unrest have been detailed in OVSM, 2020-2022 and Fontaine et al., (2021; 2022), these signals are as follows: [1] an ongoing perturbation of the hydrothermal system, perhaps related to the circulation of hot and pressurized fluids of hydrothermal and/or magmatic origin, observed via the seismicity with high and low frequencies content. No felt earthquakes have been reported since the onset of unrest, though the number of VTs is above the base level recorded between 1st January 1999 and 1st January 2019; [2] strongly degraded, browned and dead vegetation zones observed in 2021 on the southwest flank of the volcano which show a pulsatory increase and decrease in size; [3] a minor deformation from June 2021 to June 2022 is revealed by continuous GNSS data, best modelled as a source of inflation located about 1 km below and slightly SW of the summit, above the hydrothermal system; [4] the detection of an area of underwater gas emission at shallow depths since June 2021.

The ongoing unrest features most likely reflect the ascent of a limited volume of deep magmatic fluids which reinvigorated the shallow hydrothermal circulation. Though no surface fumarolic activity is observed, extensive monitoring of this system is still required given the fact that there is no pre-eruptive unrest monitored by a multiparameter network. Although an extended period of 13 years preceded the major eruption of Montagne Pelée in 1902, we cannot expect that this is a characteristic of magmatic eruptions at Montagne Pelée after extensive times of quiescence.

4.5 Soufrière St Vincent

Soufrière St Vincent is the most active subaerial volcano in the Lesser Antilles due to numerous recent eruptions (Table 1). The major historic eruptions of 1440, 1580, 1718 and 1812, and recent eruptions of 1902-03, 1971-72, 1979 and 2020 - 21 are well documented, however, the prehistoric eruptive history is less well known. The recent eruptive history reveals a range of activity from major explosive phases to periods of completely effusive dome growth (e.g., Anderson and Flett, 1903; Aspinall et al., 1973; Shepard et al., 1979; Robertson, 1992; Robertson, 1995; Cole et al, 2019; Fedele et al., 2021; Joseph et al., 2022). Two additional prehistoric eruptions (1580 and 1440 CE) suggest a cyclicity with repose period ranging between 77 and 140 years that appears to be systematically decreasing (Cole et al 2019).

The 1902-3 eruption was the deadliest eruption recorded for St Vincent with 1500 deaths (Pyle et al., 2018; Table 1). As with the 1902 Montagne Pelée eruption, unrest prior to the 1902 Soufrière St Vincent began with an increase in seismic activity. However, unlike Montagne Pelée's extended period

of unrest, increases in seismic activity are only reported from 1901, one year prior to the eruption (though a longer period of unrest, with earthquakes going unfelt by the population, cannot be discounted (Pyle et al., 2018)). Seismic activity culminated in phreatic eruptions which transitioned into a violent magmatic eruption producing pyroclastic density currents and lahars (Anderson and Flett in 1903; Roobol and Smith, 1975; Pyle et al., 2018). The eruption continued with intermittent vulcanian explosions until March 1903 (Roobol and Smith, 1975; Pyle et al., 2018).

In comparison, a completely effusive eruption was observed in 1971-72. This eruption saw the aseismic emplacement of a basaltic-andesite dome, a direct contrast to the major explosive eruption observed in 1902 (Aspinall et al., 1973; Shepard et al., 1979; Robertson, 1992). Explosive activity began 13th April 1979 following elevated seismicity and lasted for 13 days until 26 April. The explosive phase of the eruption consisted of 11 vulcanian explosions that produced eruptions columns up to 18 km. Pyroclastic flows affected several valleys surrounding the volcano, but only reached the sea at Larikai valley. The explosive phase of the eruption was followed by six months of effusive dome growth (Shepard et al., 1979; Robertson, 1995).

The most recent eruption of Soufrière St Vincent began in December 2020, making this the most recent period of volcanic activity in the Lesser Antilles (Global Volcanism Program, 2021; Joseph et al., 2022). This eruption began with an effusive phase on 27th December 2020 with dome growth in the south-west sector of the crater floor, adjacent to the 1979 dome. Increasing seismicity culminated in April 2021 with a transition from effusive to explosive behaviour, following three months of dome growth. On recommendation from the scientists from the Seismic Research Center (UWI Trinidad) the volcanic alert level was raised by the authorities from orange to red on the afternoon of 8th April 2021. This is the highest level on a four-level scale (UWI-SRC Scientific Updates, 2020-21). The increase in alert level was followed that day by the onset of rapid evacuations from the red zone (Joseph et al., 2022). The first explosion occurred on the morning of 9th April and was vulcanian in nature. This was then followed by a pause of roughly 5 hours after which sub-Plinian activity began, lasting until the 11th of April, when the first pyroclastic density currents appeared. This was followed by a period of pulsing, explosive activity that continued for the next 20 hours. Between 9th April and 22nd April 2021, 32 identifiable explosions (using seismicity, satellite imagery and visual observations) occurred with eruption columns reaching up to 16 km. After the initial intense phase of activity, discrete vulcanian explosions continued with decreasing frequency and energy (UWI SRC scientific updates 2020-21; Global Volcanism Program, 2021; Joseph et al 2022).

The explosions were associated with ashfall and pyroclastic density currents with lahars occurring later after heavy rainfall. The explosions produced significant damage to the northern parts of the island with tephra accumulation leading to collapse of buildings and destruction of crops. In May 2021, the

alert level was reduced to orange, though the volcano continued in a state of unrest with escalation in activity possible with little warning (UWI SRC scientific updates 2020-21). No casualties occurred from the eruption but with >16,000 people evacuated from the North of the island, this eruption will no doubt have socio-economic impacts on the population of St Vincent.

Through June and July 2021 activity continued to decline, thermal anomalies continued to be detected on the crater floor and were interpreted to be from a small body of magma remaining close to the floor of the Summit Crater (UWI SRC scientific updates 2020-21). Along with thermal anomalies, daily seismic activity and substantial degassing continued to occur with persistent steam emissions as the dominant observable feature, indicating the system was still in unrest. During August 2021 heavy rainfall resulted in lahars in most of the valleys on the volcano, showing the volcano still posed significant hazards. In September 2021, the alert level was reduced to yellow given that visual observations confirmed that no major changes had occurred in the crater since the end of explosive activity in April. At the end of 2021 and beginning of 2022 seismic activity continued at a low level with no significant deformation recorded since May 2021. In February 2022 plume chemistry showed decreasing SO₂ and CO₂ concentrations and by March the levels had become lower than the detection threshold, as observed in 2020 pre-eruption.

The latest update on the volcano was in March 2022 when seismic activity was reported to have reached a minimum, no significant change in deformation signal had been observed and no change in gas composition has been observed in the plume. This activity is considered to be at levels similar to background activity recorded prior to the 2020 – 2021 eruption and the alert level was lowered to green.

4.6 Kick 'em Jenny

The submarine volcano Kick 'em Jenny has erupted 14 times in the 20th and 21st centuries, making this the most active volcano in the LAA (Figure 5). The most recent eruption occurred in 2017, following this eruption the alert level was reduced to yellow (UWI SRC scientific updates 2020). This alert level has remained at yellow due to periods of seismic unrest being recorded (UWI SRC scientific updates 2020).

Prior to the 2001 eruption, Kick 'em Jenny eruptions were not associated with precursory seismicity, as far as is known (UWI SRC scientific updates 2020). The 2001 eruption marked a change in behaviour, with this and the following 2015 and 2017 eruptions associated with precursory seismicity. Following the 2017 eruption several periods of high level seismic unrest have been recorded. The most recent period of unrest occurred from April to June 2020, which included >1000 volcanic earthquakes with a maximum magnitude 3.1 earthquake recorded (UWI SRC scientific updates 2020).

This period of unrest is interpreted to relate to magma intrusion or pressure changes (due to crystallisation or degassing) (UWI SRC scientific updates 2020). It is also hypothesised the system may have experienced sufficient magma recharge to generate eruptions without further high level seismicity, as observed for the pre-2001 eruptions. However, further periods of seismic unrest without eruption are also considered likely (UWI SRC scientific updates 2020).

5 Discussion

5.1 How Reliable is the Melt Inclusion Data? 5.1 How Reliable is the Melt Inclusion Data?

MIs can undergo significant post entrapment modifications (PEM) which can result in changes to the composition of the MI (e.g., Steele-Macinnis et al., 2011; Wallace et al., 2015; Cannatelli et al., 2016). In order to ensure the MIs are representative of the original melt care must be taken when choosing the MIs, and also when processing the data.

The majority of studies have avoided or discarded MIs with obvious signs of post entrapment—crystallization (PEC), cracks or bubbles (e.g., Mann et al., 2013; Cooper et al., 2020; Metcalfe et al., 2022; Supplementary datasheet 2). This ensures the MIs have experienced minimal PEMs and the composition has not been altered. For studies which report PEC, MIs with >10% PEC have been discarded (e.g., Camejo-Harry et al., 2019; d'Augustin et al., 2020). This leaves some MIs in the dataset presented here which have experienced <10% PEC, however, PEC has been shown to have negligible effects on both major and volatile elements for up to 11% PEC (Moretti et al., 2018). (Supplementary datasheet 2). Bubbles can also have a major impact on the volatile content, particularly CO₂ with up to 90% CO₂ sequestered in th bubble (e.g., Moore et al., 2015; Venugopal et al., 2020). In most studies, mis with bubbles were not analysed (e.g., Balcone-Boissard et al., 2018; d'Augustin et al., 2020). In cases where they were analysed, care has been taken to ensure the bubble size and volatile concentration did not correlate and the volatile contents were comparable to MIs without bubbles present (Supplementary datasheet 2).

Many studies have also included additional checks on the MIs to ensure the MI has experienced minimal PEM. For example, studies which report bubbles in the MIs ensure lower H₂O and CO₂ values are not associated with larger bubbles (e.g., Melekhova et al., 2017). Balcone-Boissard et al. (2018) ensure their MIs were volatile saturated by comparing CO₂ content of melt inclusions with increasing crystallization, shown through increasing contents of incompatible trace elements (Wallace et al., 1999; Blundy and Cashman, 2008). d'Augustin et al. (2020) also show minimum H+ diffusion by comparing H₂O content with Li content. The effect of H+ diffusion has also been ensured to be minimal

Formatted: Font: +Body (Calibri), 11 pt

Formatted: Normal (Web), Space Before: 0 pt, After: 0 pt

Formatted: Font: (Default) +Body (Calibri)

Formatted: Font: (Default) +Body (Calibri), 11 pt

Formatted: Font: (Default) +Body (Calibri)

Formatted: Font: (Default) +Body (Calibri)

through analysis of deuterium (e.g., Metcalfe et al., 2022; Bouvier et al., 2010b), with MIs outside the accepted range of <u>\delta D</u> values discarded. Finally, ensuring the MIs fall in the same liquid line of descent can provide assurance that there has been minimal PEM affecting the inclusions.

Formatted: Font: (Default) +Body (Calibri), 11 pt, Not

Corrections and checks to the MIs have been applied by: Toothill et al., 2007, Bouvier et al., 2010 a,b, Melekhova et al., 2017, Balcone-Boissard et al., 2018, Camejo-Harry et al., 2019, Cooper et al., 2019 d'Augustin et al., 2020, and Metcalfe et al., 2022 (Supplementary dataset 2). However, for the Martel et al., 1998, Mann et al., 2013 and Cooper et al., 2020 may have a higher error on pressure estimates (Supplementary dataset 2). Based on the checks performed by the studies included here, and the fact that MIs have minimal PEC and are not associated with cracks or Fe-Ti oxides we can be confident that the MI dataset presented here have experienced minimal PEM. This indicates the MIs provide good preservation of the original major and volatile composition.

Formatted: Font: +Body (Calibri), 11 pt

5.22 Controls on Along Arc Variations

Slab structure controls are also hypothesised to influence the central portion of the LAA. Slab age does not vary greatly along strike (Cooper et al., 2020; Braszus et al., 2021) and instead: (1) sediment input (Plank and Langmuir, 1998; Carpentier et al., 2008), (2) subduction of the Tiburon and Baracuda bathymetric ridges (Bouysse and Westercamp, 1990) and, (3) subduction of strongly hydrated fracture zones (Schlaphorst et al., 2019; Cooper et al., 2020; Bie et al., 2022) have been hypothesised to control along arc variations (e.g., Allen et al, 2019). The increased presence of water in the subduction zone lowers the melting point of the rocks promoting melt genesis. Fracture zones have recently been proposed to have a primary control on along arc variations in various subduction zones (e.g., Venugopal et al. 2020), but also in the LAA, in particular the Marathon and Mercurius fracture zones which underlay the Northern and Central LAA (Müller et al., 2019; Cooper et al., 2020; Bie et al., 2020; Fig. 6).

Cooper et al. (2020) demonstrated this through $\delta^{11}B$ studies of melt inclusions across the arc with higher $\delta^{11}B$ values observed in the Central Arc (Fig 6) related to fluids from serpentine dehydration. In comparison, $\delta^{11}B$ values in the Northern and Southern arc are related to fluids from altered oceanic crust and sediment dehydration. The higher $\delta^{11}B$ values in the Central Arc coincide with the location of the Marathon and Mercurius fracture zones subducted beneath the Central Arc. These fracture zones most likely host the serpentine and supply substantial volumes of fluid to the Central Arc (Fig 6). This suggests that the along arc compositional variation and magmatic productivity is controlled by the distribution of subducted serpentine (Cooper et al. 2020). In turn, these variations, will result in

variations in magma storage due to changes in density contrasts and influence the ascent of the magma, volatiles exsolving will reduce the density further until the neutral buoyancy point is reached. This is particularly important when considering the Central Arc which has the highest magma productivity, shallowest storage depths and the largest number of volcanoes in a state of unrest (Fig 6).

The distribution of serpentine in the slab is hypothesised to control magma productivity and crustal thickness (Fig 6). This could also relate to the variation in composition observed along the arc with the Northern and Central (including St Lucia) arcs erupting generally more evolved compositions and the Southern Arc producing less evolved compositions and dominated by basalts and basaltic andesites (Fig 6). The correlation between the eruption of evolved magmas and the thicker crust is hypothesised to occur due to basaltic magmas becoming more likely to pond as the crust thickens, allowing further fractionation to more evolved compositions (Baker, 1982; Devine, 1995; Macdonald et al., 2000; Fig 6). This suggests that the homogenous composition produced from a narrow range of shallow storage depths in the central arc, is due to the thicker crust which is allowing for the ponding and fractionation of basaltic magmas (Fig 6).

Subsequently, magma composition, which is at least partly controlled by density contrasts, crustal-thickness, magma productivity and serpentine distribution, is a first order control on eruption style. This is observed in the Central arc which produce evolved compositions and large volume, explosive, caldera eruptions, dome building eruptions and associated voluminous pyroclastic density current deposits from stratovolcanoes (Macdonald et al., 2000; Lindsay et al., 2013; Smith et al., 2013; Bezard et al., 2014; Howe et al., 2015a; Lindsay and Robertson, 2018; Fig 6).

In contrast, the thinner crust in the Southern Arc which allows the eruption of more basaltic magmas erupting in explosion craters and mafic lava flows, with large dome-forming eruptions being less common (e.g., Arculus, 1976; Brown et al., 1977; Thirlwall and Graham, 1984; Robertson, 2003; Lindsay and Robertson, 2018; Fedele et al., 2021).

5.32 Magma Composition, Storage and Controls on Eruption Style

5.32.1 Magma Chemistry

The Grenada magmas are the most primitive and are particularly silica-poor and could represent a potential parental magma composition which would fractionate to produce the suites of magma observed across the Arc. The whole rock compositions in equilibrium with a primitive magma are shown on Figure 3, and plot below the FeO/MgO ratio corresponding to olivine Fo_{90} , using $Kd^{Ol-liq} = 0.3$ (e.g., Melekhova et al., 2019). Using the compositions of the primitive Grenada whole rock we

Formatted: Font: +Body (Calibri), 11 pt

Formatted: Tab stops: Not at 2.01"

provide two models of fractional crystallisation starting at pressures of 300 MPa (White et al., 2017) using RhyoliteMELTS v1.2.0 (Fig 3; Ghiorso and Sack, 1995; Gualda et al., 2012).

In the first model (A), the starting composition is the average of the most primitive whole rock compositions (FeO/MgO <0.7; Fig 3). In the second model (B), we used the average of the most primitive whole rock compositions with the highest CaO/Al₂O₃ ratio. The same input parameters were used for both starting compositions which included a starting pressure of 300 MPa, a starting temperature of 1200°C (liquidus calculated by MELTS) and an oxygen fugacity buffered at NNO (stamper et al., 2014). The melt was then cooled and decompressed in three iterations due to failed convergence. The iterations were completed at increasing dP/dT (details in supplementary datasheet 32), determined by the decompression and cooling intervals. This simulated fractional crystallisation involving phases including olivine, plagioclase, orthopyroxene, clinopyroxene, amphibole, hornblende and spinel (supplementary datasheet 32). This modelled assemblage is coherent with the observed assemblage in whole rock samples across the LAA.

The fractional crystallisation models predict non-linear liquid lines of descent which both reproduce the general trend of the LAA whole rock data. This indicates the LAA magmas are related to one another by fractional crystallisation, and the differentiation trend observed can be explained by fractionation of a primitive melt with a composition similar to the most primitive Grenada eruption products (Fig 3). However, there is a large spread of data, indicating magma mixing and crustal contamination are also occurring to produce the trends within the individual systems. For example, minor assimilation of crust or sediments is observed in St Lucia and Martinique magmas (e.g., Bezard et al., 2015) and mixing textures observed in Guadeloupe (e.g., Boudon et al., 2008).

The magmas from individual volcanoes are often compositionally homogenous across long lasting eruptions (e.g., Montserrat) and across several eruptions (e.g., Guadeloupe). For the volcanoes which have been most recently active (i.e., those in the central arc, Montserrat and St Vincent) the eruption products are described as having restricted bulk compositions and few systematic compositional changes. Together this indicates the 'active region' of the magma mush system being tapped and supplying eruptions has remained consistent in composition and also stable. Indeed, in their study of CO₂-SO₂-H₂S gas emissions from Soufrière Hills in Montserrat, Edmonds et al. (2010) demonstrated that released gases must result from the mixing of shallow volatile-depleted rhyolitic gases with deep volatiles supplied by unerupted underplating mafic magma (basaltic andesite).

Water content across the LAA from melt inclusions varies greatly, with large ranges observed at individual systems (Fig 6; Cooper et al., 2020). Lower water contents are generally observed in melt inclusions from the central arc, with higher water contents observed in the northern and southern

arcs (Fig 6). However, the fact that melt inclusion water contents can often be affected by processes including: magma differentiation, degassing and post-entrapment crystallization or diffusion, suggests that the observed trend may be the result of additional processes following magma differentiation. Therefore, the highest water content recorded at a given volcano is considered the best estimate of the water content (Rasmussen et al., 2022).

5.32.2 Magma Storage

At many systems along the arc the mush model is now the accepted storage model, with a transcrustal mush system often described. Looking closer at the individual systems, we can hypothesise that across the arc there are generally three levels of the mush storage system which varies in depth across the northern, central and southern arcs. Storage depths are often considered to be the depths at which the magma is at neutral buoyancy (Sparks et al., 2019), and due to the rheological properties of the magma (e.g., composition, crystal content, volatile abundance, gas/liquid ratios and temperature) which drive magma emplacement at different depths (e.g., Burov et al., 2003). However, more recently magma H₂O concentration is has been hypothesised as a major control on the storage depth (Rasmussen et al., 2022). Storage depths have in some cases been shown to be consistent with the predicted depths of water degassing and related processes (Rasmussen et al., 2022). The variations in storage depths in the LAA are also not reflected in magma storage temperature variations (Fig 6), with temperature remaining consistent across the arc. This may be due to the different methods and techniques used across the arc to calculate temperature. Bias towards measurement of one phase (e.g., cpx+liquid) and crystal rims + matrix glass, may exacerbate this and contribute to the homogenous temperature profile (Higgins et al., 2022).

Melekhova et al. (2019) use an inversion approach which combines xenolith petrology and seismic* receiver functions to present crustal structure along the LAA. This model shows four crustal layers which vary laterally (Figure 2). The magma system depths presented in the literature generally fit within layers 2 (6 - 15 km) and 3 (12 - 32 km), except for St Lucia where the lower crust system fits into layer 4 (26 - 38 km).

5.32.2.a Lower Crust (ca. >18 km, ca. >400 MPa)

Melekhova et al. (2017) infer a depth of 25 km from primitive cumulate composition of ol+cpx+sp from St Kitts which are in equilibrium with the most primitive magmas. This is in agreement with the estimates for cumulates from other islands (>15 - >30 km; e.g., Bissante, 1999; Parkinson and Arculus, 1999; Stamper et al., 2014; Fig 6). Fractionation occurs to produce magmas which ascend into the middle crustal storage zone. However, as cumulates from this lower storage level are rarely observed

Formatted: Font: +Body (Calibri), 11 pt

Formatted: Font: +Body (Calibri), Not Bold

Formatted: Font: +Body (Calibri), 11 pt

Formatted: Font: +Body (Calibri), 11 pt

Formatted: Comment Text

it is unclear whether this is applicable across the arc. Despite this, this does provide a good estimation for the deepest part of the LAA system.

5.32.2.b Mid Crust (ca. 10 - 18 km, ca. 200 - 400 MPa)

Above the lower crustal zone is a zone of mafic-intermediate magma which, depending on the system, is generally described as basalt to basaltic-andesite in composition and associated cumulates (Tollan et al., 2012; Stamper et al., 2014; Melekhova et al., 2019). The magmas stored here are often described as the parental magmas for the more evolved magmas stored in the shallow system. Again, this mid crustal part of the system is less well studied than shallower parts but is commonly reported between 10 – 18 km (Pichavant et al., 2002; Edmonds et al., 2016; Boudon and Balcone-Boissard 2021; e.g., Melekhova et al., 2017; Balcone-Boissard et al., 2018; Fedele et al., 2021; Fig 6). Within the transcrustal mush system, the parental magmas can migrate into the shallow part of the system and undergo processes including fractional crystallisation and magma mixing. For example, during the most recent eruption of Soufriere St Vincent seismicity indicates the initial activity during the explosive phase (23 - 24 March 2021) involved the shallow system (~6 km). This was then followed by deeper seismicity (~10 km depth; 5-6 April 2021) interpreted as fresh magma migrating from the mid system up into the shallow system (Joseph et al., 2022).

5.32.2.c Upper Crust (ca. <10 km, ca. <200 MPa)

The most well-defined parts of the magma systems across the arc are the shallow zones. The shallow area of the system contains evolved magmas which are often described as homogenous (e.g., Dominica, St Vincent, Guadeloupe; e.g., Fedele et al., 2021; Metcalfe et al., 2022). Magmas from this system can display homogeneity from one eruption to the next, even with considerable repose periods (e.g., Martinique, Guadeloupe). Evolved magmas are reported to extend to the mid-crust in the Northern Arc (down to 15 km), but is consistent in the Central Arc, between 6 – 9 km (e.g., Pichavant et al., 2002; d'Augustin et al., 2020; Fedele et al., 2021; Metcalfe et al., 2022; Fig 6). Less data exists for the Southern Arc, but in St Vincent there is some evidence that the shallow system may extend up to <3.5 km (Fedele et al., 2021). However, we do acknowledge that more data is required in order to conclusively observe this trend.

The upper crust system (<10 km) presented here fits into the layer 2 (6 - 15 km) proposed by Melekhova et al. (2019). This is particularly well defined in Guadeloupe, Martinique and St Vincent (Fig 2). Layer 3 (12 - 32 km) proposed by Melekhova et al. (2019) spans a wide range of depths and encompasses both the mid-crust (10 - 18 km) and lower crust (>18 km) systems presented here. This means, for example, in Guadeloupe the lower crust system fits into the Melekhova et al. (2019) layer

Formatted: Font: +Body (Calibri), 11 pt

Formatted: Normal, Space Before: 6 pt, After: 6 pt

3 (fig 2). This highlights that the magma storage structure which is defined by magma chemistry and petrology provides a snapshot of the crustal structure along the arc.

5.32.3 Processes Occurring in the Storage Zone

The shallow systems are hypothesised to contain an 'active region' with eruptible magma which supplies recent eruptions (e.g., Montserrat; Christopher et al., 2015; Edmonds et al., 2016). The active region of mush within the shallow system is generally hypothesised to be remobilised by recharge from the middle basalt to basaltic andesite region (12 - 18 km). Evidence for this is observed in the textures exhibited in lavas and pumices (e.g., banded pumices from Guadeloupe and enclaves from Montserrat; e.g., Boudon et al., 2008; Wadge et al., 2014), which are present in recent eruption products showing this is an active process in triggering eruptions. However, it is important to note mixing textures are generally not consistent through a system's eruptive history (e.g., Guadeloupe; Metcalfe et al., 2022). This suggests that though recharge by the parental magma from the middle region may occur it does not always result in the eruption of mixed magma compositions. Instead, this may result in the remobilisation of the shallow system and eruption of homogenous magmas and dominantly more evolved liquids in the form of melt inclusions. Also suggested as a hypothesis for remobilisation of the shallow system, is mixing of magmas with a similar composition (Solaro et al., 2019). Or alternatively, through volatiles and heat released from the parental magma migrating up through the system and resulting in remobilisation in the shallower system, with no need for direct mixing (Christopher et al., 2010; Metcalfe et al., 2022).

However, we cannot discount the effect of the well-developed hydrothermal systems present. The hydrothermal systems present at the active volcanoes, including Montserrat, Guadeloupe, Dominica, Martinique and St Vincent. This often complicates the interpretation of monitoring signals due to the scrubbing of magmatic gases, in particular SO_2 , which often buffers and suppresses the magmatic signal (Moune et al., 2022). Recent research highlights the potential importance of the hydrothermal systems in generating eruptions (Zlotnicki et al., 1992; Mayer et al., 2017; Moune et al., 2022).

Phreatic eruptions in particular, which can be generated without any change in the magma recharge zone at depth, can be generated due to the sealing of fractures in the hydrothermal system which increases the pressure in deep aquifers to potentially generate an eruption (e.g., Moune et al., 2022). This has been discussed as a potential cause of the 1976-77 La Soufrière phreatic eruption (Zlotnicki et al., 1992) and given the build-up of hydrothermal pressure observed in 2018, it may have led to a phreatic eruption if the fractured state, hence the high permeability of the dome had not allowed for release of the pressure (Moretti et al., 2020a; Moune et al., 2022).

The effect of the upper system has also been discussed in the context of magmatic eruptions from La-Soufriere Guadeloupe, where the eruption style of magma ascending from the active region of the storage zone is affected by the state of the upper system. Though ultimately the main driver of an explosive eruption is the supersaturation of volatiles in the magma and brittle failure of a magma. Metcalfe et al. (2022) hypothesise that eruption style at La Soufriere de Guadeloupe is controlled by magma ascent rate, with faster magma ascents resulting in larger, more explosive eruptions. Along with magma composition and ascent rate, the state of the hydrothermal system can also influence eruption style and could be responsible for the range of eruption styles produced by each individual system. A slow ascending magma experiencing feedbacks between degassing and crystallization will be expected to erupt with low explosivity or effusively, however, sealing of the hydrothermal system and a reduction in permeability may favour the accumulation of gas, leading to over pressurisation and an explosive eruption (e.g., Cassidy et al., 2018; Metcalfe et al., 2022).

In order to provide an appraisal of the prevalent degassing process (decompression degassing vs CO₂-infiltration), integrated into a fast and comprehensive visualization of the volcano plumbing systems from their source to the surface, we provide pressure vs CO₂ (gas) diagrams (Fig 7). This has been used in literature to: [1] identify degassing processes such as decompression degassing and CO₂-fluxing (Mangiacapra et al., 2008; Barsanti et al., 2009; Arienzo et al., 2010; Moretti et al., 2013, 2019; Caricchi et al., 2018; Papale et al., 2022), and [2] provide a straightforward petrologic/geochemical image of volcano plumbing systems which integrates geophysical information and highlights depth intervals of magma storage...

The accuracy of this representation is highly dependent on the performance of the adopted model for volatile melt-saturation, in particular, the model's sensitivity to compositional variations from deep to shallow regions (Barsanti et al., 2009; Papale et al., 2022). Among compositional variations, the redox-induced partitioning of iron between FeO and Fe_2O_3 plays a major role in shifting the equilibrium pressure of H_2O-CO_2 saturation by a factor comparable, or even superior to, that of analytical errors on dissolved H_2O and especially CO_2 contents measured in melt inclusions (Moretti, 2022).

For given fO_2 values we calculated the iron oxidation state of each MI by means of the Ottonello et al. (2001) model extended to P> 1 bar and hydrous conditions, as in Moretti (2005). We first computed $Fe^{3+}/Fe_{(tot)}$ of MIs, and therefore FeO and Fe_2O_3 contents, by using guess pressure values. Saturation pressures ($P_{(fluid)}$) from the Papale et al. (2006) model were then used to update $Fe^{3+}/Fe_{(tot)}$ values via the redox model of Moretti (2005) and the new FeO and Fe_2O_3 values were entered into the Papale et al. (2006) computation for pressure. Two to three iterations were sufficient to obtain consistent sets of $fO_2-Fe^{3+}/Fe_{(tot)}-P_{(fluid)}$ values for the two models combined and solve the mutual effects played by FeO_3 partitioning on equilibrium fluid pressures at $H_2O_3-CO_2$ saturation and the role of dissolved

Formatted: Normal, Tab stops: 2.01", Left

Formatted: Font: +Body (Calibri), 11 pt, Not Highlight

water on iron oxidation state (Moretti and Papale, 2004; Papale et al., 2006; Moretti, 2022, Moretti and Ottonello, 2022; Papale et al., 2022 for detailed discussions and examples on different melt compositions including basalt and andesite.

When we begin to consider data from across the arc, the P vs CO₂ data (Fig 7) shows the processes of decompression and fluxing are occuring above the Moho, and between ca. 200 and 100 MPa (ca. 4 - 8 km). The data is spread over the whole H₂O-CO₂ range, giving us an estimate of the main levels of emplacement in the crust. Further spread in the gas composition may occur at this crustal level (ca. 200 -100 MPa, ca. 4 - 8 km) due to magma differentiation and magma mixing. There are two main scenarios: (1) the first scenario is a 'static' scenario, wherethe data is spread over a large XCO₂(gas) domain for a pressure interval. This is indicative of magma ponding at a given depth interval where H₂O and CO₂ fractionate due to fractional crystallization or CO₂-driven dehydration processes. (2) the second scenario is a 'dynamic' scenario where we identify paths of magma ascent with either XCO₂ increase (CO₂-fluxing) or XCO₂ decrease (decompression degassing).

The P vs CO_2 data indicates in the Northern Arc, St Kitts and Montserrat MI CO_2 decreases with decompression of the magma across pressures of ca. 240 – 100 MPa (Fig 7A). However, MIs from Statia are experiencing CO_2 fluxing, shown by the CO_2 increasing with decompression across the same pressure range of ca. 240 – 100 MPa (Fig 7A). There are also a small cluster of St Kitts MIs at a higher pressure (>300 MPa) which are affected by CO_2 fluxing (Fig 7A).

In the Central arc decreasing with decompression is affecting the CO₂ content in the majority of the MIs, this generally occurs across pressures of ca. <200 MPa (Fig 7B). Martinique and St Lucia MIs experience decompression over a narrower range (ca. <130 MPa) (Fig 7B). The Dominica MIs form a bimodal distribution, the data from Balcone-Boissard et al. (2018) (Fig 7B, highlighted by the red circle), has a very hydrous source and experiences CO₂ fluxing over pressures from 375 – 150 MPa. In comparison, the data from d'Augustin et al. (2020) is comparatively CO₂-rich, with CO₂ decreasing with decompression. The majority of these MIs from d'Augustin et al. (2020) experience decompression at <200 MPa, however, there are some MIs which are deeper at >500 MPa.

In the Southern Arc, decompression and CO_2 fluxing are affecting MIs, generally these processes occur at < 200 MPa, however, Grenada has a deeper source down to ca. 400 MPa (Fig 7C). Though there are only a few MIs data points for St Vincent, MI CO_2 is decreasing with decompression across a narrow pressure range (150 – 180 MPa; Fig 7C), however, with more data this range may be extended. The Kick 'em Jenny MIs show a wide spread of data, which also shows CO_2 decreasing with decompression. There are also two high pressure (ca.600 MPa), CO_2 -rich data points which are outliers from the

Formatted: Font: +Body (Calibri), Not Bold

Formatted: Font: +Body (Calibri)

Formatted: Font: +Body (Calibri), Not Bold

Formatted: Font: +Body (Calibri), Not Bold

Formatted: Font: +Body (Calibri), Not Bold

Formatted: Font: +Body (Calibri), Not Bold, Font color: Auto, English (United States), Pattern: Clear

Formatted: Normal, Space Before: 6 pt. After: 6 pt. Tab

stops: 2.01", Left

Formatted: Font: (Default) +Body (Calibri), 11 pt

Formatted: Normal (Web), Tab stops: Not at 2.01"

distribution (Fig 7C). Grenada has a very hydrous source and experiences CO_2 fluxing over a wide range of pressures (60 – 400 MPa; Fig 7C).

5.43 Perspectives and Limitations

Despite the wealth of knowledge and understanding of the LAA there is still much to be learned about each magmatic system and about the LAA as a whole. In particular, we need to improve our understanding of the geometry of the deeper parts of the LAA magma storage systems to provide a more complete picture of this system. Understanding the variations in pressure, temperature and depth of the deep magma storage system may help provide links with the variations in mineralogy and chemical composition observed through the system. This could be done, for example, through seismic imaging across larger areas and and over longer seismic lines which would extend the data collected by the VOILA project (refs). In addition, deep penetration multichannel seismic (e.g., Laigle et al., 2013), gravity surveys and magnetotellurics imaging at sea using ocean bottom stations (e.g., Darnet et al., 2020) may help to resolve and provide additional information on the structure of the magmatic reservoir. This should include understanding the lateral extent of the storage systems and 'active regions' of mush, with particular focus on Dominica which appears to have a much more laterally extensive system in comparison to the other islands (Balcone-Boissard et al., 2018; d'Augustin et al., 2020).

To understand the role of the parental magmas in the different systems and how this varies along the arc could include refining our understanding of how the parental magma remobilises the shallow system. Though remobilisation by a parental magma has been proven in many cases, there are many eruption products, which show no evidence for mixing a less evolved magma demonstrating the parental magma is not always erupted. This creates a bias in the geochemistry dataset as the evolved magmas from the shallow system are more often erupted, with fewer examples of the parental and primitive magmas. This along with the homogenous compositions observed in magmas erupted from the shallow system requires detailed investigation of eruption deposits to better understand if fine-scale mixing textures are present. This will allow us to better understand how the parental magma interacts with the shallow system and why it is not consistently erupted.

Understanding the volatile processes occurring, and in particular how degassing from various depths across the vertically extended magma system contributes to the gas ratios measured at the surface (e.g., Metcalfe et al., submitted2023, Frontiers in Earth Science; Moretti et al., submitted, EGU-2023). This requires an integration of melt inclusion volatile data and gas monitoring data which is available for many systems which have long-term monitoring. In addition, understanding the presence and accumulation of exsolved fluids in the system as the abundance of exsolved volatiles can affect the

evolution and growth of the magma reservoir (e.g., Degruyter et al., 2017; Rasmussen et al., 2022). Understanding the relationship between the presence of exsolved volatiles to the depth and growth of the magmatic systems in the LAA, may be key to understanding along arc variations in the magmatic systems.

The majority of eruptive activity in the 20th century has occurred in the Central and Southern arcs, with the only eruption in the northern arc being in Montserrat. The majority of eruptions in this period have been vulcanian eruptions, dome eruptions and phreatic eruptions (Fig 5) and it would be reasonable to assume any future activity will also take this form, with less frequent sub-Plinian to Plinian size eruptions interspersed. However, it is also important to consider the large pumiceous pyroclastic flow deposits of Guadeloupe, Dominica and St Lucia. The Roseau and Layou tuffs in Dominica (Howe et al., 2014), the Belfond Unit on St Lucia (Lindsay et al., 2013) and large Plinian eruptions from Grande-Découverte and Carmichaël volcanoes on Guadeloupe (Komorowski et al., 2005; Legendre, 2012) and though much less frequent in the eruptive record, these large Plinian eruptions are important to consider, as such eruptions would impact the entire region (Lindsay and Robertson, 2018)

Volcano monitoring has shown major advancements over the last fifty years, however, the period of monitorable unrest can vary greatly even within the same system. In the case of St Vincent, the two most recent explosive eruptions have had very short periods of monitorable unrest (on the order of days for the 1979 eruption and 2 months for the 2020 eruption (onset in November 2020; Joseph et al., 2022; UWI SRC scientific updates 2020-21). In the case of the St Vincent 2020 eruption, the 2 months of unrest was followed by an effusive phase of eruption with evacuation not taking place until the explosive phase of eruption had begun (Joseph et al., 2022). Other systems such as La Soufrière de Guadeloupe could also potentially have short periods of monitorable unrest prior to eruption, as shown by diffusion timescales (e.g., Metcalfe et al., 2021 a,b). Diffusion timescales allow the calculation of the time between the last magmatic process that destabilizes the magma in the storage zone and eruption, for La Soufrière de Guadeloupe, this is calculated to be on the order of weeks for even large explosive eruptions at this system (Metcalfe et al., 2021a,b). The short time frames of escalation from monitorable unrest to eruption and then an explosive phase requires efficient and effective monitoring plans, to allow for timely and successful crisis management and evacuation, as was demonstrated by the remarkable crisis response to the Soufrière of St Vincent eruption in 2020 (Joseph et al., 2022).

Much can be learnt from the handling of the 2020 Soufrière St Vincent eruption and the support that has been provided for the evacuated people. However, though people begun to return to their homes a few months after the eruption, some people remain displaced and support had to be continued over

years after the eruption in order to facilitate social and economic recovery (Joseph et al., 2022). This is highlighted by the 1995 Soufrière Hills eruption on Montserrat, where following the evacuation of >6,000 people and a population reduction from ca. 11,000 pre-eruption to ca. 4,000 post-eruption, only 1000 people have returned (Kokelaar, 2002; Aspinall et al., 2009; Barclay et al., 2019).

As previously discussed, a wide variation in eruption styles is observed across the arc as exemplified by the eruptions in the 20th century (Fig 5). The hazards posed by eruptions need to be clearly conveyed to the populations with volcanoes in a state of unrest, particularly on islands where volcanic risk is not necessarily considered high by the population (e.g., Guadeloupe; Chenet et al., 2014). Though the eruptions occurring in the early 20th century (e.g., Montagne Pelée 1902 and Soufrière St Vincent 1902) resulted in a large number of casualties (>30,000 deaths), advancements in science and technology have allowed a better understanding and monitoring of the volcanoes of the LAA. This has undoubtedly prevented large numbers of casualties in eruptions in the later 20th century, however, in most cases, evacuations of people remain unavoidable (Table 1). In some cases, evacuation becomes long term displacement and results in major socio-economic impacts and in the case of the La Soufrière de Guadeloupe 1976 eruption, a loss of trust in scientists and authorities (Hincks et al., 2014; Chenet et al., 2014; Komorowski et al., 2018). This highlights the need for future crises to be managed with care and transparency to limit the socio-economic impacts and maintain the relationship between scientists, authorities and the population.

6 Conclusions

In this review of the LAA we have focused on the magma storage system, geochemistry and recent eruptive history. We have highlighted investigating trends across the arc can be useful to provide more context for each system.

The distribution of subducted serpentine has a first order control on magmatic productivity (Fig 6), compositional variation and variation in magma storage depth as serpentine can supply substantial volumes of fluid to the arc (Cooper et al., 2020). This is particularly important to consider in the Central Arc where evolved magmas are stored at shallow depths and are likely to erupt explosively in the near future, given the unrest observed at many systems in LAA.

Through this review we show that there appears to be three different levels of magma storage within a vertical and laterally extensive, transcrustal magma mush. The deepest storage area is the least well defined but is most likely at >18 km depth. Above this, at ca. 10-18 km are the parental magmas which undergo fractional crystallization to produce more evolved magmas which are stored in the shallow system at ca. <10 km. Within the shallow mush system there is an 'active region' which has supplied the most recent eruptions, and is most likely remobilised by magma, heat and volatiles from

the parental magmas at 10 - 18 km. Eruption products from recent eruptions are often described as having restricted bulk compositions with few systematic compositional changes. This indicates the 'active region' of the magma systems supplying eruptions can remain homogenous in composition and also stable over long periods of time, perhaps by buffering recharge from depth.

Relating the sub-surface processes occurring leading up to an eruption, and the monitorable surface observables remains a challenge. Adapting current monitoring strategies to detect, in a timely manner, the entire eruption timeline from the point at which sub-surface processes effectively generate recordable signals on the surface would greatly enhance monitoring and crisis management strategies. However, many uncertainties must be addressed within this including understanding the surface observables in terms of the sub-surface processes, timescales, and dynamics. In addition, understanding the modulation, abortion and escalation of sub-surface processes and the probability it can lead to an eruption are also important and complicated factors to consider for unrest thresholds, alert levels and early-warning systems.

Each island in the LAA has an active volcano with eruptions occurring in the Holocene, and 24 eruptions since 1900. Recent eruptions demonstrate the volcanoes of the LAA can result in thousands of deaths, large scale and long-term displacements and severe economic impacts. Though advancements in science, technology and our understanding of LAA volcanoes has undoubtedly prevented large numbers of casualties in the late 20th and 21st centuries, large evacuations of people remain unavoidable. Long term displacements of people require continued support to facilitate social and economic recovery.

The majority of recent eruptive activity has occurred in the Central and Southern arcs, and though the northern arc should not be neglected, research focus should be based on where the next eruption is most likely to occur. This should include understanding the lateral extent of the storage systems and 'active regions' of mush, and as mentioned previously, with particular focus on Dominica which appears to have a much more laterally extensive system in comparison to the other islands. This also provides an area where monitoring efforts should be concentrated, in particular renewed unrest in Martinique and ongoing unrest in Guadeloupe should continue to be monitored carefully. This should include further studies of past eruptions to provide further constraints on the magma storage and behaviour and also careful monitoring of the hydrothermal systems.

Overall, further research on the LAA must continue to be underpinned by the hazardous nature of the system and the tens of thousands of people that can be affected by even a small eruption. Continuing our advancement in understanding of the LAA is essential to continue to improve monitoring techniques, reduce the impact of eruption and provide clear crisis management.

Formatted: Font: (Default) +Body (Calibri), 11 pt

Formatted: Default

Data Availability

1 2 3

Our compiled whole rock and melt inclusion data set are available (supplementary material dataset 1), along with the MELTS models (supplementary dataset 32).

Author Contribution Statement

AM collated the data and drafted the manuscript and figures. J-CK and SM supervised AM during the PhD project and fieldwork this paper stemmed from. RM conceptualized the Pressure-CO₂,gas diagram, performed calculations and with AM discussed and interpreted the results. All authors discussed the data, wrote and revised the manuscript and the figures.

Acknowledgements

The PhD scholarship of AM was co-funded by the "Make our Planet Great Again" initiative (Campus France) and the IPGP Ecole Doctorale. We thank IPGP for general funding to the Observatoires Volcanologiques et Sismologiques (OVS), the INSU-CNRS for funding provided by Service National d'Observation en Volcanologie (SNOV), a Tellus-Aleas project to SM (2020), Insights into the dynamics of the active hydrothermal system of La Soufrière de Guadeloupe from past eruptions), and the French Ministère pour la Transition Ecologique et Solidaire (MTES) for financial support. This work has been supported by the Clervolc (UCA-LMV), the AO-IPGP 2018 project "Depth to surface propagation of fluid-related anomalies at La Soufrière de Guadeloupe volcano (FWI): timing and implications for volcanic unrest" (coord.: R. Moretti), the project "Vers la Plateforme Régionale de Surveillance Tellurique du 50 uture" _(PREST) co-funded by INTERREG Caraïbes V for the European Regional Development Fund, and the European Union's Horizon 2020 research and innovation programme, under grant agreement No 731070 (EUROVOLC project). This work was supported by the Institut National des Sciences de l'Univers (INSU-CNRS) and the CASAVA Project funded by the French Agence Nationale de la Recherche, 2009-2015 (ANR-09-RISK-02). The authors thank the OVSG-IPGP team for logistical support and help with data collection. We are grateful for help and information from Laurence and E. Barret (Vert Intense, Guadeloupe), we are grateful to P. Cole for providing St Vincent whole rock data and to T. Druitt for encouraging this review. We thank O. Higgins and two other anonymous reviewers for their constructive reviews which helped improved the manuscript. This study contributes to the IdEx Université -Paris Cité ANR-18-IDEX-0001 and is Laboratory of excellence ClerVolc contribution number XX.

Figure Captions

Figure 1 Schematic map of the Lesser Antilles (adapted from Wadge 1986 and Leone et al., 2019). The Lesser Antilles are bifurcates at Martinique with the outer Eo-Oligocene are making up the Limestone

Formatted: Font: +Body (Calibri), 11 pt
Formatted: Font: +Body (Calibri), 11 pt

Caraïbes and the inner Pliocene and Pleistocene making up the current active arc. The major volcanic centres which are <2 Ma, are split into three areas of the arc: Northern, Central and Southern (Wadge and Shepherd, 1984) including the submarine volcano Kick 'em Jenny. Also shown are the active volcanoes which have had eruptions since 1270 CE (red triangles) and eruptions in the Holocene (orange triangles). These twenty-one Holocene active volcanoes have the potential to impact tens of thousands of people living in the Lesser Antilles. The photographs show the variation in morphology: St Kitts – the northern flank of Mt Lliamuiga; Montserrat – Soufriere Hills Volcano morphology following eruption, with collapse features and lahar deposits; Guadeloupe – the La Soufriere de Guadeloupe lava dome emplaced in 1530 CE (Boudon et al., 2008) and surrounding scoria cones (right of the image); Dominica – view of the lava domes within the Plat Plays Complex; Martinique – the edifice of Mont Pelee; St Lucia – the Pitons which make up the Soufriere Volcanic Centre; St Vincent Soufriere St Vincent prior to the recent eruption, visible is the crater structure in which the 2020 dome grew. Images from: Guadeloupe and Dominica (Metcalfe, 2020); St Kitts, St Lucia and St Vincent (UWI-SRC, 2015 – 2022); Martinique (Michaud-Dubuy, 2017), Montserrat (Fournier, 2005; Hickson et al. 2013).

Figure 2 Schematic summary diagram of magma storage across the arc adapted from Melekohva et al. (2019). Storage models from along the arc are superimposed over the crustal structure (see key). Laterally and vertically extensive mush systems are now proposed for many systems across the arc, which can be divided broadly into three levels: (1) >18 km; (2) 10 – 18 km; (3) <10 km. The location of the mush systems, generally fit with the location of crustal layers (e.g., Guadeloupe, Martinique, St Vincent). The majority of research has focused on the shallow and middle systems. Many systems are hypothesised to have an active region of mush which has supplied recent eruptions in the shallow area of the system (<10 km). The shallow system is remobilised by less evolved magmas from >10 km. This highlights the need to refine storage models, particularly at depths greater than 10 km. Magmas may be produced from parental magmas fractionating at >18 km, as hypothesised for St Kitts, Guadeloupe and St Lucia. (Bissante, 1999; Melekhova et al., 2015; Melekovha et al., 2017; Paulatto et al., 2012; Christopher et al., 2015; Edmonds et al., 2016; Pichavant et al., 2018; Metcalfe et al., 2022; Balcone-Boissard et al., 2018; d'Augustin et al., 2020; Martel et al., 1998; Fedele et al., 2021; Camejo-Harry et al., 2019; Boudon and. Balcone-Boissard, 2021).

Figure 3 Plot of CaO/Al_2O_3 vs $FeO_{(total)}/MgO$ using whole rock data compilation from across the arc. As well as data from the northern (circle symbols), central (square symbols) and southern (diamond symbol) arcs, we present two MELTS models of fractional crystallisation (see discussion). This shows that the whole rock data is related through factional crystallisation, with the variability observed related to mixing. (Saba (Defant et al., 2001; Roobol and Smith, 2004); Statia (Roobol and Smith, 2004);

St Kitts (Baker, 1968, 1980, 1984; Toothill et al., 2007; Higgins et al., 2021); Montserrat (Murphy et al., 2000; Zellmer et al., 2003; Christopher et al., 2015; Plail et al., 2018); Guadeloupe (including La Soufrière and Mont Caraïbes, Toubol et al., 2007; Boudon et al., 2008; Samper et al., 2009; Ricci et al., 2017; Pichavant et al., 2018; Metcalfe et al., 2021, 2022); Dominica (Lindsay et al., 2005; Howe et al., 2015; Boudon et al., 2017; Balcone-Boissard et al., 2018; d'Augustin et al., 2020); Martinique (Gourgand et al., 1989; Pichavant et al., 2002); St Lucia (Wright et al., 1984; Vidal et al., 1991; Lindsay et al., 2013; Bezard et al., 2015); St Vincent (Graham and Thirwall, 1981; Heath et al., 1988; Fedele et al., 2021; Cole et al., 2019; Joseph et al., 2022); Kick 'em Jenny (Devine and Sigurdsson, 1996; Camejo-Harry et al., 2019); Grenada (Arculus et al., 1976; Arculus, 1978; Cawthorn et al., 1973; Thirwall and Grahm, 1984; Thirwall et al., 1994, 1996; Woodland et al., 2002; Rojas-Agramonte et al., 2017).

Figure 4 Melt inclusion data from across the Lesser Antilles (A) SiO₂; (B) Na₂O + K₂O; (C) Cl; (D) H₂O; € CO₂ vs volcano latitude. The most SiO₂ rich magmas are observed in the Central Arc, while the least evolved magmas are found in the Southern Arc. Though the most evolved magmas are in the Central Arc, the most alkali rich magmas are found on Montserrat in the Northern Arc. Volatile content varies greatly across the arc, particularly H₂O, however, magmas from the Central Arc notably more CO₂ rich than the Northern and Southern Arcs. For full melt inclusion dataset see supplementary dataset 1. (Saba (Roobol and Smith, 2004); Statia (Cooper et al., 2020); St Kitts (Toothill et al., 2007; Melekhova et al., 2017; Cooper et al., 2020); Redonda (Cooper et al., 2020); Montserrat (Devine et al., 1998; Humphreys et al., 2010; Mann et aal., 2013; Cooper et al., 2020); Guadeloupe (Poussineau,2005; Boudon et al., 2008; Pichavant et al., 2018; Cooper et al., 2020; Metcalfe et al., 2022; Metcalfe, 2022); Dominica (Baalcone-Boissard et al., 2018; Cooper et al., 2020; d'Augustin et al., 2020; St Vincent (Devine and Sigurdsson, 1983; Heath et al., 1998; Bouvier et al., 2010b; Cooper et al., 2020); Petite Mustique (Cooper et al., 2020); Kick 'em Jenny (Camejo-Harry et al., 2019); Grenada (Bouvier et al., 2010a; Cooper et al., 2020).

Figure 5 Timeline showing the distribution of LAA 20th and 21st Century eruption styles. Grey bars indicate years an eruption was occurring in the Lesser Antilles. For each eruption we show the main eruptive styles which occurred and indicate the maximum VEI. Where the data is available, we show the average bulk rock SiO₂. Smaller and less explosive eruptions are more common (e.g., phreatic, vulcanian and dome) than larger explosive eruptions. Submarine eruptions are also common due to the high level of activity observed at Kick 'em Jenny.

Figure 6 Panels showing: The Lesser Antilles and the location of the Marathon and Mercurius fault zones, 20^{th} century eruptions, crustal thickness, magma storage depth, magma temperature, MI SiO₂ content, MI H₂O content and MI δ^{11} B content variation. Crustal thickness is highest in the central arc,

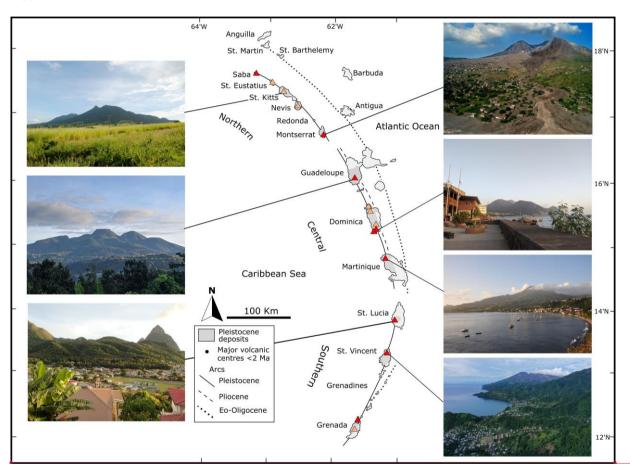
which coincides with the shallow storage magma zones, the most evolved magma compositions, the highest MI δ^{11} B content and the location of the Marathon and Mercurius fault zones.

Figure 7 XCO₂ in the gas phase v pressure for (A) The Northern Arc; (B) The Central Arc; (C) The Southern Arc. From this we can see the process of decompression and CO₂ fluxing occurring across the arc, the direction of these processes are shown by the arrows. We highlight that in Dominica we see both process of CO₂ fluxing (increasing CO₂ with decreasing pressure) and decompression (decreasing CO₂ with decreasing CO₂ with decreasing pressure) and decompression (decreasing CO₂ with decreasing CO₂ with decreasing CO₂ with decreasing CO₂ with decreasing CO₂. For full melt inclusion dataset see supplementary dataset 1. (Saba (Roobol and Smith, 2004); Statia (Cooper et al., 2020); St Kitts (Toothill et al., 2007; Melekhova et al., 2017; Cooper et al., 2020); Redonda (Cooper et al., 2020); Montserrat (Devine et al., 1998; Humphreys et al., 2010; Mann et aal., 2013; Cooper et al., 2020); Guadeloupe (Poussineau, 2005; Boudon et al., 2008; Pichavant et al., 2018; Cooper et al., 2020; Metcalfe et al., 2022; Metcalfe, 2022); Dominica (Baalcone-Boissard et al., 2018; Cooper et al., 2020; d'Augustin et al., 2020; Ostorero et al., 2021); Martinique (Martel et al., 1998; Cooper et al., 2020); St Lucia (Cooper et al., 2020); Petite Mustique (Cooper et al., 2020); Kick 'em Jenny (Camejo-Harry et al., 2019); Grenada (Bouvier et al., 2010a; Cooper et al., 2020).

Table 1 Sub-aerial eruptions in the LAA occurring in the 20th and 21st centuries (Lacroix, 1904; Jolivet, 1958; Aspinall et al., 1973; Shepard et al., 1979; Feuillard et al., 1983; Fournier et al., 2009; Wadge et al., 2014; Komorowski et al., 2005, 2015, 2022; Pyle et al., 2018; Barclay et al., 2019; Joseph et al., 2022; Global Volcanism Program, 2023). 14 submarine eruptions have also occurred from Kick 'em Jenny (Lindsay et al., 2005a). *Current day summit temperatures Lindsay et al., 2005; Moretti et al., 2020a,b; Basan et al., 2022). **UWI-SRC 2020-22; Global Volcanism Program, 2020. ***some 'self-evacuation' occurred but no numbers are available (Pyle et al., 2018).

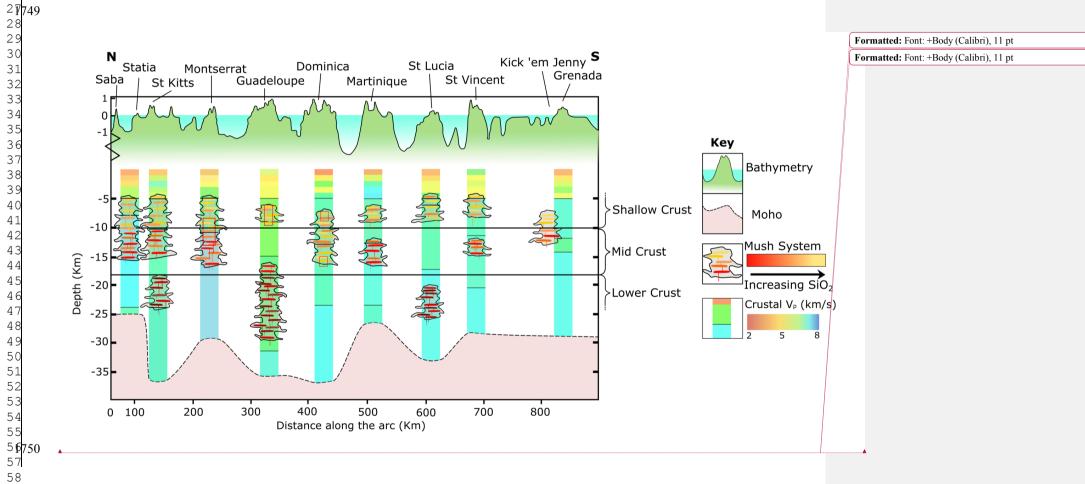
Figures and Tables

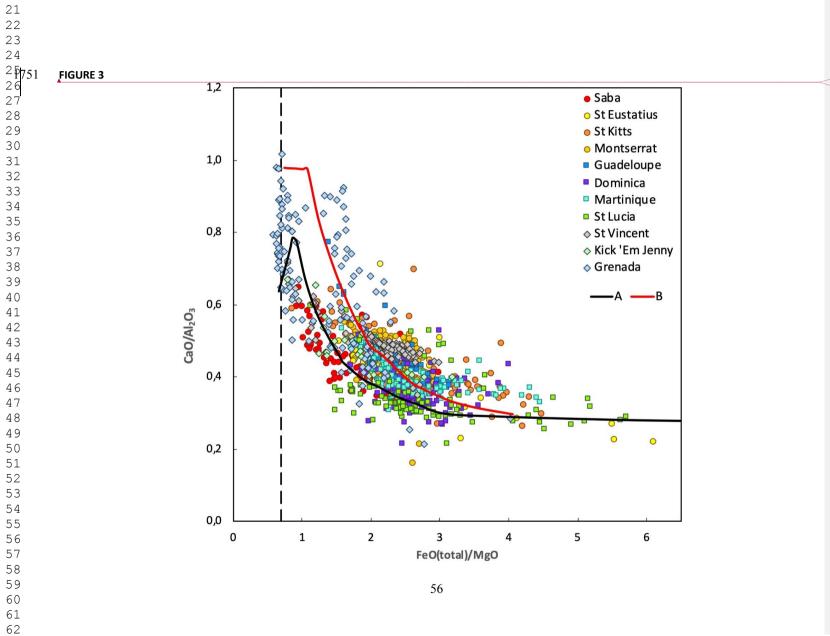
FIGURE 1



Formatted: Font: +Body (Calibri), 11 pt







 Formatted: Font: +Body (Calibri), 11 pt

FIGURE 4

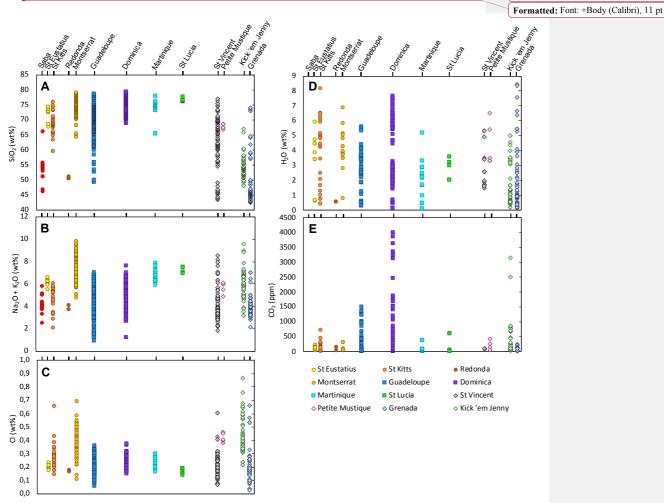


FIGURE 5

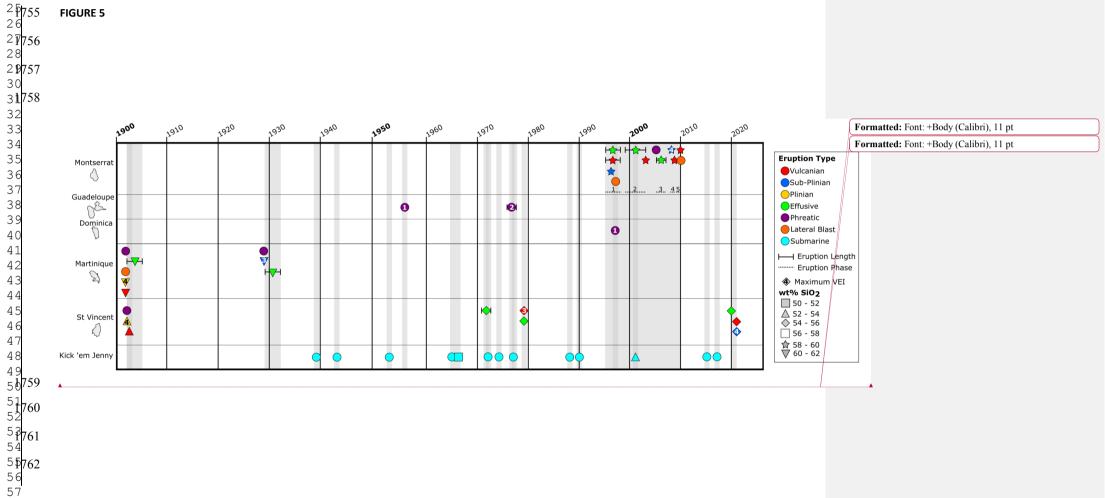
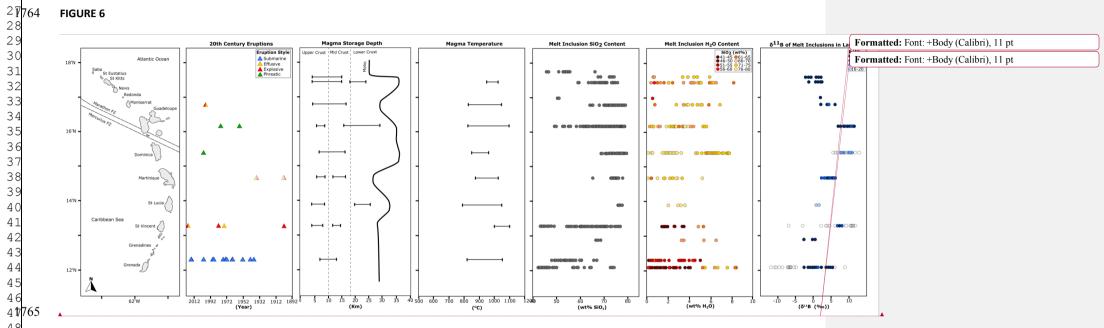


FIGURE 6

4769



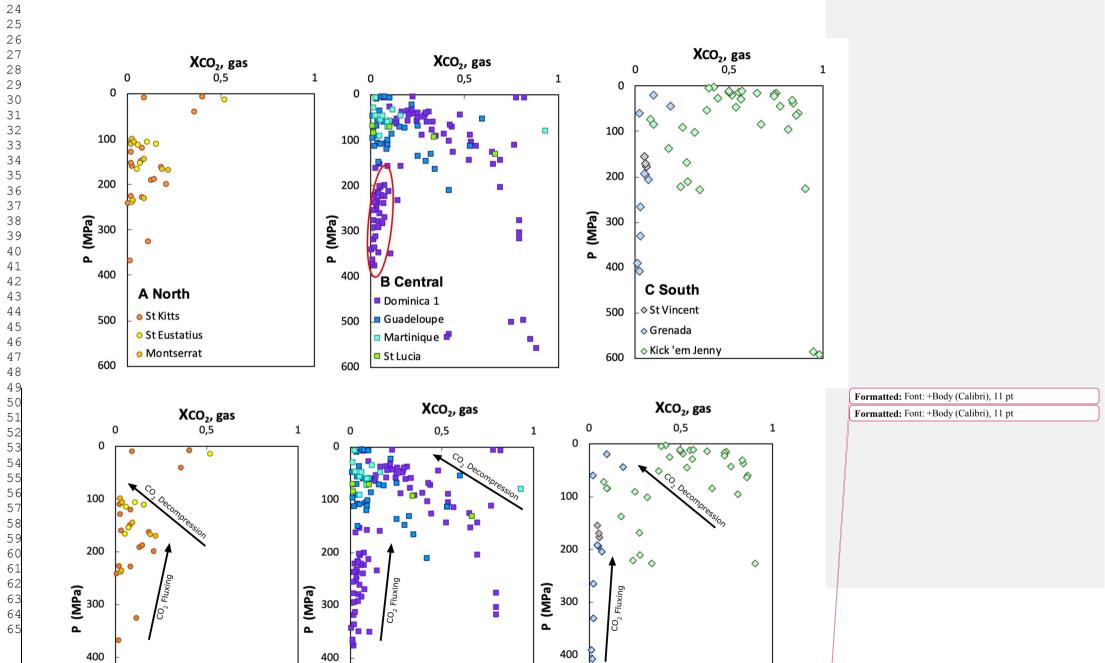


Table 1										
Island	Volcano	Summit Temperature (°C) *	Eruption start	Eruption end	Main Eruptive Style	Maximum VEI	Eruptive Phases	Unrest Period Reported Prior to Eruption	Number of Deaths	People Evacuated
St Vincent	Soufrière St Vincent	>95	2020	2021	Explosive	4	- Dome growth - Cyclic vulcanian explosions - Sub-Plinian activity	~2 months**	0	>16,000
Dominica	Morne Watt	91 - 99	1997	1997	Phreatic	1	- Unobserved phreatic explosion	N/A	0	0
Montserrat	Soufrière Hills	98 - 99	1995	Ongoing	Explosive	3 - 4	- Cyclic dome growth and collapse, - Cyclic vulcanian explosions - Sub-Plinian activity - Lateral blasts	3 years	19	>6,000
St Vincent	Soufrière St Vincent	-	1979	1979	Explosive	3	- Vulcanian explosions - Dome growth	~days	2	20,000
Guadeloupe	La Soufrière de Guadeloupe	~100	1976	1977	Phreatic	2	- 26 phreatic explosions	13 months	0	70,000

(Formatted: Font: +Body (Calibri), 11 pt
_	Formatted: Font: +Body (Calibri), 11 pt
	Formatted: Font: +Body (Calibri), 11 pt
	Formatted: Font: +Body (Calibri), 11 pt
_	
	Formatted: Font: +Body (Calibri), 11 pt
	Formatted: Font: +Body (Calibri), 11 pt
	rormaticu. Font. (Canon), 11 pt

St Vincent	Soufrière St Vincent	80-100	1971	1972	Effusive	0	- Aseismic dome growth	N/A	0	0
Guadeloupe	La Soufrière de Guadeloupe	~100	1956	1956	Phreatic	1	- Phreatic explosion	~months	0	0
Martinique	Montagne Pelée	-	1929	1932	Explosive	3	-Phreatic eruptions - Pelean activity - Dome growth	~months	N/A	N/A
Martinique	Montagne Pelée	-	1902	1907	Explosive	4	- Vulcanian explosions - Sub-Plinian and Pelean activity - Dome growth and collapse	~13 years	~30,000	N/A
St Vincent	Soufrière St Vincent	-	1902	1903	Explosive	4	- Vulcanian explosions - Sub-Plinian activity	1 year	~1500	N/A***

-{	Formatted: Font: +Body (Calibri), 11 pt
_(English J. English Pada (Calibri) 11 m
-(Formatted: Font: +Body (Calibri), 11 pt
_{	Formatted: Font: +Body (Calibri), 11 pt
(Formatted: Font. +Body (Canon), 11 pt
-	Formatted: Font: +Body (Calibri), 11 pt
	• • • • • • •

Formatted: Font: +Body (Calibri), 11 pt

References

- Allard, P., Aiuppa, A., Beauducel, F., Gaudin, D., Di Napoli, R., Calabrese, S., Parello, F., Crispi, O., Hamouya, G. & Tamburello, G. (2014). Steam and gas emission rate from La Soufriere volcano, Guadeloupe (Lesser Antilles): implications for the magmatic supply during degassing unrest. *Chemical Geology*, 384, 76-93.
- Allen, R.W., Berry, C., Henstock, T.J., Collier, J.S., Dondin, F.J.Y., Rietbrock, A., Latchman, J.L. and Robertson, R.E.A., 2018. 30 Years in the Life of an Active Submarine Volcano: A Time-Lapse Bathymetry Study of the Kick-'em-Jenny Volcano, Lesser Antilles. *Geochemistry, Geophysics, Geosystems*, 19(3), pp.715-731.
- Allen, R.W., Collier, J.S., Stewart, A.G., Henstock, T., Goes, S. and Rietbrock, A., 2019. The role of arc migration in the development of the Lesser Antilles: A new tectonic model for the Cenozoic evolution of the eastern Caribbean. *Geology*, 47(9), pp.891-895.
- Alidibirov, M. and Dingwell, D.B., 1996. Magma fragmentation by rapid decompression. *Nature*, *380*(6570), pp.146-148.
- Anderson, T. and Flett, J.S., 1903. IX. Report on the eruptions of the soufrière, St. Vincent, 1902, and on a visit to Montagne Pelèe, in Martinique.-Part I. *Philosophical Transactions of the Royal Society of London. Series A, Containing Papers of a Mathematical or Physical Character*, 200(321-330), pp.353-553.
- Annen, C., Pichavant, M., Bachmann, O. and Burgisser, A., 2008. Conditions for the growth of a long-lived shallow crustal magma chamber below Mount Pelee volcano (Martinique, Lesser Antilles Arc). *Journal of Geophysical Research: Solid Earth*, 113(B7).
- Annen, C., Blundy, J.D., Leuthold, J. and Sparks, R.S.J., 2015. Construction and evolution of igneous bodies: Towards an integrated perspective of crustal magmatism. *Lithos*, *230*, pp.206-221.
- Aquater, 1982. Exploration of St. Lucia's Geothermal Resources, Annex A, Ministry of Finance and Planning.
- Arculus, R.J., 1976. Geology and geochemistry of the alkali basalt—andesite association of Grenada, Lesser Antilles island arc. *Geological Society of America Bulletin*, 87(4), pp.612-624.
- Arculus, R.J., 1978. Mineralogy and petrology of Grenada, Lesser Antilles island arc. Contributions to Mineralogy and Petrology, 65(4), pp.413-42
- Arienzo, I., Moretti, R., Civetta, L., Orsi, G., & Papale, P. (2010). The feeding system of Agnano–Monte Spina eruption (Campi Flegrei, Italy): Dragging the past into present activity and future scenarios. Chemical Geology, 270(1-4), 135-147.
- Arnaiz-Rodríguez, M.S., Schmitz, M., Audemard, F., 2016. La estructura cortical del arco de las Antillas Menores estimada a partir de la técnica de funciones receptoras. Rev. Mex. Cienc. Geol. 33, 286–296.
- Aspinall, W.P., Sparks, R.S.J. and Wadge, G., 2009, April. Risk assessment at the Soufrière Hills volcano, Montserrat. In *EGU General Assembly Conference Abstracts* (p. 8091).
- Aspinall, W.P., Sigurdsson, H. and Shepherd, J.B., 1973. Eruption of Soufrière volcano on St. Vincent island, 1971-1972. *Science*, 181(4095), pp.117-124.
- Audrey Michaud-Dubuy, Guillaume Carazzo (Université de Paris IPGP) euro volc catalogue
- Bachmann, O. and Bergantz, G.W., 2006. Gas percolation in upper-crustal silicic crystal mushes as a mechanism for upward heat advection and rejuvenation of near-solidus magma bodies. *Journal of Volcanology and Geothermal research*, 149(1-2), pp.85-102.

- Baker, P.E., 1984. Geochemical evolution of St Kitts and Montserrat, Lesser Antilles. *Journal of the Geological Society*, 141(3), pp.401-411
- Baker, P.E., 1969. The geological history of Mt Misery Volcano, St Kitts, West Indies. HM Stationery Office.
- Baker, P.E., 1980. Geology and geochemistry of the Mansion pyroclast fall succession, St. Kitts. Bulletin Volcanologique, 43, pp.303-310.
- Balcone-Boissard, H., Boudon, G., Blundy, J.D., Martel, C., Brooker, R.A., Deloule, E., Solaro, C. and Matjuschkin, V., 2018. Deep pre-eruptive storage of silicic magmas feeding Plinian and domeforming eruptions of central and northern Dominica (Lesser Antilles) inferred from volatile contents of melt inclusions. *Contributions to Mineralogy and Petrology*, 173(12), pp.1-24.
- Balmforth, N.J. and Rust, A.C., 2009. Weakly nonlinear viscoplastic convection. *Journal of Non-Newtonian Fluid Mechanics*, 158(1-3), pp.36-45.
- Barclay J, Few R, Armijos MT, Phillips JC, Pyle DM, Hicks A, Brown SK and Robertson REA, 2019. Livelihoods, Wellbeing and the Risk to Life During Volcanic Eruptions.Front. Earth Sci. 7:205.doi: 10.3389/feart.2019.00205
- Barnoud, A., Coutant, O., Bouligand, C., Gunawan, H. and Deroussi, S., 2016. 3-D linear inversion of gravity data: method and application to Basse-Terre volcanic island, Guadeloupe, Lesser Antilles. *Geophysical Supplements to the Monthly Notices of the Royal Astronomical Society*, 205(1), pp.562-574.
- Barsanti, M., Papale, P., Barbato, D., Moretti, R., Boschi, E., Hauri, E., & Longo, A. (2009). Heterogeneous large total CO2 abundance in the shallow magmatic system of Kilauea volcano, Hawaii. Journal of Geophysical Research: Solid Earth, 114(B12).
- Beauducel, F., 2006. Surveillance opérationnelle des volcans français: développements récents à la Guadeloupe. *Géosciences*, (4), pp.64-69.
- Bernard, O. and de Maisonneuve, C.B., 2020. Controls on eruption style at Rabaul, Papua New Guinea—insights from microlites, porosity and permeability measurements. *Journal of Volcanology and Geothermal Research*, 406, p.107068.
- Bergantz, G.W., Schleicher, J.M. and Burgisser, A., 2015. Open-system dynamics and mixing in magma mushes. *Nature Geoscience*, 8(10), pp.793-796.
- Bergantz, G.W., Schleicher, J.M. and Burgisser, A., 2017. On the kinematics and dynamics of crystalrich systems. *Journal of Geophysical Research: Solid Earth*, 122(8), pp.6131-6159.
- Bezard, R., Davidson, J.P., Turner, S., Macpherson, C.G., Lindsay, J.M. and Boyce, A.J., 2014. Assimilation of sediments embedded in the oceanic arc crust: Myth or reality?. *Earth and Planetary Science Letters*, 395, pp.51-60.
- Bezard, R., Turner, S., Davidson, J.P., Macpherson, C.G. and Lindsay, J.M., 2015. Seeing through the effects of crustal assimilation to assess the source composition beneath the southern Lesser Antilles Arc. *Journal of petrology*, 56(4), pp.815-844.
- Bezard, R., Turner, S., Davidson, J., Schmitt, A.K. and Lindsay, J., 2017. Origin and evolution of silicic magmas in oceanic arcs; an in situ study from St Lucia, Lesser Antilles. *Journal of Petrology*, *58*(7), pp.1279-1318.
- Bie, L., Rietbrock, A., Hicks, S., Allen, R., Blundy, J., Clouard, V., Collier, J., Davidson, J., Garth, T., Goes, S. and Harmon, N., 2020. Along-arc heterogeneity in local seismicity across the Lesser Antilles subduction zone from a dense ocean-bottom seismometer network. Seismological Research Letters, 91(1), pp.237-247.

- Bie, L., Hicks, S., Rietbrock, A., Goes, S., Collier, J., Rychert, C., Harmon, N., Maunder, B. and VoiLA Consortium, 2022. Imaging slab-transported fluids and their deep dehydration from seismic velocity tomography in the Lesser Antilles subduction zone. *Earth and Planetary Science Letters*, 586, p.117535.
- Bissainte-Lubino, M, 1995. Le complexe des Monts Caraïbes de Guadeloupe (Arc des Petites Antilles) Etude pétrographique, minéralogique et géochimique. Ph.D. thesis, Paris.
- Blérald, A.P., 1986. *Histoire économique de la Guadeloupe et de la Martinique: du XVIIe siècle à nos jours*. Karthala Éditions.
- Blundy, J.D. and Annen, C.J., 2016. Crustal magmatic systems from the perspective of heat transfer. *Elements*, 12(2), pp.115-120.
- Blundy JD, Cashman KV, Rust AC, Jackson MD. 2019 Formation and dynamics of magma reservoirs. Phil. Trans. R. Soc. A 377: 20180019. http://dx.doi.org/10.1098/rsta.2018.0019
- Boichu, M., Villemant, B. and Boudon, G., 2011. Degassing at La Soufrière de Guadeloupe volcano (Lesser Antilles) since the last eruptive crisis in 1975–77: Result of a shallow magma intrusion?. *Journal of volcanology and geothermal research*, 203(3-4), pp.102-112.
- Boudon, G., Bourdier, J.-L., Gourgaud, A., Lajoie, J., 1990. Reply. The May 1902 eruptions of Mount Pelée: high-velocity directed blasts or column-collapse nu´ees ardentes ? J. Volcanol. Geotherm. Res. 43. 353–364.
- Boudon, G., Le Friant, A., Villemant, B., Viodé, J.-P., 2005. Martinique. In: Lindsay, J.M., Robertson, R.E.A., Shepherd, J.B., Ali, S. (Eds.), Volcanic Atlas of the Lesser Antilles. Seismic Research Unit. The University of the West Indies, Trinidad and Tobago, WI, pp. 65–102.
- Boudon, G., Lajoie, J., 1989. The 1902 péléean deposits in the Fort Cemetery of St. Pierre, Martinique: A model for the accumulation of turbulent nu´ees ardentes. In: Boudon, G., Gourgaud, A. (Eds.), Mount Pelée, J. Volcanol. Geotherm. Res, vol. 38. Elsevier, pp. 113–129.
- Boudon, G., Le Friant, A., Komorowski, J.-C., Deplus, C., Semet, M.P., 2007. Volcano flank instability in the Lesser Antilles Arc: diversity of scale, processes, and temporal recurrence. J. Geophys. Res. 112, B08205. Boudon, G., Villemant, B., Le Friant, A., Paterne,
- Boudon, G. and Balcone-Boissard, H., 2021, Volcanological evolution of Montagne Pelée (Martinique):

 A textbook case of alternating Plinian and dome-forming eruptions Earth-Science Reviews 221, 103754
- Boudon, G., Balcone-Boissard, H., Villemant, B. and Morgan, D.J., 2015. What factors control superficial lava dome explosivity? *Scientific reports*, *5*(1), pp.1-14.
- Boudon, G., Komorowski, J.C., Villemant, B. and Semet, M.P., 2008. A new scenario for the last magmatic eruption of La Soufrière of Guadeloupe (Lesser Antilles) in 1530 AD Evidence from stratigraphy radiocarbon dating and magmatic evolution of erupted products. *Journal of Volcanology and Geothermal Research*, 178(3), pp.474-490.
- Boudon, G., Balcone-Boissard, H., Solaro, C. and Martel, C., 2017. Revised chronostratigraphy of recurrent ignimbritic eruptions in Dominica (Lesser Antilles arc): Implications on the behavior of the magma plumbing system. *Journal of Volcanology and Geothermal Research*, 343, pp.135-154.
- Bourdier, J.-L., Boudon, G., Gourgaud, A., 1989. Stratigraphy of the 1902 and 1929 nuée ardente deposits, Montagne Pelée, Martinique. In: Boudon, G., Gourgaud, A. (Eds.), Mount Pelée, J. Volcanol. Geotherm. Res, vol. 38, pp. 77-96.
- Bourdier, J.L., Gourgaud, A. and Vincent, P.M., 1985. Magma mixing in a main stage of formation of Montagne Pelée: the Saint Vincent-type scoria flow sequence (Martinique, FWI). *Journal of volcanology and geothermal research*, 25(3-4), pp.309-332.

- Bouvier, A., Vervoort, J.D., Patchett, P.J., 2008. The Lu–Hf and Sm–Nd isotopic composition of CHUR: constraints from unequilibrated chondrites and implications
- Bouvier, A.S., Métrich, N. and Deloule, E., 2010. Light elements, volatiles, and stable isotopes in basaltic melt inclusions from Grenada, Lesser Antilles: Inferences for magma genesis. *Geochemistry, Geophysics, Geosystems, 11*(9).
- Bouvier, A.S., Deloule, E. and Métrich, N., 2010. Fluid inputs to magma sources of St. Vincent and Grenada (Lesser Antilles): new insights from trace elements in olivine-hosted melt inclusions. *Journal of petrology*, *51*(8), pp.1597-1615.
- Bouysse, P., Westercamp, D. and Andreieff, P., 1990. 4. THE LESSER ANTILLES ISLAND ARC1. In *Proceedings of the Ocean Drilling Program: Scientific results* (Vol. 110, p. 29). The Program.
- Boynton, C. H., Westbrook, G. K., Bott, M. H. P. & Long, R. E. (1979). A seismic refraction investigation of crustal structure beneath the Lesser Antilles island arc. *Geophys. J. R. Astron. Soc.* **58**, 371–393.
- Braszus, B., Goes, S., Allen, R., Rietbrock, A., Collier, J., Harmon, N., Henstock, T., Hicks, S., Rychert, C.A., Maunder, B. and Van Hunen, J., 2021. Subduction history of the Caribbean from uppermantle seismic imaging and plate reconstruction. *Nature communications*, 12(1), p.4211.
- Briden, J.C., Rex, D.C., Faller, A.M. and Tomblin, J.F., 1979. K-Ar geochronology and palaeomagnetism of volcanic rocks in the Lesser Antilles island arc. *Philosophical Transactions of the Royal Society of London. Series A, Mathematical and Physical Sciences*, 291(1383), pp.485-528.
- Brombach, T., Marini, L., & Hunziker, J. C. (2000). Geochemistry of the thermal springs and fumaroles of Basse-Terre Island, Guadeloupe, Lesser Antilles. *Bulletin of Volcanology*, *61*(7), 477-490.
- Brousse, R., 1977. Sur La Presence De Verres Non Alteres Dans Les Projections De La Soufriere (Guadeloupe), Durant La Crise De 1976.
- Brown, G.M., Holland, J.G., Sigurdsson, H., Tomblin, J.F. and Arculus, R.J., 1977. Geochemistry of the Lesser Antilles volcanic island arc. *Geochimica et Cosmochimica Acta*, 41(6), pp.785-801.
- Brown SK et al (2015b) Global distribution of volcanism: regional and country profiles. In: Report IV of the GVM/IAVCEI contribution to the UN-ISDR global assessment of risks 2015 (GAR 15), A report by the Global Volcano Model and the International Association of Volcanology and Chemistry of the Earth's Interior, p 797.
- Brown, S.K., Sparks, R.S.J., Mee, K., Vye-Brown, C., Ilyinskaya, E., Jenkins, S.F., Loughlin, S.C., Andreastuti, S., Alvarado, G.I., Atici, G., Auker, M.R., Barsotti, S., Bear-Crozier, A., Berrocoso, M., Branca, S., Camejo, M., Chigna, G., Clouard, V., Cottrell, E., Crummy, J., Dessert, C., Escobar, C.D., Escobar-Wolf, R., Ewert, J., Faria, B., Gahalaut, V.K., Garcia, A., Gordeev, E., Gutierrez, E., Harada, S., Iriate, R., Itikarai, I., Jimenez, N., Jolly, G., Karume, K., Kauahikaua, J., Kelman, M., Kheirkhah, M., Khubaeva, O., Kianji, G., Komorowski, J-C., Kristianto, N, Kyle, P., NA, Lara, L.E.NÇ, Lin, C-H.NN, Lowenstern, J., Macedo, O., Mandeville, C., Marrero, J.M., Meliksetian, K., Mewa, G., Miller, V., Mothes, P., Mruma, A., Munoz, A., Nadim, F., Nancarrow, S., Ortiz, R., Ottemoller, L., Papale, P., Park, K., Petterson, M., Power, J., Ray, J.S., Robertson, R., Saballos, J.A., Scourse, E., Siebert, L., Sisson, T., Smebye, H.C., Stewart, R., Takarada, S., Taylor, P., Turkecan, A., Varley, N., Venzke, E., Villeneuve, V., Viramonte, J., Vougioukalakis, G.E., Yun, S-H., Zahran, H. (2015), Global distribution of volcanism: Regional and country profiles. Report IV of the GVM/IAVCEI contribution to the UN-ISDR Global Assessment of Risks 2015 (GAR 15), A report by the Global Volcano Model & the International Association of Volcanology and Chemistry of the Earth's Interior, 1-797 p. http://www.preventionweb.net/english/hyogo/gar/2015/en/bgdocs/risksection/GVMd.%20Global%20Volcanic%20Hazards%20and%20Risk%20Country%20volcanic%2 0hazard%20and%20risk%20profiles.pdf

- Brown, S.K., Jenkins, S.F., Sparks, R.S.J., Odbert, H., Auker, M.R., 2017. Volcanic fatalities database: analysis of volcanic threat with distance and victim classification. *Jour. Applied Volcanology*, 6:15, DOI 10.1186/s13617-017-0067-4
- Burgisser, A. and Bergantz, G.W., 2011. A rapid mechanism to remobilize and homogenize highly crystalline magma bodies. *Nature*, 471(7337), pp.212-215.
- Burnham, C.W., 1975. Water and magmas; a mixing model. *Geochimica et Cosmochimica Acta*, 39(8), pp.1077-1084.
- Burov, E., Jaupart, C. and Guillou-Frottier, L., 2003. Ascent and emplacement of buoyant magma bodies in brittle-ductile upper crust. *Journal of Geophysical Research: Solid Earth*, 108(B4),
- Cadelis, G., Tourres, R., Molinie, J., Petit, R.H. (2013) Exacerbations d'asthme en Guadeloupe et éruption volcanique à Montserrat (70 km de la Guadeloupe) *Revue des Maladies Respiratoires* 30, 203—214
- Calder, E.S., Luckett, R., Sparks, R.S.J. and Voight, B., 2002. Mechanisms of lava dome instability and generation of rockfalls and pyroclastic flows at Soufriere Hills Volcano, Montserrat. *Geological Society, London, Memoirs*, 21(1), pp.173-190.
- Camejo-Harry, M., Melekhova, E., Blundy, J. and Robertson, R., 2019. Evolution in magma storage conditions beneath Kick-'em-Jenny and Kick-'em-Jack submarine volcanoes, Lesser Antilles arc. *Journal of Volcanology and Geothermal Research*, 373, pp.1-22.
- Cannatelli, C., Doherty, A.L., Esposito, R., Lima, A. and De Vivo, B., 2016. Understanding a volcano through a droplet: A melt inclusion approach. *Journal of Geochemical Exploration*, 171, pp.4-19.
- Carrara, A., Burgisser, A. and Bergantz, G.W., 2019. Lubrication effects on magmatic mush dynamics. *Journal of Volcanology and Geothermal Research*, 380, pp.19-30.
- Carazzo, G., Tait, S. and Kaminski, E., 2019. Marginally stable recent Plinian eruptions of Mt. Pelée volcano (Lesser Antilles): the P2 AD 280 eruption. *Bulletin of Volcanology*, 81(1), p.3.
- Carazzo, G., Tait, S., Kaminski, E. and Gardner, J.E., 2012. The recent Plinian explosive activity of Mt. Pelée volcano (Lesser Antilles): the P1 AD 1300 eruption. *Bulletin of volcanology*, 74(9), pp.2187-2203
- Carazzo, G., Tait, S., Michaud-Dubuy, A., Fries, A. and Kaminski, E., 2020. Transition from stable column to partial collapse during the 79 cal CE P3 Plinian eruption of Mt. Pelée volcano (Lesser Antilles). *Journal of Volcanology and Geothermal Research*, 392, p.106764.
- Carey, S.N. and Sigurdsson, H., 1978. Deep-sea evidence for distribution of tephra from the mixed magma eruption of the Soufriere on St. Vincent, 1902: Ash turbidites and air fall. *Geology*, *6*(5), pp.271-274.
- Carey, S.N. and Sigurdsson, H., 1980. The Roseau ash: Deep-sea tephra deposits from a major eruption on Dominica, Lesser Antilles arc. *Journal of Volcanology and Geothermal Research*, 7(1-2), pp.67-86.
- Caricchi, L., Sheldrake, T.E. and Blundy, J., 2018. Modulation of magmatic processes by CO2 flushing. *Earth and Planetary Science Letters*, 491, pp.160-171.
- Caricchi, L., Burlini, L., Ulmer, P., Gerya, T., Vassalli, M. and Papale, P., 2007. Non-Newtonian rheology of crystal-bearing magmas and implications for magma ascent dynamics. *Earth and Planetary Science Letters*, 264(3-4), pp.402-419
- Carn, S.A., Watts, R.B., Thompson, G. and Norton, G.E., 2004. Anatomy of a lava dome collapse: the 20 March 2000 event at Soufrière Hills Volcano, Montserrat. *Journal of Volcanology and Geothermal Research*, 131(3-4), pp.241-264.

- Carpentier M, Chauvel C, Mattielli N. 2008 Pb— Nd isotopic constraints on sedimentary input into the Lesser Antilles arc system. Earth Planet. Sci. Lett. 272, 199 211. (doi:10.1016/j.epsl. 2008.04.036)
- Carr, B.B., Clarke, A.B. and Vitturi, M.D.M., 2020. Volcanic conduit controls on effusive-explosive transitions and the 2010 eruption of Merapi Volcano (Indonesia). *Journal of Volcanology and Geothermal Research*. 392, p.106767.
- Cashman, K. and Blundy, J., 2013. Petrological cannibalism: the chemical and textural consequences of incremental magma body growth. *Contributions to Mineralogy and Petrology*, 166(3), pp.703-729.
- Cashman, K.V. and Sparks, R.S.J., 2013. How volcanoes work: A 25 year perspective. GSA bulletin, 125(5-6), pp.664-690.
- Cashman, K.V., Sparks, R.S.J. and Blundy, J.D., 2017. Vertically extensive and unstable magmatic systems: a unified view of igneous processes. *Science*, 355(6331).
- Cassidy, M., Manga, M., Cashman, K. and Bachmann, O., 2018. Controls on explosive-effusive volcanic eruption styles. *Nature communications*, *9*(1), pp.1-16.
- Cawthorn, R.G., Curran, E.B. and Arculus, R.J., 1973. A petrogenetic model for the origin of the calcalkaline suite of Grenada, Lesser Antilles. *Journal of Petrology*, 14(2), pp.327-337.
- Chardot, L., Voight, B., Foroozan, R., Sacks, S., Linde, A., Stewart, R., Hidayat, D., Clarke, A., Elsworth, D., Fournier, N. and Komorowski, J.C., 2010. Explosion dynamics from strainmeter and microbarometer observations, Soufrière Hills Volcano, Montserrat: 2008–2009. *Geophysical Research Letters*, 37(19).
- Chenet, M., Grancher, D. and Redon, M., 2014. Main issues of an evacuation in case of volcanic crisis: social stakes in Guadeloupe (Lesser Antilles Arc). *Natural hazards*, 73, pp.2127-2147.
- Chrétien, S. and Brousse, R., 1988. La Montagne Pelée se réveille: comment se prépare une éruption cataclysmique. Editions Boubée.
- Chrétien, S., 1983. Identification et analyse des phénomènes précédant l'éruption du 8 mai 1902 de la Montagne Pelée (Martinique) d'après les documents d'époque (Doctoral dissertation).
- Christeson, G.L., Mann, P., Escalona, A. and Aitken, T.J., 2008. Crustal structure of the Caribbean–northeastern South America arc-continent collision zone. *Journal of Geophysical Research: Solid Earth*, 113(B8).
- Christopher, T.E., Blundy, J., Cashman, K., Cole, P., Edmonds, M., Smith, P.J., Sparks, R.S.J. and Stinton, A., 2015. Crustal-scale degassing due to magma system destabilization and magma-gas decoupling at Soufrière Hills Volcano, Montserrat. *Geochemistry, Geophysics, Geosystems*, 16(9), pp.2797-2811.
- Cole, P.D., Calder, E.S., Druitt, T.H., Hoblitt, R., Robertson, R., Sparks, R.S.J. and Young, S.R., 1998. Pyroclastic flows generated by gravitational instability of the 1996–97 lava dome of Soufriere Hills Volcano, Montserrat. *Geophysical Research Letters*, 25(18), pp.3425-3428.
- Cole, P.D., Robertson, R.E.A., Fedele, L. and Scarpati, C., 2019. Explosive activity of the last 1000 years at La Soufrière, St Vincent, Lesser Antilles. *Journal of Volcanology and Geothermal Research*, 371, pp. 86-100.
- Cole, P.D., Smith, P.J., Stinton, A.J., Odbert, H.M., Bernstein, M.L., Komorowski, J.C. and Stewart, R., 2014. Vulcanian explosions at Soufrière Hills Volcano, Montserrat between 2008 and 2010. *Geological Society, London, Memoirs*, 39(1), pp.93-111.

1 2 3

- Cole, P.D., Robertson, R.E.A., Fedele, L. and Scarpati, C., 2019. Explosive activity of the last 1000 years at La Soufrière, St Vincent, Lesser Antilles. *Journal of Volcanology and Geothermal Research*, 371, pp.86-100.
- Connolly, J.A. and Podladchikov, Y.Y., 2015. An analytical solution for solitary porosity waves: dynamic permeability and fluidization of nonlinear viscous and viscoplastic rock. *Geofluids*, 15(1-2), pp.269-292.
- Cooper, K.M. and Kent, A.J., 2014. Rapid remobilization of magmatic crystals kept in cold storage. *Nature*, 506(7489), pp.480-483.
- Cooper, K.M., Sims, K.W., Eiler, J.M. and Banerjee, N., 2016. Timescales of storage and recycling of crystal mush at Krafla Volcano, Iceland. *Contributions to Mineralogy and Petrology*, 171(6), p.54.
- Cooper K, 2019. Time scales and temperatures of crystal storage in magma reservoirs: implications for magma reservoir dynamics. *Philosophical Transactions of the Royal Society A: Mathematical, Physical and Engineering Sciences*, 377(2139), p.20180009.
- Cooper, G.F., Macpherson, C.G., Blundy, J.D., Maunder, B., Allen, R.W., Goes, S., Collier, J.S., Bie, L., Harmon, N., Hicks, S.P. and Iveson, A.A., 2020. Variable water input controls evolution of the Lesser Antilles volcanic arc. *Nature*, *582*(7813), pp.525-529.
- Cooper, K.M., 2017. What does a magma reservoir look like? The "Crystal's-Eye" view. *Elements*, 13(1), pp.23-28.
- Cooper, G.F., Davidson, J.P. and Blundy, J.D., 2016. Plutonic xenoliths from Martinique, Lesser Antilles: evidence for open system processes and reactive melt flow in island arc crust. *Contributions to Mineralogy and Petrology*, 171, pp.1-21.
- Cordell, D., Unsworth, M.J. and Díaz, D., 2018. Imaging the Laguna del Maule Volcanic Field, central Chile using magnetotellurics: Evidence for crustal melt regions laterally-offset from surface vents and lava flows. *Earth and Planetary Science Letters*, 488, pp.168-180.
- Costa, F., Lara, L., Kyriazis, S.F., Vazquez, J. and Cembrano, J., 2009, April. Time scales and petrogenesis of silicic magmas. In *EGU General Assembly Conference Abstracts* (p. 4124).
- Darnet, M., Wawrzyniak, P., Tarits, P., Hauto, S. (2020)Mapping the geometry of volcanic systems with magnetotelluric soundings: Results from a land and marine magnetotelluric survey performed during the 2018–2019 Mayotte seismovolcanic crisis <u>Journal of Volcanology and Geothermal Research</u> 406(6):107046 DOI:10.1016/j.jvolgeores.2020.107046
- d'Augustin, T., Balcone-Boissard, H., Boudon, G., Martel, C., Deloule, E. and Bürckel, P., 2020. Evidence for an active, transcrustal magma system in the last 60 ka and eruptive degassing budget (H2O, CO2, S, F, Cl, Br): The case of Dominica. *Geochemistry, Geophysics, Geosystems*, 21(9), p.e2020GC009050.
- Le Guen de Kerneizon, M., Bellon, H., Carron, J.P. and Maury, R.C., 1983. L'lle de Sainte-Lucie (Petites Antilles); distinction des principales séries magmatiques à partir des données pétrochimiques et géochronologiques. *Bulletin de la Société Géologique de France*, 7(6), pp.845-853.
- Deegan, F.M., Troll, V.R., Freda, C., Misiti, V., Chadwick, J.P., McLeod, C.L. and Davidson, J.P., 2010. Magma–carbonate interaction processes and associated CO2 release at Merapi Volcano, Indonesia: insights from experimental petrology. *Journal of Petrology*, 51(5), pp.1027-1051.
- Defant, M.J. and Kepezhinskas, P., 2001. Evidence suggests slab melting in arc magmas. *Eos, Transactions American Geophysical Union*, 82(6), pp.65-69.
- Defant, M.J. and Drummond, M.S., 1990. Derivation of some modern arc magmas by melting of young subducted lithosphere. *nature*, *347*(6294), pp.662-665.

- DeMets, C., Jansma, P.E., Mattioli, G.S., Dixon, T.H., Farina, F., Bilham, R., Calais, E. and Mann, P., 2000. GPS geodetic constraints on Caribbean-North America plate motion. *Geophysical Research Letters*. 27(3), pp.437-440.
- Deng, J. and Sykes, L.R., 1995. Determination of Euler pole for contemporary relative motion of Caribbean and North American plates using slip vectors of interplate earthquakes. *Tectonics*, *14*(1), pp.39-53.
- Devine, J.D. and Sigurdsson, H., 1983. The liquid composition and crystallization history of the 1979 Soufriere magma, St. Vincent, WI. *Journal of Volcanology and Geothermal Research*, 16(1-2), pp.1-31.
- Devine, J.D., Murphy, M.D., Rutherford, M.J., Barclay, J., Sparks, R.S.J., Carroll, M.R., Young, S.R. and Gardner, J.E., 1998. Petrologic evidence for pre-eruptive pressure-temperature conditions, and recent reheating, of andesitic magma erupting at the Soufriere Hills Volcano, Montserrat, WI. *Geophysical Research Letters*, 25(19), pp.3669-3672.
- Devine, J.D. and Sigurdsson, H., 1995. Petrology and eruption styles of Kick'em-Jenny submarine volcano, Lesser Antilles island arc. *Journal of Volcanology and Geothermal Research*, 69(1-2), pp.35-58.
- Devine, J.D., Rutherford, M.J., Norton, G.E. and Young, S.R., 2003. Magma storage region processes inferred from geochemistry of Fe–Ti oxides in andesitic magma, Soufriere Hills Volcano, Montserrat, WI. *Journal of Petrology*, 44(8), pp.1375-1400.
- Di Genova, D., Kolzenburg, S., Wiesmaier, S., Dallanave, E., Neuville, D.R., Hess, K.U. and Dingwell, D.B., 2017. A compositional tipping point governing the mobilization and eruption style of rhyolitic magma. *Nature*, 552(7684), pp.235-238.
- DIGIS Team, 2022, "2022-12-PVFZCE_LESSER_ANTILLES.csv", GEOROC Compilation; Convergent Margins, GRO.data, V5. https://doi.org/10.25625/PVFZVE/IYSIHZ
- Dixon, T.H., Farina, F., DeMets, C., Jansma, P., Mann, P. and Calais, E., 1998. Relative motion between the Caribbean and North American plates and related boundary zone deformation from a decade of GPS observations. *Journal of Geophysical Research: Solid Earth*, 103(B7), pp.15157-15182.
- Dorel, J. and Feuillard, M., 1980. Note sur la crise sismo-volcanique à la Soufriére de la Guadeloupe 1975–1977. *Bulletin Volcanologique*, 43(2), pp.419-430.
- Druitt, T.H and Kokelaar, B.P., (2002). The eruption of Soufrière Hills Volcano, Montserrat, from 1995-1999. *Geological Society Memoir*, 21 pp 645.
- Druitt, T.H., Young, S.R., Baptie, B., Bonadonna, C., Calder, E.S., Clarke, A.B., Cole, P.D., Harford, C.L., Herd, R.A., Luckett, R. and Ryan, G., 2002. Episodes of cyclic Vulcanian explosive activity with fountain collapse at Soufrière Hills Volcano, Montserrat. *Memoirs-Geological Society of London*, 21, pp.281-306.
- Dufek, J. and Bachmann, O., 2010. Quantum magmatism: Magmatic compositional gaps generated by melt-crystal dynamics. *Geology*, 38(8), pp.687-690.
- Edmonds, M., Herd, R.A. and Strutt, M.H., 2006. Tephra deposits associated with a large lava dome collapse, Soufrière Hills Volcano, Montserrat, 12–15 July 2003. *Journal of Volcanology and Geothermal Research*, 153(3-4), pp.313-330.
- Edmonds, M., Aiuppa, A., Humphreys, M., Moretti, R., Giudice, G., Martin, R. S., Herd, R., & Christopher, T. (2010). Excess volatiles supplied by mingling of mafic magma at an andesite arc volcano. Geochemistry, Geophysics, Geosystems, 11(4).

- Edmonds, M., Kohn, S.C., Hauri, E.H., Humphreys, M.C. and Cassidy, M., 2016. Extensive, water-rich magma reservoir beneath southern Montserrat. *Lithos*, 252, pp.216-233.
- Esposti Ongaro, T., Komorowski, J-C., Legendre, Y., Neri, A. (2020) Modelling pyroclastic density currents from a subplinian eruption at La Soufrière de Guadeloupe (West Indies), *Bulletin of Volcanology*, 82:76, https://doi.org/10.1007/s00445-020-01411-6
- Ezenwaka, K., Marcaillou, B., Laigle, M., Klingelhoefer, F., Lebrun, J.F., Paulatto, M., Biari, Y., Rolandone, F., Lucazeau, F., Heuret, A. and Pichot, T., 2022. Thermally-constrained fluid circulation and seismicity in the Lesser Antilles subduction zone. *Earth and Planetary Science Letters*, 597, p.117823.
- Farrell, J., Smith, R.B., Husen, S. and Diehl, T., 2014. Tomography from 26 years of seismicity revealing that the spatial extent of the Yellowstone crustal magma reservoir extends well beyond the Yellowstone caldera. *Geophysical Research Letters*, 41(9), pp.3068-3073.
- Faugères JC, Gonthier E, Griboulard R, Masse L. 1993 Quaternary sandy deposits and canyons on the Venezuelan margin and south Barbados accretionary prism. Mar. Geol. 110, 115 142. (doi:10.1016/0025-3227(93)90109-9)
- Fedele, L., Cole, P.D., Scarpati, C. and Robertson, R.E., 2021. Petrological insights on the last 1000 years of explosive activity at La Soufrière volcano, St. Vincent (Lesser Antilles). *Lithos*, 392, p.106150.
- Feuillard, M., Allègre, C.J., Brandeis, G., Gaulon, R., Le Mouel, J.L., Mercier, J.C., Pozzi, J.P. and Semet, M.P., 1983. The 1975–1977 crisis of La Soufrière de Guadeloupe (FWI): a still-born magmatic eruption. *Journal of Volcanology and Geothermal Research*, 16(3-4), pp.317-334.
- Feuillard, M., 2011. La Soufrière de la Guadeloupe : un volcan et un peuple. Éd. Jasor.
- Feuillet, N., F. Beauducel, and P. Tapponnier 2011. Tectonic context of moderate to large historical earthquakes in the Lesser Antilles and mechanical coupling with volcanoes, J. Geophys. Res., 116, B10308, doi:10.1029/2011JB008443
- Fichaut, M., Maury, R.C., Traineau, H., Westercamp, D., Joron, J.L., Gourgaud, A. And Coulon, C., 1989. Magmatology of Mt. Pelée (Martinique, FWI). III: Fractional crystallization versus magma mixing. *Journal of Volcanology and Geothermal Research*, 38(1-2), pp.189-213.
- Fichaut, M., Marcelot, G. And Clocchiatti, R., 1989. Magmatology of Mt. Pelée (Martinique, FWI). II: petrology of gabbroic and dioritic cumulates. *Journal of Volcanology and Geothermal Research*, 38(1-2), pp.171-187.
- Firth, C., Handley, H., Turner, S., Cronin, S. And Smith, I., 2016. Variable conditions of magma storage and differentiation with links to eruption style at Ambrym volcano, Vanuatu. *Journal of Petrology*, *57*(6), pp.1049-1072.
- Fontaine, F.R., Komorowski, J-C., Corbeau, J., Burtin, A., Jadelus, F., Melezan, D., Vidal, C., Zimmermann, B., Lavenaire, J-M., Gabriel, J-G., Saurel, J-M., Lemarchand, A., Grandin, R., de Chabalier, J-B., Beauducel, F., Moune, S., Chilun-Eusebe, E., Robert, V., Moretti, R., Boudon, G., Carazzo, G., Michaud-Dubuy, A., Tait, S., 2021. Report on Pelee (France). Global Volcanism Program, 2021. (Bennis, K.L., and Venzke, E., eds.). *Bulletin of the Global Volcanism Network*, 46:7. Smithsonian Institution. https://doi.org/10.5479/si.GVP.BGVN202107-360120
- Fontaine, F.R., Komorowski, J-C., Corbeau, J., Burtin, A., Grandin, R, Saurel, de Chabalier, J-B., Beauducel, F., Agrinier, P., Moretti, R., Moune, S., J-M Jadelus, F., Melezan, D., Gabriel, J-G, Vidal, C., Zimmermann, B., Vaton, D., Koziol, J., Lavenaire, J-M., Filliaert, A., Chilun-Eusebe, E., Inostroza, M., Métazian, J-P., Satriano, C., Vallée, M., Potier, A., Jessop, D.E., Robert, V., Deroussi, S., Lemarchand, A., Carazzo, G., Bonaimé, S., Le Friant, A., Chaussion, M., Michaud-Dubuy, A., Tait, S., Retailleau, L., Andrieu, A., di Muro, A., Allard, P., Vlastelic, I. 2022. Volcanic

Formatted: Font: (Default) +Body (Calibri), 11 pt

Formatted: Font: +Body (Calibri), 11 pt

Formatted: Font: (Default) +Body (Calibri), 11 pt

1

- unrest of Mount Pelée (Martinique, France), IAVCEI General Assembly, Rotorua, New Zealand, 30 Jan 4 february 2023, abstract submitted.
- Fournier, N., Witham, F., Moreau-Fournier, M. and Bardou, L., 2009. Boiling Lake of Dominica, West Indies: High-temperature volcanic crater lake dynamics. *Journal of Geophysical Research: Solid Earth*, 114(B2).
- Glazner, A.F., 2021. Thermal constraints on the longevity, depth, and vertical extent of magmatic systems. *Geochemistry, Geophysics, Geosystems*, 22(4), p.e2020GC009459.Gómez-García, Á.M., Meeßen, C., Scheck-Wenderoth, M., Monsalve, G., Bott, J., Bernhardt, A. And Bernal, G., 2019. 3-D modeling of vertical gravity gradients and the delimitation of tectonic boundaries: the caribbean oceanic domain as a case study. *Geochemistry, Geophysics, Geosystems*, 20(11), pp.5371-5393.
- Global Volcanism Program, 2023. [Database] Volcanoes of the World (v. 5.0.2; 23 Jan 2023). Distributed by Smithsonian Institution, compiled by Venzke, E. https://doi.org/10.5479/si.GVP.VOTW5-2022.5.0
- Gonnermann, H.M., Manga, M., 2003. Explosive volcanism may not be an inevitable con-sequence of magma fragmentation. Nature 426, 432–435. https://doi.org/10.1038/ nature 02138.
- Gourgaud, A., Fichaut, M. and Joron, J.L., 1989. Magmatology of Mt. Pelée (Martinique, FWI). I: Magma mixing and triggering of the 1902 and 1929 Pelean nuées ardentes. *Journal of Volcanology and Geothermal Research*, 38(1-2), pp.143-169.
- Goes, S.,Collier, J.,Blundy, J.,Davidson, J.,Harmon, N.,Henstock, T.,Kendall, J. M.,Macpherson, C.,Rietbrock, A.,Rychert, K.,Prytulak, J.,van Hunen, J.,Wilkinson, J. J., and Wilson, M. (2019), Project VoiLA: Volatile Recycling in the Lesser Antilles, *Eos*, 100, https://doi.org/10.1029/2019EO117309.
- Graham, A.M. and Thirlwall, M.F., 1981. Petrology of the 1979 eruption of Soufriere Volcano, St. Vincent, Lesser Antilles. *Contributions to Mineralogy and Petrology*, 76(3), pp.336-342.
- Green, N.L. and Harry, D.L., 1999. On the relationship between subducted slab age and arc basalt petrogenesis, Cascadia subduction system, North America. *Earth and Planetary Science Letters*, 171(3), pp.367-381.
- Gueugneau, V., Kelfoun, K., Charbonnier, S., Germa, A. and Carazzo, G., 2020. Dynamics and impacts of the May 8th, 1902 pyroclastic current at Mount Pelée (Martinique): new insights from numerical m₇3₀delling. *Frontiers in Earth Science*, *8*, p.279.
- Ha, G., Montési, L.G. and Zhu, W., 2020. Melt focusing along permeability barriers at subduction zones and the location of volcanic arcs. Geochemistry, Geophysics, Geosystems, 21(12), p.e2020GC009253.
- Halama, R., Boudon, G., Villemant, B., Joron, J.L., Le Friant, A. and Komorowski, J.C., 2006. Pre-eruptive crystallization conditions of mafic and silicic magmas at the Plat Pays volcanic complex, Dominica (Lesser Antilles). *Journal of volcanology and geothermal research*, 153(3-4), pp.200-220.
- Harmon, N., Rychert, C., Collier, J., Henstock, T., van Hunen, J. and Wilkinson, J.J., 2019. Mapping geologic features onto subducted slabs. *Geophysical Journal International*, 219(2), pp.725-733.
- Harris, C.W., Miller, M.S. and Porritt, R.W., 2018. Tomographic imaging of slab segmentation and deformation in the Greater Antilles. *Geochemistry, Geophysics, Geosystems*, 19(8), pp.2292-2307.
- Hayes, G. P., McNamara, D. E., Seidman, L. & Roger, J. (2014). Quantifying potential earthquake and tsunami hazard in the Lesser Antilles subduction zone of the Caribbean region. *Geophys. J. Int.* 196, 510–521.

Formatted: Font: (Default) +Body (Calibri), 11 pt

Formatted: Font: +Body (Calibri), 11 pt

Formatted: Font: (Default) +Body (Calibri), 11 pt

Formatted: Font: +Body (Calibri), 11 pt

Formatted: Font: (Default) +Body (Calibri), 11 pt

Formatted: Font: +Body (Calibri), 11 pt

Formatted: Font: +Body (Calibri), 11 pt

1

- Heap, M.J., Baumann, T.S., Rosas-Carbajal, M., Komorowski, J.C., Gilg, H.A., Villeneuve, M., Moretti, R., Baud, P., Carbillet, L., Harnett, C. And Reuschlé, T., 2021. Alteration-Induced Volcano Instability at La Soufrière de Guadeloupe (Eastern Caribbean). *Journal of Geophysical Research: Solid Earth*, 126(8), p.e2021JB022514.
- Heap, M. J., Baumann, T. S., Rosas-Carbajal, M., Komorowski, J.-C., Gilg, H. A., Villeneuve, M., Moretti, R., Baud, P, Carbillet, L., Harnett, C., Reuschlé, T. (2021b). Alteration-induced volcano instability at La Soufri.re de Guadeloupe (Eastern Caribbean). Journal of Geophysical Research: Solid Earth, 126, e2021JB022514. https://doi.org/10.1029/2021JB022514.
- Heap, M.J., Troll, V.R., Harris, C, Gilg, H. A., Moretti, R., Rosas-Carbajal, M., Komorowski, J.-C., Baud, P. (2022a) Whole-rock oxygen isotope ratios as a proxy for the strength and stiffness of hydrothermally altered volcanic rocks. Bull Volcanol 84, 74, https://doi.org/10.1007/s00445-022-01588-y.
- Heap, M.J. Harnett, C.E., Wadsworth, F.B., Gilg, H. A., Carbillet, I.., Rosas-Carbajal, M., Komorowski, J.-C., Baud, P., Troll, V.R., Deegan, F.M., Holohan, E.P., Moretti, R. (2022b) The tensile strength of hydrothermally altered volcanic rocks. Jour. Volcanol. Geotherm. Res., 428, 107576, https://doi.org/10.1016/j.jvolgeores.2022.107576.
- Heath, E., Macdonald, R., Belkin, H., Hawkesworth, C. and Sigurdsson, H., 1998. Magmagenesis at Soufriere Volcano, St Vincent, Lesser Antilles Arc. *Journal of Petrology*, 39(10), pp.1721-1764.
- Heath, E., Turner, S.P., Macdonald, R., Hawkesworth, C.J. and Van Calsteren, P., 1998. Long magma residence times at an island arc volcano (Soufriere, St. Vincent) in the Lesser Antilles: evidence from 238U–230Th isochron dating. *Earth and Planetary Science Letters*, 160(1-2), pp.49-63.
- Heiken, G., Crowe, B., McGetchin, T., West, F., Eichelberger, J., Bartram, D., Peterson, R. and Wohletz, K., 1980. Phreatic eruption clouds: the activity of la Soufrière de Guadeloupe, FWI, August— October, 1976. Bulletin Volcanologique, 43(2), pp.383-395.
- Hickson C.J., Spurgeon T.C., Tilling R.I. (2013) Eruption Types (Volcanic Eruptions). In: Bobrowsky P.T. (eds) Encyclopedia of Natural Hazards. Encyclopedia of Earth Sciences Series. Springer, Dordrecht. https://doi.org/10.1007/978-1-4020-4399-4_122
- Higgins, O., Sheldrake, T. and Caricchi, L., 2021. Quantitative chemical mapping of plagioclase as a tool for the interpretation of volcanic stratigraphy: an example from Saint Kitts, Lesser Antilles. *Bulletin of volcanology*, 83(8), pp.1-15.
- Higgins, O., Sheldrake, T. and Caricchi, L., 2022. Machine learning thermobarometry and chemometry using amphibole and clinopyroxene: a window into the roots of an arc volcano (Mount Liamuiga, Saint Kitts). *Contributions to Mineralogy and Petrology*, 177(1), pp.1-22.
- Higgins, O., Sheldrake, T. and Caricchi, L., 2021. Quantitative chemical mapping of plagioclase as a tool for the interpretation of volcanic stratigraphy: an example from Saint Kitts, Lesser Antilles. Bulletin of volcanology, 83(8), p.51.
- Hincks, T.K., Komorowski, J.C., Sparks, S.R. and Aspinall, W.P., 2014. Retrospective analysis of uncertain eruption precursors at La Soufrière volcano, Guadeloupe, 1975–77: volcanic hazard assessment using a Bayesian Belief Network approach. *Journal of Applied Volcanology*, 3(1), pp.1-26.
- Hlinka, L., Longpré, M.A., Pérez, W., Kutterolf, S. and Monteleone, B., 2021. Top–down control on eruptive style at Masaya volcano inferred from melt composition. *Earth and Planetary Science Letters*, 572, p.117138.
- Howe, T.M., Lindsay, J.M. and Shane, P., 2015. Evolution of young andesitic–dacitic magmatic systems beneath Dominica, Lesser Antilles. *Journal of Volcanology and Geothermal Research*, 297, pp.69-88.

Formatted: Font: (Default) +Body (Calibri), 11 pt

Formatted: Font: +Body (Calibri), 11 pt

Formatted: Font: (Default) +Body (Calibri), 11 pt

Formatted: Font: +Body (Calibri), 11 pt

Formatted: Font: (Default) +Body (Calibri), 11 pt

1

- Huang, H.H., Lin, F.C., Schmandt, B., Farrell, J., Smith, R.B. and Tsai, V.C., 2015. The Yellowstone magmatic system from the mantle plume to the upper crust. *Science*, 348(6236), pp.773-776.
- Huber, C., Bachmann, O. and Dufek, J., 2012. Crystal-poor versus crystal-rich ignimbrites: A competition between stirring and reactivation. *Geology*, 40(2), pp.115-118.
- Humphreys, M.C., Blundy, J.D. and Sparks, R.S.J., 2006. Magma evolution and open-system processes at Shiveluch Volcano: Insights from phenocryst zoning. *Journal of Petrology*, 47(12), pp.2303-2334
- Humphreys, M., Christopher, T. and Hards, V., 2009. Microlite transfer by disaggregation of mafic inclusions following magma mixing at Soufrière Hills volcano, Montserrat. *Contributions to Mineralogy and Petrology*, 157(5), pp.609-624.
- Humphreys, M.C.S., Edmonds, M., Christopher, T. and Hards, V., 2010. Magma hybridisation and diffusive exchange recorded in heterogeneous glasses from Soufrière Hills Volcano, Montserrat. *Geophysical Research Letters*, *37*(19).
- Hyndman, R.D., Riddihough, R.P. and Herzer, R., 1979. The Nootka fault zone—A new plate boundary off western Canada. *Geophysical Journal International*, 58(3), pp.667-683.
- Inostroza, M., Moune, S., Moretti, R., Bonifacie, M., Robert, V., Burtin, A., & Chilin-Eusebe, E. (2022). Decoding water-rock interaction and volatile input at La Soufriere volcano (Guadeloupe) using time-series major and trace element analyses in gas condensates. *Journal of Volcanology and Geothermal Research*, 425, 107517.
- Inostroza, M., Moune, S., Moretti, R., Robert, V., Bonifacie, M., Chilin-Eusebe, E., ... & Burckel, P. (2022). Monitoring Hydrothermal Activity Using Major and Trace Elements in Low-Temperature Fumarolic Condensates: The Case of La Soufriere de Guadeloupe Volcano. *Geosciences*, 12(7), 267.
- Jackson, M.D., Blundy, J. and Sparks, R.S.J., 2018. Chemical differentiation, cold storage and remobilization of magma in the Earth's crust. *Nature*, *564*(7736), pp.405-409.
- James A (1997) Observations made in the Valley of Desolation following a volcanic eruption, July 1997. Unpublished report, Forestry and Wildlife Division, Dominica
- James A (1988) A Cool Boiling Lake? The New Chronicle (Dominica) June 1988
- Jaupart, C., Allègre, C.J., 1991. Gas content, eruption rate and instabilities of eruption re- gime in silicic volcanoes. Earth Planet. Sci. Lett. 102, 413–429. https://doi.org/ 10.1016/0012-821X(91)90032-D.
- Jarrard, R.D., 1986. Relations among subduction parameters. *Reviews of Geophysics*, 24(2), pp.217-284
- Jarrard, R. D. (2003). Subduction fluxes of water, carbon dioxide, chlorine, and potassium. Geochemistry, Geophysics. Geosystystems, 4(5), 8905. https://doi.org/10.1029/2002GC000392
- Jean-Baptiste, P., Allard, P., Fourré, E., Parello, F., & Aiuppa, A. (2014). Helium isotope systematics of volcanic gases and thermal waters of Guadeloupe Island, Lesser Antilles. *Journal of volcanology and geothermal research*, 283, 66-72.
- Jessop, D.E., Moune, S., Moretti, R., Gibert, D., Komorowski, J.C., Robert, V., Heap, M.J., Bosson, A., Bonifacie, M., Deroussi, S. and Dessert, C., 2021. A multi-decadal view of the heat and mass budget of a volcano in unrest: La Soufrière de Guadeloupe (French West Indies). *Bulletin of Volcanology*, 83(3), pp.1-19.
- Jolivet, J., 1958. La crise volcanique de 1956 à la Soufrière de la Guadeloupe. *Ann. Geophys.*, 11, pp.305-322.

Formatted: Font: +Body (Calibri), 11 pt

- Joseph, E.P., Camejo-Harry, M., Christopher, T., Contreras-Arratia, R., Edwards, S., Graham, O., Johnson, M., Juman, A., Latchman, J.L., Lynch, L., Miller, V.L., Papadopoulos, I., Pascal, K., Robertson, R., Ryan, G.A., Stinton, A., Grandin, R., Hamling, I., Jo, M-J., Barclay, J., Cole, P., Davies, B.V. Sparks, R. S. J., 2022: Responding to eruptive transitions during the 2020-2021 eruption of La Soufrière volcano, St. Vincent. Nature Communications 13 (4129 (2022)), 10.1038/s41467-022-31901-4.
- Karakas, O., Degruyter, W., Bachmann, O. and Dufek, J., 2017. Lifetime and size of shallow magma bodies controlled by crustal-scale magmatism. *Nature Geoscience*, 10(6), pp.446-450.
- Kelman, M.C., Russell, J.K. and Hickson, C.J., 2002. Glaciovolcanism at ember ridge, Mount Cayley volcanic field, southwestern British Columbia. Natural Resources Canada, Geological Survey of Canada.
- Kiddle, E.J., Edwards, B.R., Loughlin, S.C., Petterson, M., Sparks, R.S.J. and Voight, B., 2010. Crustal structure beneath Montserrat, Lesser Antilles, constrained by xenoliths, seismic velocity structure and petrology. *Geophysical Research Letters*, *37*(19).
- Kilgour, G., Gates, S., Kennedy, B., Farquhar, A., McSporran, A. and Asher, C., 2019. Phreatic eruption dynamics derived from deposit analysis: a case study from a small, phreatic eruption from Whakāri/White Island, New Zealand. *Earth, Planets and Space, 71*(1), pp.1-21.
- Kiser, E., Palomeras, I., Levander, A., Zelt, C., Harder, S., Schmandt, B., Hansen, S., Creager, K. and Ulberg, C., 2016. Magma reservoirs from the upper crust to the Moho inferred from high-resolution Vp and Vs models beneath Mount St. Helens, Washington State, USA. *Geology*, 44(6), pp.411-414.
- Kokelaar, B.P., 2002. Setting, chronology and consequences of the eruption of Soufrière Hills Volcano, Montserrat (1995-1999). *Geological Society, London, Memoirs*, 21(1), pp.1-43.
- Komorowski, J.C., Boudon, G., Semet, M., Beauducel, F., Anténor-Habazac, C., Bazin, S., Hammouya, G., Lindsay, J.M., Robertson, R.E.A., Shepherd, J.B. and Ali, S., 2005. Volcanic hazard atlas of the Lesser Antilles. *by J. Lindsay et al*, pp.65-102.
- Komorowski J---C, Legendre Y., Caron B., Boudon G. (2008). Reconstruction and analysis of sub---Plinian tephra dispersal during the 1530 A.D. Soufrière (Guadeloupe) eruption: implications for scenario definition and hazards assessment. J. Volcanol. Geotherm. Res. 178: 491-515
- Komorowski J C., Legendre, Y., Christopher, T., Bernstein, L., R. Stewart, Joseph, E., Fournier, N., Chardot, L., Finizola, A., Wadge, G., Syers, R., Williams, C, Bass, V., 2010. Insights into processes and deposits of hazardous vulcanian explosions at Soufrière Hills Volcano during 2008 and 2009 (Montserrat, West Indies), Geophys. Res. Lett., 37, L00E19, doi:10.1029/2010GL042558
- Komorowski, J.-C., De Chabalier, J.-B., Besson, P., Legendre, Y., Hammouya, G., Dessert, C., Bouin, M.P., Clouard, V., Molinié, J., Bernard, M.L., Pelczar, S., Boudon, G., Ferruci, F., Hirn, B., Levieux, G., Lesales, T., Tinard, P., Horwell, C.J. Michel, A., Boudouma, O. (2011). Characteristics and impact of ashfall in Guadeloupe following the 11 February 2010 Soufrière Hills dome collapse, Abstract 40, presented at 2011 Soufrière Hills Volcano 15 Years On Conference, MVO, Montserrat, W.I., 4–8 April 2011
- Komorowski, J-C., Legendre, Y., Boudon, G., Barsotti, S., Esposti-Ongaro, T., Jenkins, S., Baxter, P., Leone, F., Demain, J-C., Bonnel, C., Neri, A., Spence, R., Aspinall, W., de Chabalier, J-B. (2012). A new Holocene eruptive chronology for la Soufrière de Guadeloupe volcano: implications for credible scenario definition as well as hazard and impact modelling, Colima, Mexico: Cities on Volcanoes, IAVCEI, 7. 1823.
- Komorowski, JC, Hincks, T., Sparks R.S.J., Aspinall, W. and the CASAVA ANR project consortium, 2015. Chapter 8: Improving crisis decision making at times of uncertain volcanic unrest (Guadeloupe,

Formatted: Font: (Default) +Body (Calibri), 11 pt

1 2 3

1976). In: S. Loughlin, S. Sparks, S. Brown, S. Jenkins, C. Vye Brown (Eds) Global Volcanic Hazards and Risk. Cambridge University Press, Cambridge, ISBN: 9781316276273, Cambridge Books Online,

- Komorowski, J-C., Morin, J., Jenkins, S., Kelman, I., 2018. Challenges of volcanic crises on small islands states. In: Deanne Bird, Carina Fearnley, Kat Haynes, Gill Jolly, and Bill McGuire, (Eds), Observing the Volcano World: Volcano Crisis Communication, In: Advances in Volcanology, Springer---International Publishing, doi:10.1007/11157_2015_15, 1-18 pp, eBook ISBN: 978-3-319-44097-2; Hardcover ISBN: 978-3-319-44095-8
- Komorowski J-C, Legendre Y., Metcalfe A., Moretti R., Moune S., Rosas-Carbajal M., Peruzzetto M., Jessop D., Burtin A., Beauducel F., de Chabalier J.B., Lemarchand L., Saurel J-M., Le Friant A., Villemant B., Boudon G., Caron B., Esposti Ongaro T., Barsotti S, Neri A., Heap M. (2022) European Catalogue of Volcanoes. IPGP, BRGM, UCA-OPGC, ISTEP, Instituto nazionale di Geofisca i Vulcanologia, Icelandic Meteorological Office. Retrieved from https://volcanos.eurovolc.eu/?volcano=SDG#.
- Komorowski J-C, Hammouya G (1998) Analytical results and report on the current activity of the Soufrière area as of December 8-9 1998. Unpublished report presented to the Government of Dominica
- Komorowski, J.C., Legendre, Y., Barsotti, S., Esposti-ongaro, T., Jenkins, S., Baxter, P., Boudon, G., Leone, F., Denain, J.C., Gherardi, M. and Lesales, T., 2013, July. ASSESSING LONG-TERM HAZARDS FOR LA SOUFRIERE OF GUADELOUPE VOLCANO: INSIGHTS FROM A NEW ERUPTIVE CHRONOLOGY, CREDIBLE SCENARIO DEFINITION, AND INTEGRATED IMPACT MODELLING. In IAVCEI General Assembly.
- Kopp H, Weinzierl W, Becel A, Charvis P, Evain M, Flueh E, Gailler A, Galve A, Hirn A, Kandilarov A, Klaeschen D, Laigle M, Papenberg C, Planert L and Roux E, 2011. Deep structure of the central Lesser Antilles Island Arc: Relevance for the formation of continental crust. Earth and Planetary Science Letters, 304(1-2), pp.121-134.
- Koulakov, I., Gordeev, E.I., Dobretsov, N.L., Vernikovsky, V.A., Senyukov, S., Jakovlev, A. and Jaxybulatov, K., 2013. Rapid changes in magma storage beneath the Klyuchevskoy group of volcanoes inferred from time-dependent seismic tomography. *Journal of Volcanology and Geothermal Research*, 263, pp.75-91.
- Kozono, T., Koyaguchi, T., 2012. Effects of gas escape and crystallization on the complexity of conduit flow dynamics during lava dome eruptions. J. Geophys. Res. 117, B08204. https://doi.org/10.1029/2012JB009343.
- Lacroix, A., 1904. La Montagne Pelée et ses éruptions. Masson.
- Laigle, M., Hirn, A., Sapin, M., Bécel, A., Charvis, P., Flueh, E., Diaz, J., Lebrun, J.F., Gesret, A., Raffaele, R. and Galvé, A., 2013. Seismic structure and activity of the north-central Lesser Antilles subduction zone from an integrated approach: Similarities with the Tohoku forearc. *Tectonophysics*, 603, pp.1-20.
- Le Friant, A., Deplus, C., Boudon, G., Feuillet, N., Trofimovs, J., Komorowski, J.C., Sparks, R.S.J., Talling, P., Loughlin, S., Palmer, M. and Ryan, G., 2010. Eruption of Soufrière Hills (1995–2009) from an offshore perspective: Insights from repeated swath bathymetry surveys. *Geophysical Research Letters*, 37(19) pp.919-927.
- Le Guern, F., Bernard, A. and Chevrier, R.M., 1980. Soufriere of Guadeloupe 1976–1977 eruption—Mass and energy transfer and volcanic health hazards. *Bulletin volcanologique*, 43(3), pp.577-593.

Formatted: Font: (Default) +Body (Calibri), 11 pt

Formatted: Font: +Body (Calibri), 11 pt

Formatted: Font: +Body (Calibri), 11 pt

- Lees, J.M., 2007. Seismic tomography of magmatic systems. *Journal of Volcanology and Geothermal Research*, 167(1-4), pp.37-56
- Legendre, Y., 2012. Reconstruction fine de l'histoire éruptive et scenarii éruptifs à la soufrière de Guadeloupe: vers un modèle intégré de fonctionnement du volcan (Doctoral dissertation, Paris 7).
- Leone, F., Komorowski, J-C, Gherardi-Leone, M., Lalubie, G. (2019). Integrating spatial accessibility in the design of "volcano" evacuation plans: application in the French West Indies (Guadeloupe and Martinique). Journal of Applied Volcanology, 8:8, 1-22 pp, , https://doi.org/10.1186/s13617-019-0089-1
- Lepointe, E., 1999. Le réveil du volcan de la Soufrière en 1976: la population guadeloupéenne à l'épreuve du danger. Les catastrophes naturelles aux Antilles—D'une Soufrièrea l'autre, edited by: Yacou, A., CERC Université Antilles et de la Guyane, Editions Karthala, Paris, pp.15-71.
- Li, Z., Ni, S., Zhang, B., Bao, F., Zhang, S., Deng, Y. and Yuen, D.A., 2016. Shallow magma chamber under the Wudalianchi Volcanic Field unveiled by seismic imaging with dense array. *Geophysical Research Letters*, 43(10), pp.4954-4961.
- Lindsay, J.M. and Robertson, R.E., 2018. Integrating volcanic hazard data in a systematic approach to develop volcanic hazard maps in the Lesser Antilles. *Frontiers in Earth Science*, 6, p.42
- Lindsay, J.M., Robertson R.E.A., Shepherd, J.B. & Ali, S. (Eds) 2005: Volcanic Hazard Atlas of the Lesser Antilles. Seismic Research Unit, The University of the West Indies, Trinidad and Tobago, W.I., 279p. ISBN: 9769514209 9789769514201
- Lindsay, J.M., Shepherd, J.B. and Wilson, D., 2005. Volcanic and scientific activity at Kick'em Jenny submarine volcano 2001–2002: implications for volcanic hazard in the southern Grenadines, Lesser Antilles. *Natural Hazards*, 34(1), pp.1-24
- Lindsay, J.M., Trumbull, R.B., Schmitt, A.K., Stockli, D.F., Shane, P.A. and Howe, T.M., 2013. Volcanic stratigraphy and geochemistry of the Soufrière Volcanic Centre, Saint Lucia with implications for volcanic hazards. *Journal of volcanology and geothermal research*, 258, pp.126-142.
- Lindsay JM, Smith AL, Roobol MJ, Stasiuk MV (2005) Dominica. In: Lindsay JM, Robertson REA, Shepherd JB, Ali S (eds) Volcanic Hazard Atlas of the Lesser Antilles-Seismic Research Unit. The University of the West Indies, Trinidad and Tobago, pp 1–48
- Lindsay, J.M., Trumbull, R.B. and Siebel, W., 2005. Geochemistry and petrogenesis of late Pleistocene to Recent volcanism in Southern Dominica, Lesser Antilles. Journal of Volcanology and Geothermal Research, 148(3-4), pp.253-294.
- Lindsay, J.M., Trumbull, R.B., Schmitt, A.K., Stockli, D.F., Shane, P.A. and Howe, T.M., 2013. Volcanic stratigraphy and geochemistry of the Soufrière Volcanic Centre, Saint Lucia with implications for volcanic hazards. *Journal of volcanology and geothermal research*, 258, pp.126-142.
- Loughlin, S.C., Luckett, R., Ryan, G., Christopher, T., Hards, V., De Angelis, S., Jones, L. and Strutt, M., 2010. An overview of lava dome evolution, dome collapse and cyclicity at Soufrière Hills Volcano, Montserrat, 2005–2007. *Geophysical Research Letters*, *37*(19).
- Macdonald, K.C. and Holcombe, T.L., 1978. Inversion of magnetic anomalies and sea-floor spreading in the Cayman Trough. *Earth and Planetary Science Letters*, 40(3), pp.407-414.
- Macdonald, R., Hawkesworth, C.J. and Heath, E., 2000. The Lesser Antilles volcanic chain: a study in arc magmatism. *Earth-Science Reviews*, 49(1-4), pp.1-76.
- Mader, H.M., Llewellin, E.W. and Mueller, S.P., 2013. The rheology of two-phase magmas: A review and analysis. *Journal of Volcanology and Geothermal Research*, 257, pp.135-158

Formatted: Font: +Body (Calibri), 11 pt

Formatted: Font: +Body (Calibri), 11 pt

- Mangiacapra, A., Moretti, R., Rutherford, M., Civetta, L., Orsi, G., & Papale, P. (2008). The deep magmatic system of the Campi Flegrei caldera (Italy). *Geophysical Research Letters*, 35(21).
- Mann, C.P., Wallace, P.J. and Stix, J., 2013. Phenocryst-hosted melt inclusions record stalling of magma during ascent in the conduit and upper magma reservoir prior to vulcanian explosions, Soufrière Hills volcano, Montserrat, West Indies. *Bulletin of Volcanology*, 75(2), pp.1-16.
- Marinelli, G., 1976. Temperature in volcanism. Geologische Rundschau, 65(1), pp.864-873.
- Marsh, B.D., 1981. On the crystallinity, probability of occurrence, and rheology of lava and magma. *Contributions to Mineralogy and Petrology*, 78(1), pp.85-98.
- Martel, C., Pichavant, M., Bourdier, J.L., Traineau, H., Holtz, F. and Scaillet, B., 1998. Magma storage conditions and control of eruption regime in silicic volcanoes: experimental evidence from Mt. Pelée. *Earth and Planetary Science Letters*, 156(1-2), pp.89-99.
- Martel, C., 2012. Eruption dynamics inferred from microlite crystallization experiments: application to Plinian and dome-forming eruptions of Mt. Pelée (Martinique, Lesser Antilles). *Journal of Petrology*, 53(4), pp.699-725.
- Martin-Kaye, P.H.A., 1969. A summary of the geology of the Lesser Antilles. HM Stationery Office.
- Mayer, K., Scheu, B., Yilmaz, T.I., Montanaro, C., Albert Gilg, H., Rott, S., Joseph, E.P. and Dingwell, D.B., 2017. Phreatic activity and hydrothermal alteration in the Valley of Desolation, Dominica, Lesser Antilles. *Bulletin of Volcanology*, 79(12), pp.1-19.
- McCann, W.R. and Sykes, L.R., 1984. Subduction of aseismic ridges beneath the Caribbean plate: Implications for the tectonics and seismic potential of the northeastern Caribbean. *Journal of Geophysical Research: Solid Earth*, 89(B6), pp.4493-4519.
- McKenzie, D.A.N., 1984. The generation and compaction of partially molten rock. *Journal of petrology*, 25(3), pp.713-765.
- Melekhova, E., Blundy, J., Martin, R., Arculus, R. and Pichavant, M., 2017. Petrological and experimental evidence for differentiation of water-rich magmas beneath St. Kitts, Lesser Antilles. *Contributions to Mineralogy and Petrology*, 172(11), pp.1-32.
- Melekhova, E., Schlaphorst, D., Blundy, J., Kendall, J.M., Connolly, C., McCarthy, A. and Arculus, R., 2019. Lateral variation in crustal structure along the Lesser Antilles arc from petrology of crustal xenoliths and seismic receiver functions. *Earth and Planetary Science Letters*, 516, pp.12-24.
- Melekhova, E., Blundy, J., Robertson, R. and Humphreys, M.C., 2015. Experimental evidence for polybaric differentiation of primitive arc basalt beneath St. Vincent, Lesser Antilles. *Journal of Petrology*, *56*(1), pp.161-192.
- Melnik, O., Sparks, R.S.J., 2002. Modelling of conduit flow dynamics during explosive ac- tivity at Soufrière Hills Volcano, Montserrat. In: Druitt, T.H., Kokelaar, B.P. (Eds.), The Eruption of Soufrière Hills Volcano, Montserrat, From 1995 to 1999. Geol. Soc. Lond. Mem 21, pp. 307–317. https://doi.org/10.1144/GSL.MEM.2002.021.01.07.
- Melnik, O., Sparks, R.S.J., 1999. Nonlinear dynamics of lava dome extrusion. Nature 402, 37–41. https://doi.org/10.1038/46950.
- Metcalfe, A., Moune, S., Komorowski, J.C., Kilgour, G., Jessop, D.E., Moretti, R. and Legendre, Y. (2021). Corrigendum: Magmatic Processes at La Soufrière de Guadeloupe: Insights from Crystal Studies and Diffusion Timescales for eruption onset. Frontiers in Earth Science, 9, p.78.
- Metcalfe, A., Moune, S., Komorowski, J.C. and Moretti, R., 2022. Bottom-up vs top-down drivers of eruption style: Petro-geochemical constraints from the holocene explosive activity at La Soufrière de Guadeloupe. *Journal of Volcanology and Geothermal Research*, p.107488.

- Metcalfe, A., 2022. Insights into the Origin and Dynamics of Past Eruptions of La Soufrière de Guadeloupe from Melt Inclusions: Implications for Future Unrest and Environmental Impact. *PhD thesis, Université de Paris.*
- Metcalfe A, Moune S, Moretti R, Komorowsk J-C and Aubry TJ (Submitted2023). Volatile Emissions from Past Eruptions at La Soufrière de Guadeloupe (Lesser Antilles): Insights into Degassing Processes and Atmospheric Impacts. Submitted t Acceptedo: Frontiers in Earth Science, Women in Science: Volcanology 2022.
- Michaud-Dubuy, A., Carazzo, G., Tait, S., Le Hir, G., Fluteau, F. and Kaminski, E., 2019. Impact of wind direction variability on hazard assessment in Martinique (Lesser Antilles): The example of the 13.5 ka cal BP Bellefontaine Plinian eruption of Mount Pelée volcano. *Journal of Volcanology and Geothermal Research*, 381, pp.193-208.
- Michaud-Dubuy, A., Dynamics of Plinian eruptions: re-assessment of volcanic hazard in Martinique. Earth Sciences. Université de Paris, 2019. English. NNT: 2019UNIP7019 HAL Id: tel-02981006 https://tel.archives-ouvertes.fr/tel-02981006
- Michaud-Dubuy, A., Carazzo, G., Kaminski, E., 2021. Volcanic hazard assessment for tephra fallout in Martinique. Journal of Applied Volcanology, 10:8 https://doi.org/10.1186/s13617-021-00106-7
- Moore, L. R. et al. Bubbles matter: An assessment of the contribution of vapour bubbles to melt inclusion volatile budgets. American Mineralogist 100, 806–823 (2015).
- Moretti, R., Komorowski, J.C., Ucciani, G., Moune, S., Jessop, D., de Chabalier, J.B., Beauducel, F., Bonifacie, M., Burtin, A., Vallee, M. Deroussi, S., Robert, V., Gibert, D., Didier, T., Kitou, T., Feuillet, N., Allard, P., Tamburello, G., Shreve, T., Saurel, J-M, Lemarchand, A., Rosas-Carbajal, M., Agrinier, P., Le Friant, A., Chaussidon, M., 2020a. The 2018 unrest phase at La Soufrière of Guadeloupe (French West Indies) andesitic volcano: Scrutiny of a failed but prodromal phreatic eruption. *Journal of Volcanology and Geothermal Research*, 393, p.106769.
- Moretti, R., Arienzo, I., Civetta, L., Orsi, G. and Papale, P., 2013. Multiple magma degassing sources at an explosive volcano. *Earth and Planetary Science Letters*, *367*, pp.95-104.
- Moretti, R., Moune, S., Robert, V., Jessop, D. E., Didier, T., Bonifacie, M., & Komorowski, J. C. (2020). Intercomparison of geochemical techniques at La Soufrière de Guadeloupe (FWI) volcano: their advantages and their limits over a long-standing unrest. *Italian Journal of Geosciences*, 139(3), 398-412
- Moretti, R. (2005). Polymerisation, basicity, oxidation state and their role in ionic modelling of silicate melts. *Annals of Geophysics*. 4-5 (48)
- Moretti, R. (2022). Redox behavior of degassing magmas: critical review and comparison of glass-based oxybarometers with application to Etna volcano. Comptes Rendus. Géoscience, 354(S1), 1-31.
- Moretti, R., & Papale, P. (2004). On the oxidation state and volatile behavior in multicomponent gas—melt equilibria. Chemical Geology, 213(1-3), 265-280.
- Moretti, R., & Ottonello, G. (2022). Silicate melt thermochemistry and the redox state of magmas. Reviews in Mineralogy and Geochemistry, 87(1), 339-403.
- Moretti, R., Arienzo, I., Orsi, G., Civetta, L., & D'Antonio, M. (2013). The deep plumbing system of Ischia: a physico-chemical window on the fluid-saturated and CO2-sustained Neapolitan volcanism (southern Italy). Journal of Petrology, 54(5), 951-984.

Formatted: Font: (Default) +Body (Calibri), 11 pt

Formatted: Font: (Default) +Body (Calibri), 11 pt

Formatted: Font: +Body (Calibri), 11 pt

Formatted: Font: (Default) +Body (Calibri), 11 pt

Formatted: Font: (Default) +Body (Calibri), 11 pt

Formatted: Normal (Web), Indent: Left: 0", Hanging: 0.49", Space Before: 0 pt, After: 0 pt, Line spacing: Multiple 1.15 li, Adjust space between Latin and Asian text, Adjust space between Asian text and numbers

- Moretti, R., Arienzo, I., Di Renzo, V., Orsi, G., Arzilli, F., Brun, F., D'Antonio, M., Mancini, L., & Deloule, E. (2019). Volatile segregation and generation of highly vesiculated explosive magmas by volatilemelt fining processes: the case of the Campanian Ignimbrite eruption. Chemical Geology, 503, 1-14.
- Moretti, R., Arienzo, I., Di Renzo, V., Orsi, G., Arzilli, F., Brun, F., D'Antonio, M., Mancini, L. and Deloule, E., 2019. Volatile segregation and generation of highly vesiculated explosive magmas by volatile-melt fining processes: the case of the Campanian Ignimbrite eruption. *Chemical Geology*, 503, pp.1-14.
- Moretti R, Robert V, Moune S, Inostroza M, Jessop DE, Tassi F, Vaselli O, Bonifacie M, Fiebig J, Labidi J, Vlastelic I, Chilin-Eusebe E, Grassa F, Metcalfe A, Glynn C, Allard P (Submitted 2023). The geochemistry of magmatic solicitations on volcanic-hydrothermal systems: the long-standing unrest of La Soufrière de Guadeloupe dissected via non-condensable gases. Abstract submitted to EGU 2023, Session GMPV9.3 Geochemical monitoring of volcanic systems: methods, findings, and perspectives.
- Moune, S., Moretti, R., Burtin, A., Jessop, D.E., Didier, T., Robert, V., Bonifacie, V., Tamburello, G., Komorowski, J-C., Allard, P., Buscetti, M. (2022). Gas monitoring of volcanic-hydrothermal plumes in a tropical environment: the case of La Soufrière de Guadeloupe unrest volcano. *Frontiers in Earth Sciences*.
- Moyen, J.F., 2009. High Sr/Y and La/Yb ratios: the meaning of the "adakitic signature". *Lithos*, 112(3-4), pp.556-574.
- Mullen, E.K. and Weis, D., 2015. Evidence for trench-parallel mantle flow in the northern Cascade Arc from basalt geochemistry. *Earth and Planetary Science Letters*, 414, pp.100-107.
- Murphy, M.D., Sparks, R.S.J., Barclay, J., Carroll, M.R. and Brewer, T.S., 2000. Remobilization of andesite magma by intrusion of mafic magma at the Soufriere Hills Volcano, Montserrat, West Indies. *Journal of petrology*, 41(1), pp.21-42.
- Murphy, M.D., Sparks, R.S.J., Barclay, J., Carroll, M.R., Lejeune, A.M., Brewer, T.S., MacDonald, R., Black, S. and Young, S., 1998. The role of magma mixing in triggering the current eruption at the Soufriere Hills volcano, Montserrat, West Indies. *Geophysical Research Letters*, 25(18), pp.3433-3436.
- Nicholls HAA (1880a) The volcanic eruption in Dominica. Nature 21:372-373
- Nicholls HAA (1880b) Visit to the scene of the late volcanic eruption. The Dominican, January 17 1880
- Norton, G.E., Watts, R.B., Voight, B., Mattioli, G.S., Herd, R.A., Young, S.R., Devine, J.D., Aspinnall, W.P., Bonadonna, C., Baptie, B.J. and Edmonds, M., 2002. Pyroclastic flow and explosive activity at Soufrière Hills Volcano, Montserrat, during a period of virtually no magma extrusion (March 1998 to November 1999). *Geological Society, London, Memoirs*, 21(1), pp.467-481.
- Ober FA (1880) Camps in the Caribbees: The adventures of a Naturalist in the Lesser Antilles. Boston, US: Lee and Shepherd; Edinburgh: Douglas. (Reviewed in Nature July 8 1880 p 215)
- Odbert, H.M., Ryan, G.A., Mattioli, G.S., Hautmann, S., Gottsmann, J., Fournier, N. and Herd, R.A., 2014a. Volcano geodesy at the Soufrière Hills Volcano, Montserrat: a review. *Geological Society, London, Memoirs*, 39(1), pp.195-217.
- Odbert, H.M., Stewart, R.C. and Wadge, G., 2014b. Cyclic phenomena at the Soufrière Hills volcano, Montserrat. *Geological Society, London, Memoirs*, 39(1), pp.41-60.
- Ostorero, L., Boudon, G., Balcone-Boissard, H., Morgan, D.J., D'augustin, T. and Solaro, C., 2021. Time-window into the transcrustal plumbing system dynamics of Dominica (Lesser Antilles). Scientific Reports, 11(1), p.11440.

- Ottonello, G., Moretti, R., Marini, L., & Zuccolini, M. V. (2001). Oxidation state of iron in silicate glasses and melts: a thermochemical model. Chemical geology, 174(1-3), 157-179.
- OVSG-IPGP (1999-2023). Monthly reports on the activity of La Soufrière de Guadeloupe and on regional seismicity. Gourbeyre: https://www.ipgp.fr/communiques-et-bulletins-de-lobservatoire/?categorie=&domaine=&date=&observatoire-associe=398&motcle=
- Palmer, M.R., Hatter, S.J., Gernon, T.M., Taylor, R.N., Cassidy, M., Johnson, P., Le Friant, A. and Ishizuka, O., 2016. Discovery of a large 2.4 Ma Plinian eruption of Basse-Terre, Guadeloupe, from the marine sediment record. *Geology*, 44(2), pp.123-126.
- Papale, P., Moretti, R., & Barbato, D. (2006). The compositional dependence of the saturation surface of H2O+ CO2 fluids in silicate melts. Chemical Geology, 229(1-3), 78-95.
- Papale, P., Moretti, R., & Paonita, A. (2022). Thermodynamics of multi-component gas—melt equilibrium in magmas: Theory, models, and applications. Reviews in Mineralogy and Geochemistry, 87(1), 431-556.
- Parkinson, I.J., Arculus, R.J. and Eggins, S.M., 2003. Peridotite xenoliths from Grenada, Lesser Antilles island arc. *Contributions to Mineralogy and Petrology*, *146*, pp.241-262.
- Parmigiani, A., Huber, C., Bachmann, O., 2014. Mush microphysics and the reactivation of crystal-rich magma reservoirs. *J. Geophys. Res., Solid Earth*, 119, pp. 6308-6322,
- Paulatto, M., Laigle, M., Galve, A., Charvis, P., Sapin, M., Bayrakci, G., Evain, M. and Kopp, H., 2017. Dehydration of subducting slow-spread oceanic lithosphere in the Lesser Antilles. *Nature communications*, 8(1), pp.1-11.
- Paulatto, M., Annen, C., Henstock, T.J., Kiddle, E., Minshull, T.A., Sparks, R.S.J. and Voight, B., 2012. Magma chamber properties from integrated seismic tomography and thermal modeling at Montserrat. *Geochemistry, Geophysics, Geosystems*, 13(1).
- Perret, F.A., 1935. The eruption of Mt. Pelee 1929-1932: Publication/Carnegie Institution of Washington.
- Peruzzetto, M., Komorowski, J.C., Le Friant, A., Rosas-Carbajal, M., Mangeney, A. and Legendre, Y., 2019. Modeling of partial dome collapse of La Soufrière of Guadeloupe volcano: implications for hazard assessment and monitoring. *Scientific reports*, *9*(1), pp.1-15.
- Pichavant, M., Poussineau, S., Lesne, P., Solaro, C. and Bourdier, J.L., 2018. Experimental parametrization of magma mixing: application to the AD 1530 eruption of La Soufrière, Guadeloupe (Lesser Antilles). *Journal of Petrology*, 59(2), pp.257-282.
- Pichavant, M., Martel, C., Bourdier, J.L. and Scaillet, B., 2002. Physical conditions, structure, and dynamics of a zoned magma chamber: Mount Pelée (Martinique, Lesser Antilles Arc). *Journal of Geophysical Research: Solid Earth*, 107(B5), pp.ECV-1.
- Plail, M., Edomonds, M., Woods, A. W., barclay J., Humphreys, M. C. S., Herd, R. A., Christopher T. E.: Mafic enclaves record syn-eruptive basalt intrusion and mixing. *Earth and Planetary Science Letters*, 484 [2018] 30-40 doi: 10.1016/j.epsl.2017.11.033
- Popa, R.G., Bachmann, O. and Huber, C., 2021. Explosive or effusive style of volcanic eruption determined by magma storage conditions. *Nature Geoscience*, *14*(10), pp.781-786.
- Poussineau, S., 2005. Dynamique des magmas andésitiques: approche expérimentale et pétrostructurale; application à la Soufrière de Guadeloupe et à la Montagne Pelée (Doctoral dissertation, Université d'Orléans).
- Pritchard, M.E. and Gregg, P.M., 2016. Geophysical evidence for silicic crustal melt in the continents: where, what kind, and how much? *Elements*, 12(2), pp.121-127.

1

- Pritchard, M.E., Biggs, J., Wauthier, C., Sansosti, E., Arnold, D.W., Delgado, F., Ebmeier, S.K., Henderson, S.T., Stephens, K., Cooper, C. and Wnuk, K., 2018. Towards coordinated regional multi-satellite InSAR volcano observations: results from the Latin America pilot project. *Journal of Applied Volcanology*, 7(1), pp.1-28.
- Pyle, D.M., Barclay, J. and Armijos, M.T., 2018. The 1902–3 eruptions of the Soufrière, St Vincent: Impacts, relief and response. *Journal of Volcanology and Geothermal Research*, 356, pp.183-199.
- Rasmussen, D.J., Plank, T.A., Roman, D.C. and Zimmer, M.M., 2022. Magmatic water content controls the pre-eruptive depth of arc magmas. *Science*, *375*(6585), pp.1169-1172.
- Rea, W.J. and Baker, P.E., 1980. The geochemical characteristics and conditions of petrogenesis of the volcanic rocks of the northern Lesser Antilles—a review. *Bulletin Volcanologique*, 43(2), pp.325-336
- Ricci, J., Quidelleur, X., Pallares, C. and Lahitte, P., 2017. High-resolution K-Ar dating of a complex magmatic system: the example of Basse-Terre Island (French West Indies). Journal of Volcanology and Geothermal Research, 345, pp.142-160.
- Robertson, R.E.A., 1992. Volcanic hazard and risk assessment of the Soufriere volcano, St. Vincent, West Indies (Doctoral dissertation, University of Leeds (Department of Earth Sciences)).
- Robertson, R.E.A., Cole, P., Sparks, R.S.J., Harford, C., Lejeune, A.M., McGuire, W.J., Miller, A.D., Murphy, M.D., Norton, G., Stevens, N.F. and Young, S.R., 1998. The explosive eruption of Soufrière Hills volcano, Montserrat, West Indies, 17 September, 1996. *Geophysical Research Letters*, 25(18), pp.3429-3432.
- Robertson, R.E., 1995. An assessment of the risk from future eruptions of the Soufriere volcano of St. Vincent, West Indies. *Natural Hazards*, 11(2), pp.163-191.
- Robertson, R.E., 2003. Making Use of Geology-the Relevance of Geology and Geological Information to the Development Process in St Vincent and the Grenadines. In St. Vincent and the Grenadines Country Conference, Kingstown, St. Vincent. May (pp. 22-24).
- Robertson, R.E.A., Aspinall, W.P., Herd, R.A., Norton, G.E., Sparks, R.S.J. and Young, S.R. (2000): The 1995-1998 eruption of the Soufrière Hills volcano, Montserrat, W.I. *Philosophical Transactions of the Royal Society of London, Series A: Mathematical, Physical and Engineering Sciences*, Vol. 358, No 1770, pp. 1619-1637, https://doi.org/10.1098/rsta.2000.0607
- Robson GR, Willmore PL (1955) Some heat measurements in West Indian Soufrières. Bull Volcanol 17:13-39
- Roggensack, K., Hervig, R.L., McKnight, S.B. and Williams, S.N., 1997. Explosive basaltic volcanism from Cerro Negro volcano: influence of volatiles on eruptive style. *Science*, *277*(5332), pp.1639-1642.
- Rojas-Agramonte, Y., Williams, I.S., Arculus, R., Kröner, A., García-Casco, A., Lázaro, C., Buhre, S., Wong, J., Geng, H., Echeverría, C.M. and Jeffries, T., 2017. Ancient xenocrystic zircon in young volcanic rocks of the southern Lesser Antilles island arc. Lithos, 290, pp.228-252.
- Roobol, M.J. and Smith, A.L., 2004. Volcanology of Saba and St. *Eustatius, Northern Lesser Antilles*. *Royal Netherlands Academy of Arts and Sciences, Amsterdam*.
- Roobol, M.J. and Smith, A.L., 1975. A comparison of the recent eruptions of Mt. Pelée, Martinique and Soufrière, St. Vincent. *Bulletin volcanologique*, *39*(2), pp.214-240.
- Rosas-Carbajal, M., Komorowski, J-C, Nicollin, F., Gibert, D. (2016). Volcano electrical tomography unveils collapse hazard linked to hydrothermal system structure and dynamics. *Scientific Reports, Nature Publishing Group*, on line 26-07-2016, 6:28999, doi:10.1038/srep29899

Formatted: Font: (Default) +Body (Calibri), 11 pt

1

- Rosenberg, C.L. and Handy, M.R., 2005. Experimental deformation of partially melted granite revisited: implications for the continental crust. *Journal of metamorphic Geology*, 23(1), pp.19-28.
- Rosencrantz, E. and Sclater, J.G., 1986. Depth and age in the Cayman Trough. *Earth and Planetary Science Letters*, 79(1-2), pp.133-144.
- Rubin, A.E., Cooper, K.M., Till, C.B., Kent, A.J., Costa, F., Bose, M., Gravley, D., Deering, C. and Cole, J., 2017. Rapid cooling and cold storage in a silicic magma reservoir recorded in individual crystals. *Science*, *356*(6343), pp.1154-1156.
- Ruzié, L., Moreira, M. and Crispi, O., 2012. Noble gas isotopes in hydrothermal volcanic fluids of La Soufrière volcano, Guadeloupe, Lesser Antilles arc. *Chemical Geology*, 304, pp.158-165.
- Samper, A., Quidelleur, X., Boudon, G., Le Friant, A. and Komorowski, J.C., 2008. Radiometric dating of three large volume flank collapses in the Lesser Antilles Arc. *Journal of Volcanology and Geothermal Research*, 176(4), pp.485-492.
- Samper, A., Quidelleur, X., Komorowski, J.C., Lahitte, P. and Boudon, G., 2009. Effusive history of the grande decouverte volcanic complex, southern basse-terre (guadeloupe, french west indies) from new k–ar cassignol–gillot ages. *Journal of Volcanology and Geothermal Research*, 187(1-2), pp.117-130.
- Sapper K (1903) Ein Besuch von Dominica. Zentralblatt für Mineralogie, Geologie, Paleontologie 305-314
- Scandone, R., Cashman, K.V. and Malone, S.D., 2007. Magma supply, magma ascent and the style of volcanic eruptions. *Earth and Planetary Science Letters*, 253(3-4), pp.513-529.
- Schlaphorst, D., Kendall, J.M., Baptie, B., Latchman, J.L. and Tait, S., 2017. Gaps, tears and seismic anisotropy around the subducting slabs of the Antilles. *Tectonophysics*, 698, pp.65-78.
- Schlaphorst D, Melekhova E,Kendall J-M, Blundy J, Latchman JL. 2018 Probing layered arc crust in the Lesser Antilles using receiver functions. R. Soc. open sci. 5: 180764. http://dx.doi.org/10.1098/rsos.180764
- Schlaphorst, D., Harmon, N., Kendall, J. M., Rychert, C. A., Collier, J., Rietbrock, A., 2021. Variation in upper plate crustal and lithospheric mantle structure in the Greater and Lesser Antilles from ambient noise tomography. Geochemistry, Geophysics, Geosystems, 22, e2021GC009800.https://doi-org.insu.bib.cnrs.fr/10.1029/2021GC009800.
- Schleicher, J.M. and Bergantz, G.W., 2017. The mechanics and temporal evolution of an open-system magmatic intrusion into a crystal-rich magma. *Journal of Petrology*, *58*(6), pp.1059-1072.
- Schleicher, J.M., Bergantz, G.W., Breidenthal, R.E. and Burgisser, A., 2016. Time scales of crystal mixing in magma mushes. *Geophysical Research Letters*, 43(4), pp.1543-1550.
- Semet, M., Vatin-Pérignon, N., Vincent, P.M. and Joron, J.L., 1981. L'éruption volcanique du XVI éme siècle de la Soufrière de Guadeloupe. Mélanges de magmas et dynamisme éruptif. *Bulletin PIRPSEV-CNRS*, p.42.
- Shaw, H.R., 1969. Rheology of basalt in the melting range. *Journal of Petrology*, 10(3), pp.510-535.
- Sheldrake, T.E., Sparks, R.S.J., Cashman, K.V., Wadge, G. and Aspinall, W.P., 2016. Similarities and differences in the historical records of lava dome-building volcanoes: Implications for understanding magmatic processes and eruption forecasting. *Earth-Science Reviews*, 160, pp.240-263.
- Shepherd J.B., Robertson RE.A., Latchman J.L. & L. Lynch (2002): Precursory activity to the 1995 eruption of the Soufrière Hills Volcano, Montserrat. Beyond Walls: Multi-disciplinary Perspectives

Formatted: Font: +Body (Calibri), 11 pt, No underline, Font color: Auto

Formatted: Font: +Body (Calibri), 11 pt

Formatted: Font: (Default) +Body (Calibri), 11 pt

- Montserrat Conference, the School of Continuing Studies, U.W.I., 13-14th December 2002. *Oral Presentation*. http://www.cavehill.uwi.edu/BNCCde/montserrat/conference/paperdex.html.
- Shepherd, J.B., Aspinall, W.P., Rowley, K.C., Pereira, J., Sigurdsson, H., Fiske, R.S. and Tomblin, J.F., 1979. The eruption of Soufrière volcano, St Vincent April–June 1979. *Nature*, 282(5734), pp.24-28
- Shepherd, J.B. and Sigurdsson, H., 1982. Mechanism of the 1979 explosive eruption of Soufriere volcano, St. Vincent. *Journal of Volcanology and Geothermal Research*, 13(1-2), pp.119-130.
- Sheppard, S., Occhipinti, S.A. and Tyler, I.M., 2003. The relationship between tectonism and composition of granitoid magmas, Yarlarweelor Gneiss Complex, Western Australia. *Lithos*, 66(1-2), pp.133-154.
- Sides, I.R., Edmonds, M., Maclennan, J., Swanson, D.A. and Houghton, B.F., 2014. Eruption style at Kīlauea Volcano in Hawai 'i linked to primary melt composition. *Nature Geoscience*, 7(6), pp.464-469
- Sigurdsson, H. and Carey, S.N., 1981. Marine tephrochronology and Quaternary explosive volcanism in the Lesser Antilles arc. In *Tephra studies* (pp. 255-280). Springer, Dordrecht.
- Sinton, C.W., Christie, D.M., Coombs, V.L., Nielsen, R.L. and Fisk, M.R., 1993. Near-primary melt inclusions in anorthite phenocrysts from the Galapagos Platfrom. *Earth and Planetary Science Letters*, 119(4), pp.527-537.
- Smith, A.L., Roobol, M.J., Mattioli, G.S., Fryxell, J.E., Daly, G.E. and Fernandez, L.A., 2013. *The volcanic geology of the mid-arc Island of Dominica* (Vol. 496). Geological Society of America.
- Smith, A.L. and Roobol, M.J., 1990. Mt. Pelée, Martinique: a study of an active island-arc volcano (Vol. 175). Geological Society of America.
- Solano, J.M.S., Jackson, M.D., Sparks, R.S.J., Blundy, J.D. and Annen, C., 2012. Melt segregation in deep crustal hot zones: a mechanism for chemical differentiation, crustal assimilation and the formation of evolved magmas. *Journal of Petrology*, *53*(10), pp.1999-2026.
- Solaro, C., Balcone-Boissard, H., Morgan, D.J., Boudon, G., Martel, C. and Ostorero, L., 2020. A system dynamics approach to understanding the deep magma plumbing system beneath Dominica (Lesser Antilles). *Frontiers in Earth Science*, 8.
- Solaro, C., Martel, C., Champallier, R., Boudon, G., Balcone-Boissard, H. and Pichavant, M., 2019. Petrological and experimental constraints on magma storage for large pumiceous eruptions in Dominica island (Lesser Antilles). *Bulletin of Volcanology*, 81(9), pp.1-22.
- Sparks, R.S.J., 1978. The dynamics of bubble formation and growth in magmas: a review and analysis. J. Volcanol. Geotherm. Res. 3, 1–37. https://doi.org/10.1016/0377-0273 (78)90002-1.
- Sparks, R.S.J., 1997. Causes and consequences of pressurisation in lava dome eruptions. *Earth and Planetary Science Letters*, 150(3-4), pp.177-189.
- Sparks, R.S.J., Young, S.R., Barclay, J., Calder, E.S., Cole, P., Darroux, B., Davies, M.A., Druitt, T.H., Harford, C., Herd, R. and James, M., 1998. Magma production and growth of the lava dome of the Soufriere Hills Volcano, Montserrat, West Indies: November 1995 to December 1997. *Geophysical Research Letters*, 25(18), pp.3421-3424
- Sparks, R.S.J., Barclay, J., Calder, E.S., Herd, R.A., Komorowski, J-C., Norton, G.E., Ritchie, L., Voight, B., Woods, A.W., 2002. Generation of a debris avalanche and violent pyroclastic density current: the Boxing Day eruption of 26 December 1997 at the Soufrière Hills Volcano, Montserrat. In: T.H. Druitt, B.P. Kokelaar (Eds), The eruption of Soufrière Hills Volcano, Montserrat, from 1995 to 1999, Geological Society, London, Memoirs, 21, 409---434

Formatted: Font: (Default) +Body (Calibri), 11 pt

Formatted: Font: +Body (Calibri), 11 pt

1

- Sparks, R.S.J., Young, S.R. (2002) The eruption of Soufrière Hills Volcano, Montserrat (1995-1998). In: DRUITT, T. H. & KOKELAAR, B. P. (eds) The Eruption of Soufriere Hills Volcano, Montserrat, 1995 to 1999. Geological Society, London, Memoirs, pp. 45-70
- Sparks, R.S.J., Annen, C., Blundy, J.D., Cashman, K.V., Rust, A.C. and Jackson, M.D., 2019. Formation and dynamics of magma reservoirs. *Philosophical Transactions of the Royal society A*, *377*(2139), p.20180019.
- Sparks, R.S.J. and Cashman, K.V., 2017. Dynamic magma systems: implications for forecasting volcanic activity. *Elements*, 13(1), pp.35-40.
- Sparks, S.R., Sigurdsson, H. and Wilson, L., 1977. Magma mixing: a mechanism for triggering acid explosive eruptions. *Nature*, 267, pp.315-318.
- Spiegelman, M., Kelemen, P.B. and Aharonov, E., 2001. Causes and consequences of flow organization during melt transport: The reaction infiltration instability in compactible media. *Journal of Geophysical Research: Solid Earth*, 106(B2), pp.2061-2077.
- Stamper, C.C., Blundy, J.D., Arculus, R.J. and Melekhova, E., 2014. Petrology of plutonic xenoliths and volcanic rocks from Grenada, Lesser Antilles. *Journal of Petrology*, 55(7), pp.1353-1387.
- Steele-Macinnis, M., Esposito, R. and Bodnar, R.J., 2011. Thermodynamic model for the effect of post-entrapment crystallization on the H2O–CO2 systematics of vapor-saturated, silicate melt inclusions. *Journal of Petrology*, *52*(12), pp.2461-2482.
- Stinton, A.J., Cole, P.D., Stewart, R.C., Odbert, H.M. and Smith, P., 2014. The 11 February 2010 partial dome collapse at Soufriere Hills volcano, Montserrat. *Geological Society, London, Memoirs*, 39(1), pp.133-152.
- Symithe, S., E. Calais, J. B. de Chabalier, R. Robertson, and M. Higgins (2015), Current block motions and strain accumulation on active faults in the Caribbean, J. Geophys. Res. Solid Earth, 120, doi:10.1002/2014JB011779
- Tamburello, G., Moune, S., Allard, P., Venugopal, S., Robert, V., Rosas-Carbajal, M., ... & Moretti, R. (2019). Spatio-temporal relationships between fumarolic activity, hydrothermal fluid circulation and geophysical signals at an arc volcano in degassing unrest: La Soufrière of Guadeloupe (French West Indies). *Geosciences*, 9(11), 480.
- Tanguy, J.C., 1994. The 1902–1905 eruptions of Montagne Pelée, Martinique: anatomy and retrospection. *Journal of volcanology and geothermal research*, 60(2), pp.87-107.
- Tanguy, J.C., 2004. Rapid dome growth at Montagne Pelée during the early stages of the 1902–1905 eruption: A reconstruction from Lacroix's data. *Bulletin of Volcanology*, 66(7), pp.615-621.
- Thirlwall, M.F. and Graham, A.M., 1984. Evolution of high-Ca, high-Sr C-series basalts from Grenada, Lesser Antilles: the effects of intra-crustal contamination. *Journal of the Geological Society*, 141(3), pp.427-445.
- Thirlwall, M.F., Graham, A.M., Arculus, R.J., Harmon, R.S. and Macpherson, C.G., 1996. Resolution of the effects of crustal assimilation, sediment subduction, and fluid transport in island arc magmas: PbSrNdO isotope geochemistry of Grenada, Lesser Antilles. *Geochimica et Cosmochimica Acta, 60(23), pp.4785-4810.*
- Thirlwall, M.F., Smith, T.E., Graham, A.M., Theodorou, N., Hollings, P., Davidson, J.P. and Arculus, R.J., 1994. High field strength element anomalies in arc lavas: source or process?. Journal of Petrology, 35(3), pp.819-838.
- Tollan, P.M.E., Bindeman, I. and Blundy, J.D., 2012. Cumulate xenoliths from St. Vincent, Lesser Antilles Island Arc: a window into upper crustal differentiation of mantle-derived basalts. *Contributions to Mineralogy and Petrology*, 163(2), pp.189-208.

1

- Toothill, J., Williams, C.A., Macdonald, R., Turner, S.P., Rogers, N.W., Hawkesworth, C.J., Jerram, D.A., Ottley, C.J. and Tindle, A.G., 2007. A complex petrogenesis for an arc magmatic suite, St Kitts, Lesser Antilles. *Journal of Petrology*, 48(1), pp.3-42.
- Touboul, M., Bourdon, B., Villemant, B., Boudon, G., Joron, J.-L. (2007). 238U–230Th–226Ra disequilibria in andesitic lavas of the last magmatic eruption of Guadeloupe Soufrièrre, French Antilles: processes and timescales of differentiation. Chemical Geology 246, 181–206.
- Troll, V.R., Deegan, F.M., Jolis, E.M., Harris, C., Chadwick, J.P., Gertisser, R., Schwarzkopf, L.M., Borisova, A.Y., Bindeman, I.N., Sumarti, S. and Preece, K., 2013. Magmatic differentiation processes at Merapi Volcano: inclusion petrology and oxygen isotopes. *Journal of Volcanology* and Geothermal Research, 261, pp.38-49.
- University of the West Indies, Seismic Research Centre, Scientific Updates, 2020-21.
- van Keken, P. E., Hacker, B. R., Syracuse, E. M. & Abers, G. A. Subduction factory: 4. Depth-dependent flux of H2O from subducting slabs worldwide. J. Geophys. Res. 116, B01401 (2011).
- van Rijsingen, E. M., Calais, E., Jolivet, R., J.-B. de Chabalier, Jara, J., Symlithe, S., Robertson, R., Ryan, G.A. (2020) Inferring interseismic coupling along the Lesser Antilles arc: A Bayesian approach." Journal of Geophysical Research: Solid Earth 126.2: e2020JB020677
- Van Soest, M.C., 2000. Sediment Subduction and Crustal Contamination in the Lesser Antilles Island Arc: The geochemical and isotopic Imprints on Recent Lavas and Geothermal Fluids.
- Venugopal, S., Schiavi, F., Moune, S., Bolfan-Casanova, N., Druitt, T. and Williams-Jones, G., 2020.

 Melt inclusion vapour bubbles: the hidden reservoir for major and volatile elements. Scientific Reports, 10(1), pp.1-14. Venugopal, S., Moune, S., Williams-Jones, G., Druitt, T., Vigouroux, N., Wilson, A. and Russell, J.K., 2020. Two distinct mantle sources beneath the Garibaldi Volcanic Belt: Insight from olivine hosted melt inclusions. Chemical Geology, 532, p.119346.
- Vidal, C.M., Komorowski, J.C., Métrich, N., Pratomo, I., Kartadinata, N., Prambada, O., Michel, A., Carazzo, G., Lavigne, F., Rodysill, J. and Fontijn, K., 2015. Dynamics of the major plinian eruption of Samalas in 1257 AD (Lombok, Indonesia). *Bulletin of Volcanology*, 77(9), pp.1-24.
- Vidal, P., Le Guen de Kerneizon, M., Maury, R.C., Dupre, B. and White, W.M., 1991. Large role of sediments in the genesis of some Lesser Antilles andesites and dacites (Soufriere, St. Lucia); isotopic constraints. *Bulletin de la Société géologique de France*, 162(6), pp.993-1002.
- Villemant, B. and Boudon, G., 1998. Transition from dome-forming to plinian eruptive styles controlled by H2O and Cl degassing. *Nature*, 392(6671), pp.65-69.
- Villemant, B., Hammouya, G., Michel, A., Semet, M.P., Komorowski, J.C., Boudon, G. and Cheminée, J.L., 2005. The memory of volcanic waters: shallow magma degassing revealed by halogen monitoring in thermal springs of La Soufrière volcano (Guadeloupe, Lesser Antilles). Earth and Planetary Science Letters, 237(3-4), pp.710-728.
- Villemant, B., Komorowski, J.C., Dessert, C., Michel, A., Crispi, O., Hammouya, G., Beauducel, F. and De Chabalier, J.B., 2014. Evidence for a new shallow magma intrusion at La Soufrière of Guadeloupe (Lesser Antilles): insights from long-term geochemical monitoring of halogen-rich hydrothermal fluids. *Journal of Volcanology and Geothermal Research*, 285, pp.247-277.
- Voight, B., Komorowski, J.C., Norton, G.E., Belousov, A.B., Belousova, M., Boudon, G., Francis, P.W., Franz, W., Heinrich, P., Sparks, R.S.J. and Young, S.R., 2002. The 26 December (Boxing Day) 1997 sector collapse and debris avalanche at Soufriere Hills volcano, Montserrat. *Geological Society, London, Memoirs*, 21(1), pp.363-407.

Formatted: Font: (Default) +Body (Calibri), 11 pt

1

- Voight, B., Hoblitt, R.P., Clarke, A.B., Lockhart, A.B., Miller, A., Lynch, L. and McMahon, J., 1998. Remarkable cyclic ground deformation monitored in real-time on Montserrat, and its use in eruption forecasting. *Geophysical Research Letters*, 25(18), pp.3405-3408Voight et al., 2010b
- Wadge, G., 1984. Comparison of volcanic production rates and subduction rates in the Lesser Antilles and Central America. *Geology*, 12(9), pp.555-558.
- Wadge, G. and Shepherd, J.B., 1984. Segmentation of the Lesser Antilles subduction zone. *Earth and Planetary Science Letters*, 71(2), pp.297-304.
- Wadge, G., 1986. The dykes and structural setting of the volcanic front in the Lesser Antilles island arc. *Bulletin of Volcanology*, 48(6), pp.349-372.
- Wadge, G., Voight, B., Sparks, R. S. J., Cole, P.D., Loughlin, S.C., Robertson, R. E. A. 2014 Chapter 1: An overview of the eruption of Soufrière Hills Volcano, Montserrat from 2000 to 2010. In: Wadge, G., Robertson, R. E. A. & Voight, B. (eds) 2014. The Eruption of Soufrière Hills Volcano, Montserrat from 2000 to 2010. Geological Society, London, Memoirs, 39, 1–39. http://dx.doi.org/10.1144/M39.1
- Wallace, P.J., Kamenetsky, V.S. and Cervantes, P., 2015. Melt inclusion CO2 contents, pressures of olivine crystallization, and the problem of shrinkage bubbles. *American Mineralogist*, 100(4), pp.787-794.
- Walowski, K.J., Wallace, P.J., Clynne, M.A., Rasmussen, D.J. and Weis, D., 2016. Slab melting and magma formation beneath the southern Cascade arc. *Earth and Planetary Science Letters*, 446, pp.100-112.
- Ward, K.M., Porter, R.C., Zandt, G., Beck, S.L., Wagner, L.S., Minaya, E. and Tavera, H., 2013. Ambient noise tomography across the Central Andes. *Geophysical Journal International*, 194(3), pp.1559-1573.
- Westercamp, D. and Traineau, H., 1983. The past 5,000 years of volcanic activity at Mt. Pelée Martinique (FWI): Implications for assessment of volcanic hazards. *Journal of Volcanology and Geothermal Research*, 17(1-4), pp.159-185.
- Westercamp, D., Tazieff, H., 1980. Martinique, Guadeloupe, Saint-Martin, La Désirade. Masson, Paris. 135 pp.
- White, W., Copeland, P., Gravatt, D.R. and Devine, J.D., 2017. Geochemistry and geochronology of Grenada and Union islands, Lesser Antilles: The case for mixing between two magma series generated from distinct sources. *Geosphere*, 13(5), pp.1359-1391.
- White, R., & McCausland, W. (2016). Volcano-tectonic earthquakes: A new tool for estimating intrusive volumes and forecasting eruptions. *Journal of Volcanology and Geothermal Research*, 309, 139-155.
- Wilson, A.M. and Russell, J.K., 2020. Glacial pumping of a magma-charged lithosphere: A model for glaciovolcanic causality in magmatic arcs. *Earth and Planetary Science Letters*, 548, p.116500.
- Woods, A.W., Koyaguchi, T., 1994. Transitions between explosive and effusive eruptions of silicic magmas. Nature 370, 641–644. https://doi.org/10.1038/370641a0.
- Woodland, S.J., Pearson, D.G. and Thirlwall, M.F., 2002. A platinum group element and Re–Os isotope investigation of siderophile element recycling in subduction zones: comparison of Grenada, Lesser Antilles Arc, and the Izu–Bonin Arc. Journal of Petrology, 43(1), pp.171-198.
- Wright, J.V., Roobol, M.J., Smith, A.L., Sparks, R.S.J., Brazier, S.A., Rose, W.I. and Sigurdsson, H., 1984. Late quaternary explosive silicic volcanism on St Lucia, West Indies. Geological Magazine, 121(1), pp.1-15.

Formatted: Font: +Body (Calibri), 11 pt

Formatted: Font: 11 pt

- Young, S., Voight, B., Barclay, J., Herd, R.A., Komorowski, J-C., Miller, A.D., Sparks, R.S.J., Stewart, R.C. (2002) Hazard implications of small-scale edifice instability and sector collapse: a case history from Soufriere Hills volcano, Montserrat. In: T.H. Druitt, B.P. Kokelaar (Eds), The eruption of Soufrière Hills Volcano, Montserrat, from 1995 to 1999, Geological Society, London, Memoirs, 21, 349-361
- Zimanowski, B., Büttner, R., Dellino, P., White, J.D. and Wohletz, K.H., 2015. Magma–water interaction and phreatomagmatic fragmentation. In *The encyclopedia of volcanoes* (pp. 473-484). Academic Press.
- Ziberna, L., Green, E.C. and Blundy, J.D., 2017. Multiple-reaction geobarometry for olivine-bearing igneous rocks. *American Mineralogist: Journal of Earth and Planetary Materials*, 102(12), pp.2349-2366.
- Zlotnicki, J., Boudon, G. and Le Mouël, J.L., 1992. The volcanic activity of La Soufrière of Guadeloupe (Lesser Antilles): structural and tectonic implications. *Journal of volcanology and geothermal research*, 49(1-2), pp.91-104.

Supplementary Material 1

Click here to access/download **Supplementary Material**metcalfe-supplementary-datasheet-1.xlsx

Supplementary Material 2

Click here to access/download **Supplementary Material**metcalfe-supplementary-datasheet-2.pdf

Supplementary Material 3

Click here to access/download **Supplementary Material**metcalfe-supplementary-datasheet-3.xlsx